

The Past Lane

January 1, 2006

Mr Loyd W Luginbuel PO Box 193 Prairie Grove AK 72753

Dear Loyd:

Enclosed is the latest round of research on your Luginbuhl family. These are all deeds with the exception of one Power of Attorney.

Reviewing the listing of deeds that I had sent previously and with what I am sending now, I can see the need to look at least two more deeds that may be quitclaims to Frederick. These occurred in 1911 and involve two of the lots that are in the current quitclaim deeds – Emil Cleophas etal and Leonard Goodman etal to Frederick Luginbyhl.

After that Frederick seems to have sold the property in 1919. That would most likely be the last deed I would need to get. Please let me know if any other names on the previous list jump out at you that you would like me to obtain.

I have pretty much tapped out the records for your early family in Holmes County. If there is another direction you would like me to take, please let me know.

I'm also enclosing the information on Christian Strahm that I referred to in my email of December 31<sup>st</sup>. Nimishillen Township is in the north central part of Stark County. There is just a small portion of Holmes County that butts up against Stark.

It has been a pleasure doing research for you. If you have any questions regarding the enclosed information, please feel free to contact me, either in writing, by phone – 330-695-2122 or email – pastlane@bright.net.

If I can be of further assistance in your research, please let me know.

Sincerely,

Cheryl A. Abernathy



The Past Lane

10353 Sterling Rd & Fredericksburg, OH 44627

- DATE: 31 December 2005
- REPORT TO: Loyd Luginbuel
- SUBJECT: Luginbuhl Family

BACKGROUND: Further research on the Peter and Maria Stram Luginbuhl family

# **OBJECTIVES:**

1. Retrieve deed / land records mentioned in last report, but not sent or transcribed.

**REPOSITORIES:** Holmes County Library, Millersburg, OH

# LIMITATIONS: None at this time

ANALYSIS: The deeds that were copied this time were mostly quitclaim deeds from the children of Peter Luginbuhl "selling" their property to their brother Frederick Luginbuhl. These heirs at law were scattered over the country, including Michigan, Texas and Nebraska as well as several different counties in Ohio. These are quitclaim deeds are recorded in Volume 42 pages 44 through 50.

> In Volume 63, pages 142 through 145 there are more quitclaim deeds from what appears to be a second generation, perhaps some of the grandchildren of Peter Luginbuhl who had inherited a share of the property from their parent who was deceased at the time of Peter's death.

Also included is a Power of Attorney from John Luginbuhl, Richardson County, Territory of Nebraska, to Peter Luginbuhl. This POA gives Peter Luginbuhl the authority to deal with the estate of Christian Welte late of Said Holmes County deceased. This is most likely the father-in-law of John Luginbuhl as his wife's, Anna Elizabeth, maiden name was Welte.

In two deeds from December 1860 between Christian Strahm and Peter Luginbuhl, it appears that the two traded parcels of land that were next to each other. The lot that Christian Strahm sold to Peter Luginbuhl is part of the quitelaim deeds that are described above.

# RECORDS SEARCHED

Holmes County, Ohio Deed Books, Volumes 23, 42 and 63

The Past Lane 31 December 2005 Page 2 of 3

### **RESEARCH NOTES**

J. Lutinbuhl to P. Luginbuhl, Power of Attorney Holmes County, Ohio Deed Book Volume 23:195 Drawn 5 July 1858; recorded 17 November 1858 (See attached copy)

Luginbuhl to Strahm, Warranty Deed Holmes County Ohio Deed Book Volume 24:364 Drawn 18 December 1860; Recorded 28 December 1860 (See attached copy)

Strahm to Luginbuhl, Warranty Deed Holmes County, Ohio Deed Book Volume 24:366 Drawn 12 Dec 1860; Recorded 28 December 1860 (See attached copy)

P Luginbuhl to F Luginbuhl, Quitclaim Deed Holmes County, Ohio Deed Book Volume 42:44 Drawn 8 May 1878; Recorded 5 June 1878 (See attached copy)

Strahm to Luginbuhl, Quitclaim Deed Holmes County, Ohio Deed Book Volume 42:45 Drawn 6 April 1878, Recorded June 1878 (See attached copy)

M. Luginbuhl to F. Luginbuhl, Quitclaim Deed Holmes County, Ohio Deed Book Volume 42:46 Drawn 8 April 1878, Recorded 5 June 1878 (See attached copy)

German to Luginbuhl, Quitclaim Deed Holmes County, Ohio Deed Book Volume 42:47 Drawn 19 April 1878, Recorded 5 June 1878 (See attached copy)

Amstutz to Luginbuhl, Quitclaim Deed Holmes County, Ohio Deed Book Volume 42:48 Drawn 28 April 1878, Recorded 6 June 1878 The Past Lane 31 December 2005 Page 3 of 3

(See attached copy) J Luginbuyl to F Luginbuhl, Quitclaim Deed Holmes County, Ohio Deed Book Volume 42:48 Drawn 20 April 1878, Recorded 6 June 1878 (See attached copy)

C Luginbuyl to F Luginbuhl, Quitclaim Deed Holmes County. Ohio Deed Book Volume 42:50 Drawn 16 April 1878, Recorded 6 June 1878 (See attached copy)

Aultman & Hoffman to Luginbuhl, Quitclaim Deed Holmes County, Ohio Deed Book Volume 63:142 Drawn 11 April 1900, Recorded 13 June 1900 (See attached copy)

Hart to Luginbuhl, Quitclaim Deed Holmes County, Ohio Deed Book Volume 63:143 Drawn 19 March 1900, Recorded 13 June 1900 (See attached copy)

Moor to Luginbuhl, Quitclaim Deed Holmes County, Ohio Deed Book Volume 63:144 Drawn 20 April 1900, Recorded 13 June 1900 (See attached copy)

Stuble to Luginbuhl, Quitclaim Deed Holmes County, Ohio Deed Book Volume 63:145 Drawn 2 April 1900, Recorded 14 June 1900 (See attached copy)


APPLICATION	FOR LETTERS T	ESTAMENT	ARY.
THE STATE OF OHI	· • •	ip of spark courty, (	913.
<b>ВТА</b> ЙК COUNTY, 88.			
Ecurard for	ration	, being duly sworn s	ays that
Christing Store	tim lale		a start
Nemischillen.	in said County, died t	<b>N</b> .	<u> </u>
lay of the	A. D. 1882, leaving 1964		· · · · · · · · · · · · · · · · ·
his widow, whose Post Office $a$ and the following persons $h \ge a$			· · · · ·
and the journame persons a sec			
NAME.	DEGREE OF KINSHIP.	P. O. ADDRES	5.
ohn from C	har and drawall	Woshinal	3 Per
maletda Howton	La Contraction of the second o		£.1
Carpton 1	han		
of all all all a			
man Areghand	» » » » » » » »	Grand	Ob
llean Sgaker	4	Law pulla	) Otres
and the second		······································	
That as in a f			
	redent under filfeen years of use	at the time of his	above decease
named are children of said de The undersigned asks for the		107-	decease erty will
named are children of said de The undersigned asks for the of said decedent, and on heis.	appointment of an Sfree	ount of personal prop	decease erty will G.C.
named are children of said de The undersigned asks for the of said decedent, and on heiz. be about	appointmon <del>t of an System</del> oath aforesaid says, the am	ount of personal prop - \$ 20.05 - \$ <u>20.05</u> - \$ <u>20.055</u> - \$ <u>20.055</u> - \$ <u>20.055</u> - \$ <u>20.055</u> - \$ <u>20.0555</u> - \$ <u>20.05555</u> - \$ <u>20.055555555555555555555555555555555555</u>	decease erty will G&  G&
named are children of said de The undersigned asks for the of said decedent, and on heis. be about	appointment of an System	ount of personal prop - \$ 20.05 - \$ <u>20.05</u> - \$ <u>20.055</u> - \$ <u>20.055</u> - \$ <u>20.055</u> - \$ <u>20.055</u> - \$ <u>20.0555</u> - \$ <u>20.05555</u> - \$ <u>20.055555555555555555555555555555555555</u>	decease erty will G&  G&
named are children of said de The undersigned asks for the of said decedent, and on heiz. be about	e appointments of an System oath aforesaid says, the am	ount of personal prop - \$ 20.05 - \$ <u>20.05</u> - \$ <u>20.055</u> - \$ <u>20.055</u> - \$ <u>20.0555</u> - \$ <u>20.05555</u> - \$ <u>20.055555555555555555555555555555555555</u>	decease erty will G&  G&
named are children of said de The undersigned asks for the of said decedent, and on how. be about	appointmon <del>t of an System</del> oath aforesaid says, the am Edd ned in my presence, this 2 Lack 6	unit of personal prop - \$ 20.000 - \$ 20.0000 - \$ 20.00000 - \$ 20.00000 - \$ 20.00000 - \$ 20.00000 - \$ 20.00000 - \$ 20.00000 - \$ 20.000000 - \$ 20.000000 - \$ 20.000000 - \$ 20.0000000000000000000000000000000000	decease erty will G&  G&
named are children of said de The undersigned asks for the of said decedent, and on how. be about	appointmon <del>t of an System</del> oath aforesaid says, the am <i>Edg</i> ned in my presence, this <u>\$</u> 2	uni of personal prop + & 20.000 + & 20.0000 + & 20.000 + & 20.0000 + & & 20.00000 + & & & & & & & & & & & & & & & & &	decease erty will G&  G&
named are children of said de The undersigned asks for the of said decedent, and on how. De about	appointmont of an Space	uni of personal prop 4 20, 17 st. 4 20, 17	decease erty will a a a a a a a a a a a a a a a a a a a
named are children of said de The undersigned asks for the of said decedent, and on heiz. De about And of real estate about Total Novem to before me, and sign A. D. 1885 The undersigned offers a bou decensed in the sum of \$440 and	appointmont of an Specific and Specific and Specific and Specific as Specific with as survives the specific spe	innt of personal prop wint of personal prop - \$ 26.75. - \$ 26.7	decease
named are children of said de The undersigned asks for the of said decedent, and on how. be about	appointment of an Species outh aforesaid says, the am Edu ned in my presence, this 2 Laces ( lounty, Obio: and as Species ( of Constructions the as surveites the sers of the estate and offects of so and factor of so	innt of personal prop and of personal prop - \$26.75. - \$26.75.	decease
named are children of said de The undersigned asks for the of said decedent, and on how, be about	appointment of an Species outh aforesaid says, the am Edu ned in my presence, this 2 Laces ( lounty, Obio: and as Species ( of Constructions the as surveites the sers of the estate and offects of so and factor of so	innt of personal prop unit of personal prop - \$ 20,000 \$ 20,0000 \$ 20,000 \$ 20,0000 \$ 20,0000 \$ 20,0000 \$ 20,0000 \$ 20,0000 \$ 20,0000 \$ 20,0000	decease

4

.

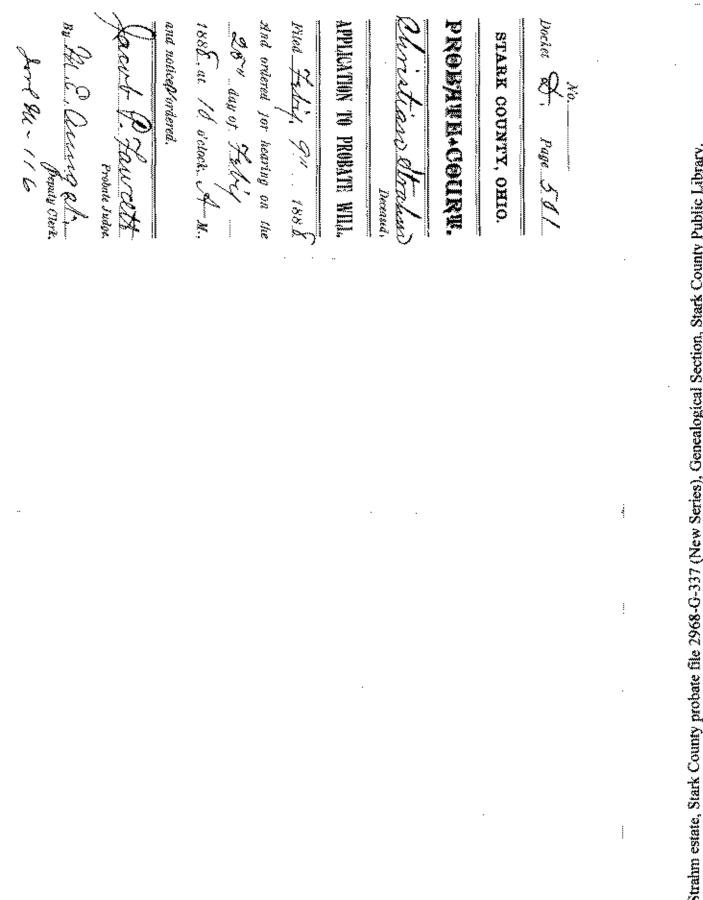
Christian Strahm estate, Stark County probate file 2968-G-337 (New Series), Genealogical Section, Stark County Public Library, Canton, Ohio

• •



Christian Strahm estate, Stark County probate file 2968-G-337 (New Series), Genealogical Section, Stark County Public Library, Canton, Ohio

APPLICATION TO PROBATE WILL. IN THE PROBATE COURT, STARK COUNTY, OHID. Christian Strahmy Deceased. Christian Strahm estate, Stark County probate file 2968-G-337 (New Series), Genealogical Section, Stark County Public Library APPLICATION TO PROBATE WILL. To the Banarable the Indge of said Court : And now comes\_ Edward Strahmer and Produces for admission to Prodate in said Court the Last Will und Testament of Discrition Strahm late a resident of the Township of .....late a resident of the Township of Aminishillen in said County, who died on the .... 5" day of Febri 2. D. 1881 Said will was not deposited during the lifetime of the Testator in the office of the Judge of the probate Court of said County, for safe keeping, as allowed by law. Said Testator died leaving and Michael and the following persons, all of h 12 next of kin resident in the State of Ohio. NAME DEGREE OF KINSHIP P. O. ADDRESS. in acd and daught Hash. Zes & trahus dwarg Edward Strahm The State of Ohio, Stark County, ss. The above named \_\_ Edward Strahm ...being first duly sworn. says the statements of the foregoing application are true as hereity believes. Canton, Ohio Sworn to before me and subscribed in my presence this. âay 01 A. D. 4 fand Probate Judge, E. annax Deputy.



Christian Strahm estate, Stark County probate file 2968-G-337 (New Series), Genealogical Section, Stark County Public Library, Canton, Ohio NOTICE TO HEIRS.

The State of Ohio,) IN PROBATE COURT. Alark County, ss.) In the matter of the last Will and Pestament of aliristian Stralino decased To Edward Strahmo and anna adreas you are hereby notified that on the ?" duy of Feb ; A. Q 188 an instrument of writing, purporting to be the last Will and Testament of Christian Stratum late of Simishillen Township, in said County, deceased, was produced in open Court, and an application to admit the same to probate was on the same day made in said Court. Said application will be for hearing before this Court, on the 23" day of Febry acut P. Fawcett Probate Judge. Pated at Dautes Ohio, this ?" day of February A. Q 1888

Invisian Strahm estate, Stark County probate file 2968-G-337 (New Series), Genealogical Section, Stark County Public Library Canton, Ohic

	RETURN.
/Tr1-	ne State of Ohio, <sup>j</sup>
11.	County, ss.
being	duly sworn, says that on the
he sei	rved the within notice by delivering a true copy thereof to the within named
	day of
	Subscribed in my presence and sworn to before me, this
	··· • · · · · · · · · · · · · · · · · ·
	WV the undersigned person I within named, hereby acknowledge service of the
 withi	NV the undersigned person within named, hereby acknowledge service of the notice, this $25''$ day of $750'$ . A. D. 188.
 withi	NV the undersigned person Swithin named, hereby acknowledge service of the n notice, this 25" day of Front A. D. 1888 Ednard Stratem
withi	NV the undersigned percon within named, hereby acknowledge service of the n notice, this 26" day of FUY. A. D. 1888 Edmand Strahm Soma and rep
 withi	n notice, this 26" day of Frby A. D. 1888 Ednard Stration
withi	n notice, this 25" day of Frly A. D. 1888 Ednard Stration
	n notice, this 25" day of Frby A. D. 1888 Ednard Stration Soma a Ondreo
	n notice, this 26" day of Frly A. D. 1888 Ednard Atrahm Soma andreo
	Ednard Stration Ama Andreo
ner men en men her men her men her men her	n notice, this 26" day of Frly A. D. 1888 Ednard Atrahm Soma andreo
In the Matter of the Last Will and Testament of	n notice, this 26" day of Frby A. D. 1888 Ednard Atrahm Soma Sondres
ň	notice, this 25" day of Frby A. D. 1888 Ednard Stration Soma andreo

---

\_

The ÷ Q concal at 2 ો 0  $\mathcal{L}$ Ø R 1 6 0 Ý 8 this ž P 0 o N ï 2/ ê ŗ. Ô сξ. Y R Ϊŧ. ø

:

Christian Strahm estate, Stark County probate file 2968-G-337 (New Series), Genealogical Section, Stark County Public Library, Canton, Ohio

Ø 18831 8 0 0 n esteration de la constant de la c

5

Christian Strahm estate, Stark County probate file 2968-G-337 (New Series), Genealogical Section, Stark County Public Library, Canton, Ohio

÷

THE STATE OF OHIO, STARK COUNTY, SS. IN PROBATE COURT.
Personally appear to in open court Benjamin 7. Faust Cich Allian J. Purs ine subscribing witnesses to the last Will and Testament of Christian Strachurg
Township, in said Stark County, deceased, who being duly furning according to law, to speak the truth, the whole
truth, and nothing but the truth, in relation to the execution of said Will, depuse and suy: That the paper before them, bearing date the first day of
say: That the paper before them, bearing ante the give i day of Cloby, A. D., 1853, purporting to be the last Will and Testament of Clinitian Stralmo deceased, is the true and genuine Will of said Chirzstian Stralun deceased:
that they were present at the execution of said Will, and, at the request of the
Testat 197, respectively subscribed their names to the same as witnesses, in hte- presence; that they saw the said Testat 197, sign and seal said Will, and heard h
acknowledge the same to be h1/2 last Will and Testament; and that the said Testat <u>ex</u> at the time of making, signing and sealing said Will was of lawful age, of sound and
disposing mind and memory, and under no restraint whatever.

Benjamin & Haut-William J. Pie

Christian Strahm estate, Stark County probate file 2968-G-337 (New Series), Genealogical Section, Stark County Public Library, Canton, Ohio

١.

1. March 1.

. .

•

.:

Sworn to and subscribed by said witnesses, in open Court this \_\_\_\_\_\_do \_\_\_\_\_duy of

A. D., 188. A w Probate Judg - 9A ORN

APPI ICATION	energy, Printers, Buck Blackers and Statistics, & Conta, & FOR LETTERS I	ESTAMENTARY.
	1	
THE STATE OF OHI		RT OF STARK COURTY, OXIO.
STARK COUNTY, 58.	IG ING CRAMMING MAG	
8 mar il	- the second	. being duly sworn says that
Philippine Son		a resident of the Township of
Ninischillew:	in said County, died t	estate on or about the 6
day of	_A. D. 1888, leaving	averator .
his widow, whose Post Office a		
and the following persons had		
NAME.	DEGREE OF KINSHIP.	P. O. ADDRESS.
John Southing G	Land daughter	Hastington Par
John -n	le	······································
Christian p		
Pelso Longlin		- Anna Bern
allennin Strong		Jagan Carta Ruch
email Strates		Handralas are
	······································	
6 Cm	cedent under fitteen years of acce	above at the time of h=2decease
	appointment of an Spece	
of said decedent, and on heir.	appointment of an Specific am	
of said decedent, and on heir. be about		- · \$30.00.00
of said decedent, and on heir.		<u>\$ 2000000</u> <u>\$ 200000</u> <b>\$ 5</b> 000000
of said decedent, and on heir. be about		- \$ 30 an and
of said decedent, and on heir. be about		- \$ 30 an and
of said decedent, and on heir. be about And of real estate about Total Sworn to before me, and sign A. D. 1882		- \$ 30 an and
of said decedent, and on heir. be about And of real estate about Total Sworn to before me, and sign A. D. 18827. To the Produte Court of Stark	cath aforesaid snys, the am	- \$ 30 and and \$ 2000 00 \$ 5 and attack any of Alponner Part Spanner
of said decedent, and on heir. be about	oath aforesaid snys, the am	- \$ 30 and and \$ 2000 00 \$ 5 and attack any of Alponner Part Spanner
of said decedent, and on heir. be about And of real estate about Total Sworn to before me, and sign A. D. 1882 To the Probate Court of Stark The undersigned offers a bon	cath aforesaid snys, the am	- \$ 30 and and \$ 2000 00 \$ 5 and attack any of Alponner Part Spanner
of said decedent, and on heir. be about And of real estate about Total Sworn to before me, and sign A. D. 1882 To the Probate Court of Stark The undersigned offers a bon deceased in the sum of \$ Like	cath aforesaid snys, the am	- \$ 30 and to a
of said decedent, and on heir. be about And of real estate about Total Sworn to before me, and sign A. D. 1882 To the Probate Court of Stark The undersigned offers a bon deceased in the sum of \$Lills and for the appointment of apprais	oath aforesaid suys, the am	s 3 a and makes application rig decedent, and suggests the
of said decedent, and on heir. be about	oath aforesaid sriys, the am	s 3 a and makes application rig decedent, and suggests the
of said decedent, and on here. be about And of real estate about Total Sworn to before me, and sign A. D. 1882 To the Probate Court of Stark The undersigned offers a bon deceased in the sum of \$ Leck and for the appointment of apprais names of lacourse team	oath aforesaid snys, the am	s 3 a and and and suggests the
of said decedent, and on heir. be about	oath aforesaid snys, the am	s 3 a and and and suggests the

Christian Strahm estate, Stark County probate file 2968-G-337 (New Series), Genealogical Section, Stark County Public Library, Canton, Ohio

J. Lutinbuhl to P. Luginbuhl, Power of Attorney Holmes County, Ohio Deed Book Volume 23:195 Drawn 5 July 1858: recorded 17 November 1858

Know all men by these presents that we John Legenbeck And Anna Elizabeth Leganbeck (formerly Welte) wife of the Said John Luginbedck of the County of Richardson And Territory of Nebraska do hereby constitute and affirm Peter Leganbeck of the county of Holmes and State of Ohio an Attorney for us and in our name place and State to collect, receive, Sell convey let and take charge of all our interest and estate legal and equitable in the Estate of Christian Welte late of Said Holmes County deceased giving and granting unto my said Attorney full power and Authority to do and perform all and any act and thing whatsoever necessary to be done in and about the premises, as full to all intents and purposes as we might or could do if personally present with full power of substitution and revocation hereby ratifying and confirming all that our Said Attorney or his substitute shall lawfully do or cause to be done by virtue there of.

In testimony whereof we the Said John Legenbeck and Elizabeth Legenbeck have herein to set our hands and Seals this 5 day of July A D 1858.

Signed Sealed and Acknowledged In our presence

Wm Willis

Jofsuse Luginbuhl [signed in German] {seal} and Elizabeth Luginbuhl [signed in German] {seal} Elizabeth Rullri[?] [signed in German] {seal}

State of Missouri Buchanan County

On the 5" day of July AD 1858 before me William Ridenbaugh Clerk of the Buchanan circuit in and for Said County and State came John Legenbeak and Anna Elizabeth Legenbeck his wife who are known to me to be the persons whose names are subscribed to the above and forgoing Power of Attorney as parties thereto and acknowledge the Same to be their act and deed for the uses & purposes therein mentioned. And She the Said Anna Elizabeth Legenbek being by me made acquainted with the contents of Said Power of Attorney Acknowledged the Same to be her free act and deed without any undue influence of her husband.

(seal) Witness my hand and Seal of office this date last aforesaid.


William Ridenbaugh Clerk By R. S Monroe deputy

Presented for record Nov 15th AD 1858 and recorded on the 17<sup>th</sup> day of Same month V. B. Raiff, Recorder Holmes Co Ohio

Holmes County Deeds, Volume 23:195, Recorder's Office, Millersburg, Ohio

....





Holmes County Deeds, Volume 23:195, Recorder's Office, Millersburg, Ohio

Luginbuhl to Strahm, Warranty Deed Holmes County Ohio Deed Book Volume 24:364 Drawn 18 December 1860; Recorded 28 December 1860

Know all Men by these presents that we Peter Luginbuhl and Mary Luginbuhl his wife of the county of Holmes and State of Ohio in consideration of the Sum of Fifty five dollars in hand paid by Christian Strahm of the County of Holmes and State of Ohio have bargained and Sold and do hereby grant bargain Sell and convey unto the Said Christian Strahm his heirs and assigns forever the following premises Situated in the County of Holmes and the State of Ohio and bounded and described as follows. It being a part of Lot No thirty three in the third quarter in township ten and range four commencing eighty one perches and six links east of the South west corner of Said lot No 33 on the line. Thence north twenty nine degrees west eighteen perches to the beginning place thence North twenty nine degrees west twenty four perches and sixteen links thence north fifty four and one half degrees east forty seven perches along the road. Thence South Seventy Seven degrees west thirty eight perches and twenty links. Thence South thirty perches and six links thence South forty nine degrees east fifteen perches the whole forming two triangles and an[d] estimated to contain Two acres and Seventy eight hundredth of an acre be the Same more of less. To have and hold Said premises with the appurtenances with the Said Christian Strahm his heirs and assigns forever. And the Said Peter Luginbuhl and Mary Luginbuhl for themselves and heirs doth hereby convenant with the Said Christian Strahm his heirs and assigns that they are lawfully serzes[?] of this premises that the premises are free and clear from all incumbrances whatsoever and that they will forever warrant and defend the Same with the appurtenances unto the Said Christian Strahm his heirs and assigns against the lawful claim of all persons whomsoever. In testimony whereof we have herewith Set our hands and Seals this 18h day of December AD 1860.

Executed in the presence of Frederick Luginbuhl W F Joss

Peter Luginbuhl {seal} Mary Luginbuhl {seal}

# The State of Ohio Holmes County SS

Before me W F Joss a Notary Public in and for Said county personally appeared the above named Peter Luginbuhl and Mary Luginbuhl his wife and acknowledge the signing and scaling of the above conveyance to be their voluntary act and deed and the Said Mary Luginbuhl being at the Same time apprised of by me separate and apart from her Said husband and the contents of Said instrument made known to her by me She then declared that she did voluntarily Sign Seal and Acknowledged the same and that she is still satisfied therein this 18<sup>d</sup> day of December AD 1860.

W F Joss Notary Public (Seal)

Presented for record Dec 21" 1860 and recorded Dec 28" 1860 A J Bill Recorder



Holmes County Deeds, Volume 24:364, Recorder's Office, Millersburg, Ohio

 $\lambda = \frac{1}{2} \sum_{i=1}^{n} \frac{1}{2} \sum_{i=1}^{n}$ 

 $(X_1,X_2,\dots,X_N,X_N)=\infty$ 

March Alexandre

Holmes County Deeds, Volume 24:364, Recorder's Office, Millersburg, Ohio

# Holmes County Deeds, Volume 24:364, Recorder's Office, Millersburg, Ohio

4

가는 아이가 아이가 아이가 아이가 가지?

Strahm to Luginbuhl, Warranty Deed Holmes County, Ohio Deed Book Volume 24:366 Drawn 12 Dec 1860; Recorded 28 December 1860

Know all men by these presents that we Christian Strahm and Mathilda Strahm his wife of the county of Holmes and State of Ohio in consideration of the Sum of fifty dollars in hand paid by Peter Luginbuhl of the county of Holmes and State of Ohio have bargained and Sold and do hereby grant bargain Sell and convey unto the said Peter Luginbuhl his heirs and assigns forever the following premises situate in the county of Holmes in the State of Ohio and County and described as follows Being a part of Lot No thirty four in the third quarter in township No ten & range four: Commencing four perches north of the South east corner of Said lot No 34.on the line thence north twenty seven perches. Thence South seventy three degrees west twelve perches; thence South twenty Seven perches to the South line thence north Seventy three degrees east twelve perches to the place of beginning containing two acres more or less. To have and to hold Said premises with the appurtenances unto the Said Peter Luginbuhl his heirs and assigns forever.

And the Said Christian Strahm and Mathilda Strahm for themselves and Heirs doth hereby convenant with the said Peter Luginbuhl his heirs and assigns that they are lawfully serzed of the premises that the premises are free and clear from all incumbrances whatsoever and that they will forever warrant and defend the same with the appurtences with the said Peter Luginbuhl his heirs and assigns against the lawful claims of all persons whomsoever. In testimony whereof we have hereunto set out hands and Seals this 12' day of December AD 1860.

Executed in the presence of Frederick Luginbuhl} W F Joss

Christian Strahm {seal} Matilda Strahm {seal}

## The State of Ohio Holmes Co SS


Before me W F Joss a Notary Public in and for Said County personally appeared the above named Christian Strahm and Matilda Strahm his wife and acknowledge the Signing and sealing of the above conveyance to be their voluntary act and deed and the Said Mathilda Strahm being at the same time examined by me separate and apart from her Said husband and the contents of Said instrument made known to her by me. Se then declared that She did voluntarily Sign Seal and acknowledge the same and that She is Sill Satisfied therewith this 12" day of December AD 1860.

> W F Joss Notary Public (Seal)

Presented for Record Dec 21" 1860 and recorded Dec 28" 1860 A J Bill recorder

ŝ

To A A A A A A A A



P Luginbuhl to F Luginbuhl, Quitclaim Deed Holmes County, Ohio Deed Book Volume 42:44 Drawn 8 May 1878; Recorded 5 June 1878

Know all Men by these Presents, That Peter Luginbuhl Jr and Elizabeth Luginbuhl his wife of the County of Washington and State of Arkansas legal heirs & representatives of Peter Luginbuhl late of Holmes Co. O deceased in consideration of the sum of four hundred fifty nine 25/100 Dollars, in hand paid by Fredrick Lugunbuhl of the County of Holmes and State of Ohio do hereby REMISE, RELEASE, AND FOREVER QUIT-CLAIM unto the said Fredrick Luginbuhl his heirs and assigns, forever, al our TITLE, INTEREST, AND ESTATE, legal and equitable, in the following premises, with the appurtenances, situate in the County of Holmes and State of Ohio, and bounded and described as follows:

Being the east part of Military lot No 33. 3<sup>d</sup> quarter township 10 & range 4° Commencing at the South east corner of Said lot thence west 93 perches & 12 links to a post on the South line of Said lot thence North 67 perches to a post, thence north 54° east one hundred perches to a post on the North line of same lot thence east 112 perches to the North east corner of Same lot, thence South one hundred perches to the place of beginning contain forty one 97/100 acres be the Same More or less. Also the west part of lot no 32 Commencing at the Southwest corner thence North 100 perches to the Northwest corner of said lot thence 60 perches & 20 links to a post on the north line of lot 960 32 thence South 56 perches & 12 links to a post thence North 70 1/2° East 33 perches & 12 links to a post on the South line of lot 96032, thence North 20 perches to a post thence west 25 perches to a post on the South line of Same lot 96032, thence North 20 perches to a post thence west 43 perches to the South 20 perches to a post on the South line of Same lot 96032, thence North 20 perches to a post thence west 43 perches to a post thence South 20 perches to a post on the South line of Same lot 96032, thence North 20 perches to a post thence west 43 perches to the place of beginning containing fifty four acres more or less.

Also the Southeast part of lot No 34. Commencing at the Southeast corner of said lot thence west 12 perches to a post on the South line, thence North 27 perches to a post thence North 73°East 12 perches to a post on the east line of said lot No 34. Thence South 31 perches to the place of beginning Containing two 17/100 acres more or less.

Also the Southwest part of lot No 31. Commencing at the Southwest corner of Said lot thence North 4 perches to a post on the west line of Same lot No 31 thence South 68 1/4° East 11 perches & 17 links to a post on the South line of Same lot 31. thence west 10 perches & 24? Links to the place of beginning containing fourteen hundredths of an acre more or less.

The whole of the above described & hereby conveyed tracts of land are estimated to contain ninety Eight 28/100 acres of land be the Same more or less. A certain right of way on lot 760 32 (on 57 acre tract) as described in a deed from John Strahm Jr to Peter Lugenbuhl dated december 9<sup>th</sup> 1899 and recorded in Millersburg in Vol 10 Page 397 is herby and herein Excepted

IN TESTIMONY WHEREOF, They have hereunto set their hands and seals this 8" day of May A.D. 1878 EXCUTED IN THE PRESENCE OF A S Gregg H S Crouck

# Arkansas

... . . . . . . . . . . . .

THE STATE OF OHIO} Before me, A clerk of the County Court in and for said County, Washington County, ss.} personally appeared the above named Peter Luginbuhl Jr. and Elizabeth Luginbuhl his wife, and acknowledge the signing and sealing of the above conveyance to be their voluntary act and deed; and the said Elizabeth Luginbuhl being at the same time examined by me, separate and apart from her said husband, and the contents of said instrument made known to her by me, she then declared that she did voluntarily sign, seal and acknowledge the same, and that she is still satisfied therewith; this 8" day of May A.D. 1878

Received for Record June 4" 1878 Recorded June 5" 1878 J D Shrimplin Recorder P R Smith Clerk County Court Washington County, Arkansas

nate 34, a show a problem on 4.5, " and on buredred perebation port of the Reality was and but Red 12 " and 23 mound of the part of the a line of hill the bar of the bar of the product of the Carl an a a print let the bear of 23 for 1944 " this she part on the Scolle of a block of the ne Consider and a low how preserved and they a net no 30 the work and be practiced at the work of the on in the word of a compart of the gradient of a detree with a for a second of a second of a second of the second of a 10 reg bear a live 2 pro real to be the post the road the world by the live her live her Bar Bar as the be fait is presented in prosting the real in west in water at the 37. W. can bear in the and to a good to a good lane in 12 per chalo the mall a color were grow tel dimer all and he was be out i have been 1. In an wear of the solar so all. We approved and the first the west is some above as the PP operate the head and west of a deter and be a Para the cost part of millagered no 23, 3° greater parcetory 10° in 2. I' Sim ward up and a  $\frac{1}{2} \frac{1}{2} \frac{1$ " Charles to good - the brill be a down in the solution of the solution of the solution of a solution of the solution of Stranding reduing Afreen Burn as to the brown near allow the west proved presses dis herefig R.R.M.B.R.R.R. ISE, AND WILLS SR OFF ChART Drug By Nable Character and S. W. Hick Consillary & constrained and We assisted well for put whether the a of the Council of March 1 Know all Men by these Presents, that Media Arguetical Carton Ga and A log a log the at a large to the date and a grow when whe will a first of some a line will be well a log with a first of some a some a log a log a large to a la in president by Sure lick due part with Sugar buches hich 4

Holmes County Deeds, Volume 42: 44, Recorder's Office, Millersburg, Ohio.

Holmes County Deeds, Volume 42:44, Recorder's Office, Millersburg, Ohio

day of mout & gut Boon ward inder to the fame more on less, more tween up at going on any or had no 2 low War of the deal of the second Same and a second by Consection of the second s IN TESTANON'S WITCHEON, MAY ANT DETERMENTS SHEARS AND UND AND SOUTHIS A HE STATE OF OND, BURNING CARD, BURNING CONTROL OF MANA at a super the designed the Second to .A. D. 182 F 1 6 616 65  $(2 \in \eta)$  $M \sim M M$ 111111

Strahm to Luginbuhl, Quitclaim Deed Holmes County, Ohio Deed Book Volume 42:45 Drawn 6 April 1878, Recorded June 1878

......

Know all Men by these Presents, That John Strahm Jr. deceased to John Strahm Sr. and Elizabeth Strahm his wife, of the County of Holmes and State of Ohio in consideration of the sum of one dollars, in hand paid by the heirs of Peter Luginbuhl deceased late of the County of Holmes and State of Ohio do hereby REMISE, RELEASE, AND FOREVER QUIT-CLAIM unto the said Peter Luginbuhl heirs ad heirs and assigns, forever, all their TITLE, INTEREST, AND ESTATE, legal and equitable, in the following premises, with the appurtenances, situate in the County of Holmes and State of Ohio, and bounded and described as follows: Being especially a certain reservation privileges and rights concerning certain claim and race to a certain Sawmill (at the time in paint township in Said Holmes County and ?now tim? Away) all of which is fully described in a deed made by John Strahm Jr. to said Peter Luginbuhl above named dated December 9" AD 1844, and recorded in Millersburg Holmes Co. O. in vol 10. Page 397. April 26" 1845 and all of Said described reservation privileges and rights are hereby bhe the above grantors Successors to Said John Strahm jr. Remised Released and forever quite claimed unto the Said heirs of Said Peter Luginbuhl deceased and their heirs and assigns.

IN TESTOMONY WHEREOF, they have hereunto set their hands and seal this 6" day of April A.D. 1878 EXECUTED IN THE PRESENCE OF John Strahm (seal)

John Strahm {seal} Elizabeth her X mark Strahm {seal}


Maria Luginbuhl N F Joss

THE STATE OF OHIO, Holmes County, ss Before me, a Notary Public in and for said County, personally appeared the above named John Strahm Jr and Elizabeth Strahm his wife, and acknowledge the signing and sealing of the above conveyance to be their voluntary act and deed; and the said Elizabeth Strahm being at the same time examined by me, separate and apart from ber said husband, and the contents of said instrument made known to her by me, she then declared that she did voluntarily sign, seal, and acknowledge the same, and that she is still satisfied therewith; this 8" day of April A.D. 1878. Received for Record June 4" 1878 NF Joss Not Public Recorded June 1878

J D Shrimplin Recorder

TITLE, IN TRRBST, AND RSTATE. IEAD Continued of the Replaced pressive, with the application of the second second pressive of the second pre Red & Call and water on the second second is a reaction presented in the mark why she is a comp here any advant of the rest of the second of the second of the second of the second of du herdaj REM (SE), RELEASE, AND FOREUME OF DATA ADA DA DA SANA . , and hounded and described as follows. to a quellexcerned mode it which but not a but it is the in the internet of a 1. Hickory & Chickory & Chick Know all Men by these Presents. Jour physican account his why with the course and a low fritten a growth as rear to be when the states of and the second strate the product of the second 3. The spectral of a contract on the second on the second of the second Lugar Caterry work rates Sugar Second 2 19 21 a Chick in consideration of the sum of its and a second in the hird of the barry we built as we well Arupental and State of USA I. and & Consorth & Carleton and & Consorth & Carleton the weller ((h))

Holmes County Deeds, Volume 42:45, Recorder's Office, Millersburg, Ohio



IN TESTIMONY WILLERDE, 1584 have benearto set 2004 hands and send this.

A. H. 187 &

1.1.1

TARGETED BY JULI REPAIRED FOR

Holmes County Deeds, Volume 42:45, Recorder's Office, Millersburg, Ohio

M. Luginbuhl to F. Luginbuhl, Quitclaim Deed Holmes County, Ohio Deed Book Volume 42:46 Drawn 8 April 1878, Recorded 5 June 1878

Know all Men by these Presents, That Mary Luginbuhl Widow of and Peter Luginbuhl (deceased), bis wife, of the County of Holmes and State of Ohio in consideration of the sum of Sixteen hundred Eight 22/100 Dollars, in hand paid by Fredrick Luginbuhl of the County of Holmes and State of Ohio do hereby REMISE, RELEASE, AND FOREVER QUIT-CLAIM unto the said Frederick Luginbuhl his heirs and assigns, forever, all her life dower TITLE, INTEREST, AND ESTATE, legal and equitable, in the following premises, with the appurtenances, situate in the County of Holmes and State of Ohio, and bounded and described as follows:

Being the East part of Military Lot No 33.  $3^{rd}$  quarter &  $10^{th}$  township & 4"Range Commencing at the South east corner of Said lot thence west 93 perches & 12 links to a post on the South line of Said lot thence North 37 perches to a post, thence North 54° east one hundred perches to a post on the north line of same lot thence east 12 perches to the northeast corner of same lot thence South one hundred perches to the place of beginning containing forty one 97/100 acres more or less. Also, the west part of lot No 32. Commencing at the South west corner thence North 100 perches to the north west corner of Said lot thence east 60 perches and 20 links to a post on the north line of lot no 32 thence South 56 perches & 12 links to a post thence North 7 1/2°East 33 perches & 12 links to a post thence South 52 perches to a post on the South line of lot no 32 thence, west 25 perches to a post on the South line of Same lot No 32 thence north 20 perches to a post, thence west 56 perches to a post, thence South 20 perches to a post on the South line of lot No 32 thence west 43 perches to the place of beginning Containing fifty four acres more or less.

Also the South East part of lot No 34. Commencing at the South east corner of said lot thence west 12perches to a post on the South line thence North 27 perches to a post; thence North 73° east 12 perches to a post on the east line of lot no 34, thence South 31 perches to the place of beginning containing two & 17/100 acres more or less

Also the Southwest part of lot No 31. Commencing at the Southwest corner of Said lot thence North 4perches to a post on the west line of lot No 31, thence South 68 1/4° east 11 perches and 17 links to a post on the Southline of same lot No 31, thence west 10 perches and twenty four links to the place of beginning Containing fourteen hundredths of an acre more or less

The whole of the above described and hereby conveyed tracts of land all estimated to contain ninety Eight 28/100 acres of land be the Same more or less.


A certain right of way on lot No 32, (on 59 acre tract) as described in a deed from John Strahm jr. to Peter Luginbuhl dated December 9" 1844, and recorded in Millersburg in Vol 10, page 397 is hereby and herein excepted

IN TESTIMONY WHEREOF, She has bereunto set her hand and seal this 8" day of April A.D. 1878

EXECUTED IN THE PRESENCE OF John Strahm Jr N F Joss in German Mary Luginbuhl {seal}

THE STATE OF OHIO, Holmes County, ss Before me, a Notary Public in and for said County, personally appeared the above named Mary Luginbuhl acknowledged the signing and sealing of the above conveyance to be her voluntary act and deed: this 8" day of April A.D. 1878 Received for Record June 4" 1878 N F Joss Recorded June 5" 1878 Not Public J D Shrimplin Recorder

Know all Men by these Presents, we do and	<i>К.</i>
and the burning of the burning of the burning of the burning of	brady of I a contract of the
Comparison of the subscription of the subscript a state of a state	
count part age a solution of a construction	with $a_{i} = \ell_{i}$ , $i_{i} = -i_{i} d_{i} d_$
	and the second sec
$(\theta_{ij})_{ij} = (\theta_{ij})_{ij} = (\theta_{ij})_{ij$	house and assugary assures, all a constraint
QATAR. IN TORNNO. AND RISTATES IN CONTRACTOR IN THE IN THE POLINIC INVESTIGATION OF	$x_q$ which $x_r$ the following provides, $w \partial b$ lies approximates $x_r$ where $w \partial r_r$ $w_r$
$a_j = rac{1}{\alpha} = i - and State a_j = 0 (1, 2^{-j})^{-j} , and bounded and described ar fallown:$	ihei 40 jahoun
	1. I a survey of the prove of the
a the second	$g_{ij} h_{ij}^{ij} + h_{ij} + h_{ij}^{ij} = h_{ij}^{ij} + h_{ij}^{ij} $
	and the state of the state of the
a second	
$(a,b,c) = \frac{1}{2k} \left[ \frac{1}{2k} 0_{0}_{0_{0}}}}}}}}}$	and the second
and the second of the second of the second	
a second s	
at the to a dream there is the the part have a set of the second of the	20 at 2 proved by a second
and the second second state of the second	and the second
A a to the second of the second se	
a strand of the second provide the second	and the second of the second
	the state of the second state of the
holmes County Deeds, Volume 42:46, Recorder's Office, Millersburg, Ohio	



Holmes County Deeds, Volume 42:46, Recorder's Office, Millersburg, Ohio

6 62 2 8 1.8 The second second 人名 やみや シュイション è have and sure the 1.1.1.1.1 Gelmerty hula herennto set "1 - 1 Star with fitter of COMPACTION A SOUTHESS AND AND J. D. 157 y to the drive AND DISCREPTION OF A STREET, SAME AND A STRE THE STATE OF OHIO. 5 / w / A. W and the second second second

Holmes County Deeds, Volume 42:46, Recorder's Office, Millersburg, Ohio

.....

1

German to Luginbuhl, Quitclaim Deed Holmes County, Ohio Deed Book Volume 42:47 Drawn 19 April 1878, Recorded 5 June 1878

.....

Know all Men by these Presents, That Peter German and Mary German his wife, of the County of Van Wert and State of Ohio Legal Heirs of Peter Luginbuhl late of Holmes Co Ohio deceased in consideration of the sum of four hundred fifty nine 25/100 Dollars, in hand paid by Frederick Luginbuhl of the County of Holmes and State of Ohio do hereby REMISE, RELEASE, AND FOREVER QUIT-CLAIM unto the said Frederick Luginbuhl his heirs and assigns, forever, and all our TITLE, INTEREST, AND ESTATE, legal and equitable, in the following premises, with the appurtenances, situate in the County of Holmes and State of Ohio, and bounded and described as follows:

Being the east part of Military lot 71033.3d quarter 10" township & 4" range Commencing at the South east corner of said lot thence west 93. perches & 12 links to a post on the South line of Said lot, thence North 37 perches to a post, thence North 54° East one hundred perches to a post on the North line of same lot thence east 12 perches to the South east corner of Said lot then South one hundred perches to the place of beginning containing forty one 97/100 acres more or less. Also the west part of lot No 32 Commencing at the Southwest corner, thence North 100 perches to the Northwest corner of Said lot, thence East 60 perches & 20 links to a post on the North line of lot No 32. thence South 56 perches & 12 links to a post thence North 70 1/2° East 33 perches & 12 links to a post thence South 52 perches to a post on the South line of lot No 32, thence west 25 perches to a post on the South line of Same lot No 32 perches to a post on the South line of lot No 32, thence west 57, perches to a post thence South 20 perches to a post on the South line of Same lot thence west 43 perches to the place of beginning Containing fifty four acres more or less.

Also the South East part of lot No 34 Commencing at the South east corner of Said lot, thence west 12 perches to a post on the South line thence north 27 perches to a post, thence north 73° east 12 perches to a post on the east line of Same lot thence South 31 perches to the place of beginning containing two 17/100 acres more or less.

Also the Southwest part of lot No 31. Commencing at the Southwest corner of Said lot thence North 4 perches to a post on the West line of Said lot thence South 68 1/4° east 11 perches & 17 links to a post on the South line of Same lot. Thence West 10 perches & 24 links to the place containing fourteen hundredth of an acre more or less.

The whole of the above described & hereby conveyed tracts of land are estimated to contain ninety Eight 28/100 acres of land be the Same more or less.

A certain right of way on lot No 32 (on 59 acre tract) as described in deed from John Strahm Jr to Peter Luginbuhl dated December 9" 1844 and recorded in Millersburg in Vol 10. page 397 is hereby and herein Excepted.

IN TESTIMONY WHEREOF, they have hereunto set their hands and seals this nineteenth day of April A.D. 1878 EXECUTED IN THE PRESENCE OF Peter German {seal} Davis Johnson in Dutch Mary German {seal} THE STATE OF OHIO, Van Wert County, ss Before me a Notary Public in and for said County, personally appeared the above named Peter German and Mary German his wife, and acknowledged the signing and sealing of the above conveyance to be their voluntary act and deed; and the said Mary German being at the same time examined by me, separate and apart from her said husband, and the contents of said instrument made know to her by me, she then declared that she did voluntarily sign, seal, and acknowledge the same, and that she is still satisfied there with; this 19" day of April A.D. 1878

Received for Record June 4" 1878 Recorded June 5 1878

......

Davis Johnson Notary public Vanwert County Ohio

.....

Bartha is and concerpted 2 of 200 Bartha percents 2 4 dispose a ser a section of the proconcerpt and a discover of the proconcerpt and a discover of the pertension of the section of the tension of the section of the tension of the section of the tension of the section of the section of the tension of the section of the section of the tension of the section o

AN TESTLMOANY DYDRI A. 40 S.C. d.H ANDROMEOR AND ARACK C. 11 A.D. J. M. D. D. KA

Holmes County Deeds, Volut

Know all Men by these Presents, That Pair Co. and second by the constitution of the second of for the second of the constraints of the constitution of the second of the secon a in hund paid by I it starts derag war out of the County of the second do hereby REMISE, RELEASE, LAN. FOREVER OF LOUTALD upta the man server of Unit A sugar buch le de heirs and assigns, income, at-TITLE, IN TRUEST, AND ESTITE, legal guilable, in the following premises, with the appartements of each present on and State of Healaster , and hounded and described as pottones The after cast of the presidence to most to nearly the market of the second of the sec partitione westy is a second and and the stand of partition of the second design to be a partition of the Test a presidence produce produce the set the const the second the second of the secon But we have not property to the part of a grant in grant about of the property of the presidence of the prathemant on me of the more that to prache the the the the second sy fare and the second of the second s When als for post allow how a col not . The read all the producted a balance of the annex? " to all go a set to the spect the reader while the dester goat is the south of provide a provide a provide a spectra of the south you at 110 31 and a not the 1.0 por distance with the case with the property sport the case of a port of a part of the of the former from and the and a set of property of the processing the date of supply and a set of the the second of the second part of the second se to a second second second by second second the second by the product second by the second second second second for a transmission of a second s a transfer of the second through the second for the second by the story of Last 12 parts 3 - a former a harpester and a sugar a second as a second a

To a we were a state cake marked to us about

Holmes County Deeds, Volume 42:47, Recorder's Office, Millersburg, Ohio

Amstutz to Luginbuhl, Quitclaim Deed Holmes County, Ohio Deed Book Volume 42:48 Drawn 28 April 1878, Recorded 6 June 1878

Know all Men by these Presents, That Jacob Amstutz and Henrietta Amstutz his wife, of the County of Isabella and State of Michigan legal heirs and representatives of Peter Luginbuhl late of Holmes Co Ohio deceased in consideration of the sum of four hundred fifty and 25/100 Dollars, in hand paid by Frederick Luginbuhl of the County of Holmes and State of Ohio do hereby REMISE, RELEASE, AND FOREVER QUIT-CLAIM unto the said Frederick Lubenbuhl his heirs and assigns, forever, all our TITLE, INTEREST, AND ESTATE, legal and equitable, in the following premises, with the appurtenances, situate in the County of Holmes and State of Ohio, and bounded and described as follows:

Being the east part of Military lot 71033.3d quarter 10" township 9" range Commencing at the South east corners of said lot thence west 93 perches & 12 links to a post on the South line of Said lot thence North 67 perches to a post thence North 54° east one hundred perches to a post on the north line of Same lot, thence east 12 perches to the north east corner of Said lot thence South one hundred perches to the place of beginning containing forty one 97/100 acres more or less. Also the west part of lot No 32 Commencing at the South west corner thence North 100 perches to the North west corner of Said lot thence east 60 perches & 20 links to a post on the South line of Same lot thence South 56 perches & 12 links to a post thence North 70 1/2° east 33 perches & 12 links to a post, thence South 52 perches to a post on the South line of Same lot thence south 52 perches to a post on the South line of Same lot thence South 20 perches to a post on the South line of Same lot thence South 52 perches to a post on the South line of Same lot thence west 25 perches to a post on the South line of Same lot thence South 20 perches to a post on the South line of Same lot thence west 56 perches to a post, thence South 20 perches to a post on the South line of Same lot thence west 43 perches to the place of beginning containing fifty four acres more or less

Also the Southeast part of lot No 34. Commencing at the Southeast corner of Said of Said [*sic*] thence west 12 perches to a post on the South line thence North 27 perches to a post thence North 73° east 12 perches to a post on the east line of Same lot thence South 31 perches to the place of beginning containing two 17/100 acres more or less.

Also the Southwest part of lot No 31. Commencing at the Southwest corner of Said lot thence North 4 perches to a post on the west line of lot No 31 thence South 68 1/4° east 11 perches & 17 links to a post on the South line of Said lot no 31, thence west 10 perches & 24 links to the place of beginning containing fourteen hundredth of an acre more or less

The whole of the above described and hereby conveyed tracts of land are estimated to contain ninety Eight 28/100 acres more or less. A certain right of way on lot no 32 (on 59 acre tract) as described in a deed from John Strahm to Peter Lugenbuhl dated December 9" 1844, and recorded in Millersburg in Vol 10 Page 397 is hereby and herein excepted.

## State of Michigan, County of Isabella ss

I John W Hand Clerk of Said County and Clerk of the Circuit Court of the county aforesaid which is a Court of record having a seal do hereby certify that C A Brown whose name is subscribed to the certificate or proof of acknowledgement of the annexed instrument and therein written was at the time of taking Such proof or acknowledgement a notary public in and for Said county duly commissioned and qualified and duly authorized to take the Same And further that I am acquainted with the hand writing of Such notary public and verify believe that the Signature to the Said certificate or proof of acknowledgement is Genuine I further certify that Said instrument is executed and acknowledged according to the laws of this State. In testimony whereof I have hereunto Set my hand and affixed the Seal of Said court and county at Mt plesant this 25" day of april AD 1878 John W Hand Clerk

IN TESTIMONY WHEREOF, they have hereunto se their hands ands [sic] seal this 25" day of April A.D. 1878

EXECUTED IN THE PRESENCE OF Alexander Myers C Brown

Jacob Amstutz {seal} Henriet Amstutz {seal}

.. ..

## Michigan

THE STATE OF **OHIO** Isabelle County, ss. Before me, Notary Public in and for said County, personally Appeared the above named Jacob Amstutz and Henratta Amstutz his wife, and acknowledged the signing and sealing of the above conveyance to be their voluntary act and deed: and the said Henrietta Amstutz being at the same time examined by me, separate and apart from her said husband, and the contents of said instrument made known to her by me, she then declared that she did voluntarily sign, seal, and acknowledge the same and that she is still satisfied therewith; this 25 day of April A.D. 1878

Received for Record June 4" 1887 Recorded June 6" 1878 J D Shrimplin Recorder C A Brown Notary Public

Know all Men by these Presents. That factor busterly and Hornsetter Aneled propresentations of Boter Sourgen Corps This wife, of the County of Sector Sector of the Source of the Sou Wind Spate Dollars in hand paid by a second to aber genetic he . . . of the Country of Allettices and Steels of do pereby REMISE, BELEASE, AND POREVER OUT CLAIM unto the sold of the Conch Chec. Jugard all 1 11 heirs and assigns, forever, all Crept-TITLE, INTEREST. AND ESTATE, legal and equilable , in the following premises, with the appartenances, stingle in the County Actives and State of Cheir , and bounded and described as follows: and soft is a more in as 33, 3" courses in soint series commenced bedress cast care of sales the There west 9 & person out dicho love, poster the second which and an in the My he course to a post the and the second of a cost and a weather spectrum mer with a comparate we can the weather of the weather watte was a grade into The aspenditure surranted perches to the prover of one to many set of a low of the second of the second set of the second Burling at no. Vale and more a new south water and the a north 100 for compart with and a growther & the accordence of 65 15 the We who have post on the first being Same let the second to be proved in state post the recent of the second of the sec 2013 ancho to a goother we go ath ( ) go a bis to a post a lotte all lagge ground the account 2 by corolation , and a The go all broke for we be there & with I a proper of read any we prote a post the weeks the refer spectrum for the first The property of a constant converte for porcher some proper and a constant of the course of the courses 1 Har the wet wat & 17 mg 25 dy & and a second weath and we we had a carde but a carde be sugar second of protein 12 2 post in the the 1- 2 war west by water do up out down north 23° west 12 por also were proved the second of a second we Ware and I proves to the place of beginning and ware was the realist and the second of the

1830 he don't have post stat no a bab more singer to be well and a don't have be well and the state of the post and the set of a low could be added and a dop and it presses to be been been been been a low a low a set of a so 10, and 10 is the filling a courd be granding on the integration of a set of the set of the set of the set of the 10, and 10 is the filling a courd be granding on the integration of the set of

Holmes County Deeds, Volume 42:48, Recorder's Office, Millersburg, Ohio

Sugar, A hat the the merel of a little to a to Consume weat a think west more a ball we there shall a not the a part We will be the to the trad sale we be under so enter we when which go we we were falled when falled we way to 1. and in a lat of the war to ash rate the buck ash in the buck whet we had a buck of the address of the mark mark a very prover all Martine right function of the 3% were than I and an every burger of a print broken 420.22 3 8 Wer police the reserved of the game of the preservery Broken out when the bar we we were and a first " Press as your does a description the weeks so to take some the lynd to a lynd to a compared to be about a relation 2 and a first may a locar from two and by and and well all all printered a sound of help, a call Pauley meditor ( and ) Burnet was of hid analy and and is a key proper to proper a charge menter on the probability in the and a probably on the second on the second on the i an in rectary with the west produce that the prover ties to the deliver of the prover of we have we and a to 1. The art a red to red the most in the active description is a set " , letter be a rate of a 13 9 hoursed bear as a miller wery to back a Back a 2 have going a. a tak bere a many address of a real reality that a Ally and a rear of the rear of the adversary is the a that and a press of all breases down a look the as a specification of the constraint and the constitues on a second the Bucklink and a the state the free of reading and and by the the set all of an ever and 1. Car 1. 2. 9. 1. 1. hurs hereunsee at W & hereb undergal this A TEST ON TON WITHINE A A. D. 187 The NAMES OF A DRIVE PARTY OF A DRIVEN DR to Marce Second and the construction of the

Holmes County Deeds, Volume 42:48, Recorder's Office, Millersburg, Ohio

Henry Verder 5 1.20 V <u>.</u> 1. 4 with a real many or hery trans and a bound on a fund and you a ball of the same and an using independently with a late the same a true printed to an assarch of a low presence in , i an an relarg per believen a solid believe that this super the sector to the sector be to a proper of so have a case of a sector of Were in Specthage with partice instruments exceeded exceeded on which of the route land and and 1. A. Berrek placter as have been welled with a weller price to me with a section with a section of a conservation March a March 1.200 Hickory Card 1. 6. 8. 1. 1 13' TESTIMON'Y WHEREOF, May . Anto heremeto an Dist. handy madeal this all a grant and due to and the part of and they a property "burney, so, I approved the elsery particul" Second Second Bufare and at 9 3 moundate 2213 : t . A. D. 187. THE STATE OF OTHO. the second they are 3 × 1 € × 5 6 A. Beer (1, 1, 2, 1)1 2 1 - en la state de la state de la

Holmes County Deeds, Volume 42:48, Recorder's Office, Millersburg, Ohio

J Luginbuyl to F Luginbuhl, Quitclaim Deed Holmes County, Ohio Deed Book Volume 42:49 Drawn 20 April 1878, Recorded 6 June 1878

Know all Men by these Presents, That John Luginbuhl and Elizabeth Luginbuhl his wife, of the County of Richardson and State of Nebraska legal heirs & representatives of Peter Luginubhl late of the county of Holmes Ohio deceased in consideration of the sum of four hundred fifty nine 25/100 Dollars, in hand paid by Frederick Luginbuhl of the County of Holmes and State of Ohio do hereby REMISE, RELEASE, AND FOREVER QUIT-CLAIM unto the said Frederick Luginbuhl his heirs and assigns, forever, al their TITLE, INTEREST, AND ESTATE, legal and equitable, in the following premises, with the appurtenances, situate in the County of Holmes and State of Ohio, and bounded and described as follows:

Being the east part of Military lot No 33-3d quarter 10 township & 4" Range Commencing at the South west corner of Said lot thence west 93 perches & 12 links to a post on the South line of Said lot thence North 37 perches to a post thence North 59° East one hundred perches to a post on the north line of Same lot. Thence east 12 perches to the North east corner of Same lot thence South one hundred perches to the place of beginning forty one 97?100 acres more or less. Also the west part of lot No 32 Commencing at the South west corner thence North 100 perches to the north west corner of Said lot, thence East 60 perches & 20 links to a post on the north line of lot No 32 thence South 56 perches & 12 links to a post thence North 70 1/2° East 33 perches & 12 links to a post, thence South 52 perches 60 a post on the South line of Same lot, thence west 25 perches to a post on the South line of Same lot, thence North 20 perches to a post, thence west 56 perches to a post, thence South 20 perches to a post on the South line of Same lot thence west 43 perches to the place of beginning containing fifty four acres more or less. Also the South cast part of lot No 34 Commencing at the South east corner of Said lot thence west 12 perches to a post on the South line thence North 27 perches to a post. Thence north 73° East 12 perches to a post on the east line of Same lot thence South 31 perches to the place of beginning Containing two 17/100 acres more or less.

Also the South west part of lot No 31 Commencing at the South west corner of Said lot thence North 4 perches to a post on the west line of lot No. 31, thence South 68 1/4° east 11 perches & 17 links to a post on the South line of Same lot No 31 thence west 10 perches & 24 links to the place of beginning containing fourteen hundredths of an acre more or less.

The whole of the above described and hereby conveyed tracts of land are estimated to Contain ninety Eight 28/100 acres be the Same more or less.

A certain right of way on lot 32 (on 54 acre tract) as described in a deed from John Strahm Jr to Peter Luginbuhl dated December 9" 1844 & Received in Millersburg in Vol 10' Page 397, is hereby and herein excepted.

IN TESTIMONY WHEREOF, they have hereunto set their hands and seals this 20" day of April A.D. 1878

EXECUTED IN THE PRESENCE OF in german John Luginbuhl (seal) O L Pinker Elisabeth Luginbuhl (seal) M W Wallace

## Nebraska

. . . . . . . . . .

THE STATE OF OHIO, Richardson County, ss. Before me, a Notary Public in and for said County, personally appeared the above named John Luginbuhl and Elisabeth Luginbuhl his wife, and acknowledged the signing and sealing of the above conveyance to be their voluntary act and deed; and the said Elisabeth Luginbuhl being at the same time examined by me, separate and apart from her said husband, and the contents of said instrument made known to her byme, she then declared that she did voluntarily sign, seal, and acknowledge the same, and that she is still satisfied therewith: this 20" day of "April A.D. 1878

Received for Record June 4" 1878 Recorded June 6" 1878 J D Shrimplin Recorder

O. J Pinker Notary Public

a grand the concernent	<u></u>
prestor cat no 31 & menering	Know all Men by these Presents, Thus files because
and all wards have been as a const to gove ward and a few of the second of the second and the se	and C. C. 200 with an experimentation of the sum of an interaction of the sum of the sum of the sum of the sum of an interaction of the sum of the sum of an interaction of the sum of
+ Muo cover 2 in the Summing care	A (2.5-10) All and state of CALC And bounded and described as follows:
en conserver der eine oder 1917 Eller tetre oppgetere	M son styped a data per nost det et et la traffe de la data de la data de la data data de la data de la data de la data d
SREUE, S.C. buse howanto set - D. 187 * Notest	(1) State State postimizer on the Day and State of state of the constance of the State State of the State
Volume 42:49, Recorder's Office, Millersbur	Holmes County Deeds, Volume 42:49, Recorder's Office, Millersburg, Omo

parties and how the decourt to part of rates of the flat and compressing a some in a second on the 14.20 Saper the real of the sol 20031 & moundary of the death weather and a solar of a line 2 ways They all all a let not he want have the of a ral the factor of and a love that a law the back and a second and a second of burgers we have been able to be for the second second and the second second second The relation of the reader Section 5 1823 when and a radie of the William \* " a produce the comparison with the config on any all tracks and and the contact of the above a all all of the all the 157 PESTLADAY WITCHOF, and here become as a land and the If it and to the deter of wear wareney I at summer and prove wear and the Red and the second at the a sty a good the occurrent he bear and a water in White many much beachers of the A. D. 152 V to a Marshie RDF AFRICATION AND We want the second second second S. C. S. B. C. C.

Holmes County Deeds, Volume 42:49, Recorder's Office, Millersburg, Ohio

No. 200 103 10 1101 his wife, with well-workship if the step of a party of the step of a second We and the appropriate from a " amore & Maker was red rich File ... 8. 8. 4. 6. 5 × 5 × 5 × 5 3112 in growing that go receiving a radiate to and the de and be reached by the legan be the huve hereaterto set de de la hand, and seak this Sumply, So National the address sugar of Star Star Star Star mary the wo 化化学 劉子 化丁化 In construction Web and the Walt of the and the second 20 a rest of the Account while TESTOMONY WILLERINE, JA. C. A. 1. 187.3 THE STATE OF OHIO. 包括 化乙酰氨基化 的第三人称单数 网络马克斯马克 6 mg 84 last mail and all was here 1 \* 1

Holmes County Deeds, Volume 42:49, Recorder's Office, Millersburg, Ohio

C Luginbuyl to F Luginbuhl, Quitclaim Deed Holmes County, Ohio Deed Book Volume 42:50 Drawn 16 April 1878, Recorded 6 June 1878

Know all Men by these Presents, That Christian Luginbuhl and Juretta Luginbuhl his wife, of the County of Danton and State of Texas legal heirs and representatives of Peter Lugenbuhl last of Holmes Co Ohio deceased in consideration of the sum of four hundred fifty nine 25/100 Dollars, in hand paid by Frederick Luginbuhl of the County of Holmes and State of Ohio do hereby REMISE, RELEASE, AND FOREVER QUIT-CLAIM unto the said Frederick Luginbuhl his heirs and assigns, forever, all our TITLE, INTEREST, AND ESTATE, legal and equitable, in the following premises, with the appurtenances, situate in the County of Holmes and State of Ohio, and bounded and described as follows:

Being the east part of Military lot no 33 3d quarter & 10 township & 4" range Commencing at the South east corner of Said lot thence west 93 perches & 12 links to a post on the South line of Said lot thence North 37 perches to a post thence north 54° east on hundred perches to a post on the north line of Said lot, thence east 12 perches to the North East corner of Said lot thence South one hundred perches to the place of beginning containing forty one acres & 97/100 of an acre be the Same more or less.

Also the west part of lot no 32 Commencing at the Southwest corner thence north 100 perches to the north West corner of Said lot thence east 60 perches and 20 links to a post on the north line of Same lot No 32 thence South 56 perches & 12 links to a post thence North 70 1/2° East 33 perches & 12 links to a post thence South 52 perches to a post on the South line of lot no 32. thence west 25 perches to a post on the South line of Same lot no 32 thence north 20 perches to a post thence west 56 perches to a post thence South 20 perches to a post on the South line of lot no 32 thence west 43 perches to the place of beginning containing fifty four acres more or less.

Also the Southeast part of lot No 34. Commencing at the Southeast corner of Said lot thence west 12 perches to a post on the South line thence north 27 perches to a post; thence north 73° east 12 perches to a post on the east line of lot no 34, thence South thirty one perches to the place of beginning containing two 17/100 acres more or less.

Also the Southwest part of lot No 31. Commencing at the Southwest corner of Said lot thence north 4 perches to a post on the west line of Said lot no 31. thence South 68 1/4° east 11 perches and 17 links to a post on the South line of Same lot No 31 thence west 10 perches & 34 links to the place of beginning containing fourteen hundredth of an acre more or less.

The whole of the above described tracts of land all estimated to contain ninety Eight 28/100 acres of land be the Same more or less

A Certain right of way on lot No 32 (on 54 acre tract) as described in a deed from John Strahm Jr to Peter Luginbuhl dated December 9" 1844 and Recorded in Millersburg in vol 10 Page 397 is hereby and herein excepted.

IN TESTIMONY WHEREOF, they have hereunto set their hands and seals this 16" day of May A.D. 1878

EXECUTED IN THE PRESENCE OF N Smith Thomas Crawford C Luginbuhl (seal) Juretta Luginbuhl (seal)

. . . .

## Texas

THE STATE OF OHIO Danton County, ss Before me a Notary Public in and for said County, personally appeared the above name Christian Luginbuhl and Juretta Luginbuhl his wife, and acknowledge the signing and sealing of the above conveyance to be their voluntary act and deed: and the said Juretta Luginbuhl being at the same time examined by me, separate and apart from her said husband and the contents of said instrument made known to her by me, she then declared that she did voluntarily sign, seal and acknowledge the same, and that she is still satisfied therewith; this 16" day of May A.D. 1878

Received for Record June 4" 1878 Recorded June 6" 1878 J D Shrimplin Recorder. lelade Griffith Notary Public

Know all Men by these Presents, and Wettern Assessed of a second and a second and a second and a second and a second a s	
--	--

Holmes County Deeds, Volume 42:50, Recorder's Office, Millersburg, Ohio

Holmes County Deeds, Volume 42:50, Recorder's Office, Millersburg, Ohio

is a relation of a source be the as the second and the house and a second representation of a literation of the second and the second of the 14 W. C. S. S. S. M. Hally S. S. & Samuelly Sold and a solar to be solar solar and the solar Same Shall Shall Samp all and the work of the little for the A also be a source to the presence of a day back fring ber the way and that And her web ut the Again and web lier Place of a second where to a good the second March & a to hill rate and so that 3. Same and a good and been been the on and the state of the state of the A. D. 1524 A state of a state of the state of the state 

MAM as all suffere the Cord as a receive flag at a set of a set of a loss of a loss of the cord of a set of a

g and the heater of the standard and the outer and the second and the second and the state of the second second

600 2000 1.111 Jana Willaker and At Constitute Ast here herento set level hours and such the Country, year to convert the manual second deep of to me above good to be had 222 Mala - additional Hola Walnut N. TRSTANONY WHERE'S A. B. 187 2 THE STATE OF ONEO, AND FEDERAL PROPERTY AND 1 H 11 . . **. .** . .

Holmes County Deeds, Volume 42:50, Recorder's Office, Millersburg, Ohio

Aultman & Hoffman to Luginbuhl, Quitclaim Deed Holmes County, Ohio Deed Book Volume 63:142 Drawn 11 April 1900, Recorded 13 June 1900

Know all Men by these Presents, That We Matilda Aultman and G. J. Hoffman and Lulu Huffman his wife, of the County of Holmes and State of Ohio in consideration of the sum of one Hundred and Eighty two Dollars in hand paid by Frederick Luginbyhl of the County of Holmes and State of Ohio do hereby Remise, Release and Forever Quit-Claim unto the said Frederick Luginbyhl his heirs and assigns, forever, all their Title, Interest and Estate, legal and equitable in the following premises, with the appurtenances, situate in the County of Holmes and State of Ohio, and bounded and described as follows:

. . .. .

. ..

Being the East part of Military Lot No 33. 3<u>d</u> quarter Township 10 & Rang 4 Commencing at the South East corner of Said Lot thence West 93 perches 12 links to a post on the South line of Said Lot thence North 37 perches to a post. Thence North 54° Est one hundred perches to the place of beginning containing Forty one 97/100 acres be the Same more or less. Also the West part of Lot No 32. Commencing at the South West Corner thence North 100 perches to the North West corner of Said Lot. Thence East 60 perches & 20 links to a post on the North line of Lot No 32, thence South 56 perches & 12 links to a post, thence North 70 1/2° East 33 perches & 12 links to a post; thence South 52, perches to a post on the South line of Lot No 32, thence West 25 perches to a post on the South line of Same lot No 32, thence North 20 perches to a post. Thence West 50 perches to a post. Thence South 20 perches to a post on the South line of lot No 32 thence West 43 perches to the place of beginning containing Fifty Four acres more or less.

Also the South East part of Lot No 34, Commencing at the South East corner of Said lot thence west 12 perches to a post on the South line. Thence North 27 perches to a post. North 73° East 12 perches to a post on the East line of Said Lot No 34, thence South 31 perches to the place of beginning Containing two 17/100 acres more or less.

Also the South West Corner of Lot No 31. Commencing at the South West Corner of Said Lot. Thence North 4 perches to a post on the West line of Same Lot No 31. Thence South 68 <sup>1</sup>/<sub>4</sub>° East 11 perches & 17 links to a post on the South line of Same Lot 31. thence West 10 perches & 234 links to the place of beginning containing fourteen hundredths of an acre more or less.

The whole of the above described & hereby conveyed tracts of land are estimated to contain Ninety Eight 28/100 acres of land be the Same more or less.

A Certain right of way on Lot No 32. (On 54 acre tract) as described in a deed from John Strahm Sr. to Peter Luginbyhl dated December the 9" 1844, and Recorded in Millersburg in Vol 10 Page 397, is hereby and herein excepted.

In Testimony Whereof, We have hereunto set our hands and seals this 11" day of April A. D. 1900

EXECUTED IN PRESENCE OF E. E. Olmstead George Leyman

Lulu Hoffman (SEAL) Matilda Aultman (SEAL) G. J. Hoffman (SEAL) THE STATE OF OHIO, Homes County, ss Before me, a Notary Public in and for said County, personally appeared the above named Matilda Aultmann and G. J. Hoffman and Lulu Hoffman his wife and acknowledged the signing and sealing of the above conveyance to be their voluntary act and deed this 11" day of April A. D. 1900 Received for Record at 9 o'clock A.M. June 5" 1900 Recorded June 13" 1900 John Burkey Recorder

Thous all light of the Placeal S, and the stand of the constraint of the standard of the constraint of the standard of the sta
--

.... ...

.... .....

SEGL. 1. Y. I. M. C. AALLAN .. SUGL Puritorial device on the second and the south that the second sec to timp AAMAAA SEAle SEAL. WELL CONTRACT Derton Hef 30 Costinoin Whereal, LAL ..... hore herewale set laster hunds and sould this 1. W. 1800 RXECTED IN PRESENCE OF E. E. D. Wardred Contraction of the second s

Holmes County Deeds, Volume 63:142, Recorder's Office, Millersburg, Ohio

6. J. May May Landres State SEAL. to timp HESTATE OF OHIO, REVEN Children Markheit Markheit Markheit, Markhe SEML. SEAL. E. E. C. Lander In Testinony Warroh Less ... have herearto set assess hands and souls this Sec. 12 pretare Burberg and (1) 1. A. D. 1900 avoid ..... Jerusan 12 RXECUTED IN PRESENCE OF E. E. Olumbed

Holmes County Deeds, Volume 63:142, Recorder's Office, Millersburg, Obio

Hart to Luginbuhl, Quitclaim Deed Holmes County, Ohio Deed Book Volume 63:143 Drawn 19 March 1900, Recorded 13 June 1900

Know all Men by these Presents, That We William Hart and Catharine Hart his wife, of the County of Logan and State of Ohio in consideration of the sum of Ninety one Dollars in hand paid by Frederick Luginbyhl of the County of Holmes and State of Ohio do hereby Remise, Release and Forever Quit-Claim unto the said Frederick Luginbyhl his heirs and assigns, forever, all Ohio Title, Interest and Estate, legal and equitable, in the following premises, with the appurtenances, situate in the County of Holmes and State of Ohio, and bounded and described as follows:

Being the East part of Military Lot No 33. 3d quarter Township 10 Range 4. Commencing at the South East corner of Said Lot. Thence west 93 perches and 12 links to a post on the South line of Said Lot. Thence North 37 perches to a post. Thence North 54° East on hundred perches to a post on the line of Same Lot. Thence East 12 perches to the North East Corner of Same Lot. Thence South one hundred perches to the place of beginning: containing Forty one 97/100 acres be the Same more or less.

Also the West part of Lot No 32. Commencing at the South West Corner thence North100 perches to the North West Corner of Said Lot: thence East 60 perches & 20 links to a post on the North line of No 32, thence South 56 Perches & 12 links to a post: thence North 70 1/2° East 33 perches & 12 links to a post: thence South 52 perches to a post on the South line of Lot No 32: thence West 25 perches to a post on the South line of Same Lot No 32, thence West 50 perches to a post, thence South 20 perches to a post and by South line of Same Lot No 32: thence West 50 perches to a post, thence South 20 perches to a post and by South line of Same Lot No 32: thence West 43 perches to the place of beginning containing Fifty four acres more or less.

Also the South East part of Lot No 34. Commencing at the South East corner of Said Lot. Thence west 12 perches to a post on the South line. Thence North 27 perches to a post thence North 73° East 12 perches to a post on the East line of Said Lot No 34. thence South 31 perches to the place of beginning containing two and 17/100 acres more or less.

Also the South west part of Lot 31. Commencing at the South West Corner of Said Lot; thence North 4 perches to a part on the West line of Said Lot No 31, thence South 68 1/4° East 11 perches & 17 links to a post on the South line of Same Lot No 31, thence South 68 1/4° East 11 perches & 17 links to a post on the South line of Same Lot 31, thence west 10 perches & 24 links to the place of beginning containing fourteen hundredths of an acre more or less.

The whole of the above described & hereby conveyed tracts of land are estimated to contain Ninety Eight 28/100 acres be the Same more or less.

A Certain right of way on Lot No 32, on (54 acre tract) as described in a deed from John Strahm Sr. to Peter Luginbuyl dated December 9" 1844, and Recorded in Millersburg in Vol 10 Page 397, is hereby and herein excepted

In Testimony Whereof, we have hereunto set our hands and seals this 19" day of March A.D 1900 EXECUTED IN PRESENCE OF William Hart {Seal} R N Jardan Catharine Hart {Seal} Belle Tiplinger THE STATE OF OHIO, Logan County, ss. Before me, a Notary Public in and for said County, personally appeared the above named William Hart and Catharine Hart his wife, and acknowledged the signing and sealing of the above conveyance to be their voluntary at and deed; this 19" day of March A. D. 1900 Received for Record at 9 o'clock a.m. June 5" 1900 Recorded June 13" 1900 John Burkey Recorder

these Pre	
in consideration of the sum of	Ris wife, if the Cauthay I and a marked and and and and and and a state of the Cauthard and a state of the st
(2) (D) (D) (D) (D) (D) (D) (D) (D) (D) (D	A structure state and assignt protection of the second state in the pathoding invention and assignt protection of the state in the pathoding inventors, with the apparticulars, situate as 2 + 6, and and described as bilare.
and the source of the state of the 22 and the second of the source of the state of the second of the	
1 Earl for 1 1 1 2 24, Ex.	A 24 Exponent of the bard & Ford Ford Ford and the bard of the bar

δ

4. The bold of the for the for the source of the bold of the for the formation of the forma SIM  $\lesssim \sum_{i=1}^{N} A_{i}^{i} \delta_{i}$ 114 M A 14 1 6 51.18 N 21.2 8 10 i O ji Callerina Hente Ever March March GANNY Pund & and scale this Iolmes County Deeds, Volume 63:143, Recorder's Office, Millersburg, Ohio He Schmony Whereof. As a have how only sel Marsh .... 4. D. 1800 Û EXECUTED IN PRESENCE OF S Mr. Oak Line A. J. Jourdan.

Bytone mer a Charles of a loss of the one of the out of the other mends of the the other mends of the the other second of the the other second of the other second of the other of the othe les lien 11238 SEM. S & A 1., . . . S E. A. SEAN. SEAL W. + Marcharon Ludheniun Neit. No to any a his wife, and achieved and starting of the above conceptores to be Marchon weboulder at web devise the devised in the second second in the second 34 Testimony Wherrof. bad. ... here bereunto set CLASS. hand & and south this 1900 Deckerry appeared the observation 1890 No har and a second and Berind tor Record at 9 acted all of fundered 21" BAN JAN LANN Merela ... A. n. 1800 Ó Burn 120 EXECUTED IN PRESENCE OF A Aundam. Recorded

Holmes County Deeds, Volume 63:143, Recorder's Office, Millersburg, Ohio

Moor to Luginbuhl, Quitclaim Deed Holmes County, Ohio Deed Book Volume 63:144 Drawn 20 April 1900, Recorded 13 June 1900

Know all Men by these Presents, That We Clara S. Moor and William P. Moor Her husband his wife, of the County of Summit and State of Ohio in consideration of the sum of Ninety one Dollars, in hand paid by Frederick Luginbyhl of the County of Holmes and State of Ohio do hereby Remise, Release and Forever Quit-Claim unto the said Frederick Luginbyhl his heirs and assigns, forever, all their Title, Interest and Estate, legal and equitable, in the following premises, with the appurtenances, situate in the County of Holmes and State of Ohio, and bounded and described as follows:

Being the East part of Military lot No 33. 3. quarter Township 10 & Range 4. Commencing at the South East Corner of Said Lot. Thence West 93 perches & 12 links to a post on the South line of Said Lot. Thence North 37 perches to a post: thence North 54° East one hundred perches to a post on the North line of Same Lot. Thence East 12 perches to the North East corner of Same Lt. thence South one hundred perches to the place of beginning containing Forty one 97/100 acres be the same more or less.

Also the West part of Lot No 32. Commencing at the South West Corner: thence North 100 perches to the North west corner of Said Lot. Thence East 60 perches & 20 links to a post on the North line of Lot No 32 thence South 56 perches & 12 links to a post: thence North 70 1/2° East 33 perches & 12 links to a post; thence South 52 perches to a post on the South line of Lot No 32, thence West 25 perches to a post on the South line of Same Lot No 32; thence North 20 perches to a post; thence West 50 perches to a post. Thence South 20 perches to a post on the South line of Same Lot No 32, thence West 50 perches to a post. Thence South 20 perches to a post on the South line of Same Lot No 32, thence west 73 perches to the place of beginning containing Fifty Four acres more or less.

Also the South East part of Lot No 34. Commencing at the South East corner of Said Lot. Thence west 12 perches to a post on the South line: thence North 27 perches to a post: thence North 73° East 12 perches to a post on the east line of Said Lot No 34. thence South 31 perches to the place of beginning containing two 17/100 acres more or less.

Also the South West part of Lot No 31. Commencing at the South West corner of Said Lot. Thence North 4 perches to a post on the West line of Same Lot No 31. thence South 68 1/4° East 11 perches and 17 links to a post on the South line of Same Lot 31. Thence West 10 perches & 24 links to the place of beginning containing Fourteen hundredths of an acre more or less.

The whole of the above described & hereby conveyed tracts of land are estimated to contain Ninety Eight 28/100 acres of land be the same more or less.

A certain right of way on Lot No 32.(on 54 acre tract) as described in a deed from John Strahm Sr. to Peter Luginbyhl dated December 9" 1844. and Recorded in Millersburg in Vol 18" Page 397, is hereby and herein excepted.

In Testimony Where of, we have hereunto set sour hands and seals this 20" day of April A. D. 1900

EXECUTED IN PRESENCE OF Elsie E Hoffman P. H. Hoffman

Mrs. Clara S. Moor {SEAL} William P. Moor {SEAL}

. .

THE STATE OF OHIO, Summitt County, ss. Before me, a Notary Public in and for said County, personally appeared the above named Clara S. Moor and William P Moor her husband his wife, and acknowledged the signing and sealing of the above conveyance to be their voluntary act and deed; this 20" day of April A.D. 1900

Received for Record at 9 o'clock a.m. June 5" 1900 Recorded June 13" 1900 John Burkey Recorder. P. H. Hoffman Notary Public

No PICCALS, That has been a considered of the County of Sarah and an in consideration of the sum of the County of The mark of the County of The sum of the Sound of the County of The mark of the County of The mark of the County of The terms and State of Ohin it	anteolla multiple of 12 by 0 of 12 by 0 of 12 by 0	A hard and head burd said so that south that so that the second south south south south south so that
TESHIS,	uloaro and Forever Quit-Chilu Last in Struct of Mynicule and Struct of Mynicule Level P. A. A. A. Mynicule Level P. A. A. A. Mynicule	

54. Hund hith a free had and an the band him of low 15 host three built here had It had a mid to the frequence the south the offerent 53. Hund built here had the band of the of the partice that south the offerent 53. Hund had be of a band when the had be the south the south the band and a band of the band the teleph of the stand that a stand that the band had of a band and a band the band of the stand and the state are as the stand that the south and a band in a standal the band of the stand of the state are as the stand that the south and the state the ball star with a band of the state are as the stand that the state of the band.	CLANN. hundle and scales this 20° C	And Church S. Marry SBAL. b. D. Marry B. Marry SBAL	SBAL. SBAL.	SEALA	Andared and the Aris is and for add courty provedy
53. Thur bit the burles to fort and the term of term of the term of the term of the term of term o	In Cestimony Whereof, Loss have herewate set. (LANN)	RESERVE OF	KINI & Noffwar	o M. M. M. M.	0H10. Defore me, a country, ex. appeared the obove m

in the second

and an and a second

Holmes County Deeds, Volume 63:144, Recorder's Office, Millersburg, Ohio

THE STATE OF OHIO, append the above named Distance Distance on and for soil course present in a data on and for soil course present the above named Distance Distance Distance building Distance SWALL SEAL. SEAL. Ma Plance Se Marsh ... SRAL. L. I. Marris Q. Marris State and the second se In linge SEAL. All and Known have 2.0.0 P. M. W. Raman 1001 the colds, and coloured the signing and partice of the above conversions to be added a colour and deed. The control of all of the control of In Cestimony Whereof. Lost. have herewald set CLANN. hundb and scalb this 0 Recorded June 132 Robert 1990 descrised for Record at a ordered M. Januar S. 1900 Barry of the second Ø a. n. 1800 Elsin E. Maffuncus EXECUTED IN PRESENCE OF Q. M. Hellanous

Holmes County Deeds, Volume 63:144, Recorder's Office, Millersburg. Ohio

Stuble to Luginbuhl, Quitclaim Deed Holmes County, Ohio Deed Book Volume 63:145 Drawn 2 April 1900, Recorded 14 June 1900

Know all Men by these Presents, That Oscar P. Stuble and Ettie S. Stuble his wife, of the County of Isabella and State of Michigan in consideration of the sum of ninety one Dollars, in hand paid by Fredericks Luginbyhl of the County of Holmes and State of Ohio do hereby Remise, Release and Forever Quit-Claim unto the said Frederick Luginbyhl his heirs and assigns, forever, all their Title, Interest and Estate, legal and equitable in the following premises, with the appurtenances, situate in the County of Holmes and State of Ohio, and bounded and described as follows:

Being the East part of Military Lot No 33. 3' quarter Township 10 & Range 4 Commencing at the South East corner of Said Lot: thence West 93 perches 12 links to a post on the South line of Said Lot. Thence North 37 perches to a post: thence North 54° East one hundred perches to a post on the North line of Same Lot. Thence East 12 perches to the North East Corner of Same Lot: thence South one hundred perches to the place of beginning containing Forty one 97/100 acres be the Same more or less.

Also the West part of Lot No 32, commencing at the South West corner thence North 100 perches to the North West Corner of Sid Lot, thence North 70 1/2° East 33 perches & 12 links to a post: thence South 53 perches to a post on the South line of Lot No 32, thence West 25 perches to a post on the South line of Same Lot No 32, thence North 20 perches to a post: thence West 50 perches to a post. Thence South 20 perches to a post on the South line of Same lot No 32, thence West 43 perches to the place of beginning containing Fifty four acres more or less.

Also the South East part of Lot No 34 Commencing at the South East corner of Said Lot. Thence West 12 perches to a post on the South line: thence North 27 perches to a post. Thence North 73° East 12 perches to a post on the East line of Said Lot No 34, thence South 31 perches to the place of beginning containing two 17/100 acres more or less.

Also the South West part of Lot No 31. Commencing at the South West corner of Said Lot thence North 4 perches to a post on the West line of Same Lot No 31, thence South 68 1/4° East 11 perches & 17 links to a post on the South line of Same Lot 31, thence west 10 perches & 24 links to the place of beginning Containing fourteen hundredths of an acre more or less. The whole of the above described & hereby conveyed tracts of Land are estimated to contain Ninety Eight 28/100 acres of land be the Same more or less.

A Certain right of way on Lot No 32. (on 54 acre tract) as described in a deed from John Strahm Sr. to Peter Luginbyhl dated December 9" 1844. and Recorded in Millersburg in Vol 10 Page 397, is here[b]y & herein excepted.

In Testimony Whereof, they have hereunto set their hand and seal this 2<sup>nd</sup> day of April A. D. 1900

EXECUTED IN PRESENCE OF R Millman C. W. Sawyer

Oscar P. Struble (SEAL) Ettic S. Struble (SEAL) Michigan

THE STATE OF **OHIO**, Isabella County, ss Before me, a Reuben Millman Justice of the Peace, in and for said County, personally appeared the above named Oscar P. Struble and Ettie S. Struble his wife, and acknowledged the signing and sealing of the above conveyance to be their voluntary at and deed: this 2" day of April A. D. 1900

Received for Record at 9 o'clock A.M. June 5" 1900 Recorded June 14" 1900 John Burkey Recorder Reuben Millman Justice of the Peace In & for Isabella Co., Mig.

THOSE PRESENTS, That areas & Showle le Ettis S. Struble ... his wife, of the County of Os a kaling 11.620 minety Michigan. in consideration of the sum of L. M. A.A. Dollars. State of Of the County of Holmes and State of Okio do July in highed in hand paid by hereby Remise, Release and Forever Quit-Claim anto the said he and here Or. mar Title, Interest and Estate, legal and equitable, in the following premises, with the appartenances, situate in the County of O-hio , and bounded and described us follows: and State of Houses the later of the 12 3 querester 1 10 Le Court Sugar and M トゥット かんさえきみつきんかう 3 93 Bereast 13 -Alton Conspan There ash Balance June de Antos Also Also 3 2 A.A. Chuke 208 line of June Soft James Front 12 Trank Ca make Secure 0 perchas to the place of LEGERMANNE BURNESSAND SAND STOR . Line the show in 12. A.I 2 Bach No 32. CONMANDERPARATA ON 5 ÷ CONDAR OF 244401 ക്ഷപ്പി ۹, 1 res ŝ daa3. 32 COLLAND parts there & such 20 penetize to B 50 Reed Sour - Sof do 32, There light 49 Jun Las 8,31,3**1**,11,10,16 1.00 Reno touch crows amont de lins. Sot Jos 3 34 Commander enner a At FAC £λ. Leus 12 CLAA 1 CO & LES Lever marine Justice CASAA KANAAAAA 机总数数 ١o Leres or 224/1 Lu han

Holmes County Deeds, Volume 63:145, Recorder's Office, Millersburg, Ohio

The Calbert care the trees must on scires and to 34 1.1.1.1.1.1 en ester beenning ternlanning Justob Store is more on eres or In Sestimony Wherea april Same penches the or past cur the week perches + 17 line to the or part and the South EXECUTED IN PRESI perchast 231 miles to the place of beginning tourtaining for them hundred the ELL CLUIR MADE (M. Itra) hot the above described & hereby conversed backs of Sand me is himselfed Kondonin Joinedy Eight Too creas of Rend be The Secure alive as less, & Mellina (4) & endering wight of being un sol to 37. (an 34 cross hard) in described its control from John Sherhun & to Pille Swainhight duted Greansling 9" 18414, and Consider its Miller shing is bot 10, Parge 398 is herey & herein excepted. h. James **(**) •THE STATE OF Berbeller In Testimony Whereof, Mary have hereunto set Markin hand and seal this this some, and a knowledged the so ditis of doc or an around amil A. D. 1800 Carcan 81234 EXECUTED IN PRESENCE OF Reveived for Record at 9. o'cloc Entrie 872.44 Recorded SEd4\_ SE41 R Milliman SE46.  $SE \delta L$ 


Holmes County Deeds,

I won check & 200%

4

LA.

Holmes County Deeds, Volume 63:145, Recorder's Office, Millersburg, Ohio



The Past Lane

719 N. Buckeye St. v Wooster, OH 44691 330-264-2911 v cag@bright.net

**DATE:** June 29, 2003

REPORT TO: Loyd W. Luginbuel, PO Box 193, Prairie Grove, AK 72753

SUBJECT: Luginbuel Family of Holmes County, Ohio

**OBJECTIVE:** To find at what port the family arrived from Europe into the United States and to find what happened to Frederick Luginbuhl, Susanna Luginbuhl and William Luginbuhl

**REPOSITORIES:** Researcher's personal library; Holmes County Public Library; Wayne County Public Library.

LIMITATIONS: Approximately 13 hours research time.

# **RECORDS SEARCHED**

Researcher's personal library

*Winesburg Ohio Birth Records 1833 – 1897*; Compiled by Marguerite Dickinson 1955; Published 1993 by Holmes County Genealogical Society, PO Box 136, Millersburg, OH 44654.

Tuscarawas County, Ohio Marriages 1845 – 1863 Volume II from Books 4 and 5; Tuscarawas Co. Genealogical Society, Inc., PO Box 141, New Philadelphia, Ohio 44663, January 1981

Holmes County Library, Millersburg, OH

Marriage Records Holmes County, Ohio 1825-1865; Nellie Riley Raber

Index to Marriage Records, Vol. 1 1821 – 1841 (Microfilm)

Holmes County, Ohio Marriages up to 1854; Compiled by Mrs. Nellie M. Raber, Copied by Mrs. Richard H. Dickinson, 1954

Marriages Holmes County, Ohio 1825-1854; Compiled by Mrs. Macin Estill, Millersburg, Ohio

Holmes County Marriage Records 1854 – 1875; Copied in 1969 by Marguerite S. Dickinson

Ohio Wills and Estates to 1850: An Index; Carol Willsey Bell, CG, 4801 Mockingbird Ct. S., Columbus, OH 43229

Index of Holmes County Ohio Probate (Estates) Records (1852-1900) and the Master Index (Microfilm)

Cemetery Index, Holmes County, Ohio Cemetery Records 18-to 1900; Copied by Marguerite Dickinson and Richard H. Dickinson, Millersburg, Ohio

Wills of Holmes County, Ohio Recorded in Will Records A and I Period of September 22, 1825 – March 8, 1869; Compiled by Nellie M. Raber, Lakewood, Ohio

Winesburg Scrapbook; Donated by Winesburg Historical Society

Obituaries and Other Miscellaneous Information

Early Citizens of Holmes County, A Scrapbook

Miscellaneous Winesburg Church Records; Cemetery Records; Holmes County Wills; Genealogies and Census Records furnished by the Western Reserve Historical Society, Compiled by Marguerite S. Dickinson (Mrs. R.H.), 13354 Cedar Rd., Cleveland Hts, 18, Ohio; February 22, 1962

Commemorative Biographical Record of the Counties of Wayne and Holmes, Ohio, Chicago: J. H. Beers & Co. 1889

# **SUMMARY OF FINDINGS**

(See research notes for complete details)

Birth and death records were not required to be kept at a county level in Ohio until 1867. Before that they are difficult to find unless you are able to find them in a church or perhaps family Bibles. Marriage records were kept at a county level from the time a county was formed.

Because a book has been published on Winesburg Birth Records, a lot of earlier birth records are available to the public that ordinarily would not be.

It appears that the Luginbuhl's and variant spellings that were located in the Holmes County, Ohio area may all be related; however I have not been able to place some of them with the client's family.

# SUGGESTIONS FOR FURTHER RESEARCH

Death records, probate records and land records need to be searched in Holmes County.

If the Luginbuel family first settled in Stark County (Waynesburg), then Stark County records need to be checked for early land records, history etc.

Cheryl A. Abernathy

# **RESEARCH NOTES**

Winesburg, Ohio Birth Records 1833 – 1897

Page

5	Lugibuhl, Frederich son Christian & Magdalena (Franz) Lugibuhl B 4 Dec 1836 Bp 18 June 1837 Sponsor: Peter Lugibuhl, Anna Sterhuin (written in – Strahm)
7	Luginbuhl, Daniel, s Peter & Maria (Strahm) Luginbuhl B 20 Mch 1838 Bp 8 June 1838 Died 6 Nov 1845
	Luginbuhl, Elizabeth Dt Christian & Magdalnia (Jenny) Lugibuhl B 28 March 1838 Bp 8 June 1838
11	Lugibuhl, Jacob s Peter & Maria (Strahm) Lugibuhl B 17 March 1840 Bp 31 May 1840 died young Sponsor: Anna (Luginbuhl) Strahm
13	Lugibuhl, Rosina dt Peter & Maria (Strahm) Lugibuhl B 8 April 1841 Bp 27 June 1841
17	Lugibuhl, Josephine Caroline dt Peter & Maria (Strahm) Lugibuhl B 27 Augut 1842 Bp 18 Nov 1842 died young
19	Lugibuhl, Peter son Christian & Magdalena (Jenny) Lugibuhl B 1 March 1842 Bp 20 August 1843 Sponsors: Christian Schindler 2 – Nicolaus Ruchle 3 – Elizabeth Joss
24	Lugibuhl, Henrietta dt Peter & Maria (Strahm) Lugibuhl B 25 July 1845 Bp 26 October 1845 Sponsors: Peter & Anna Lugibuhl 3 – Margarete Stepper
30	Lugibuhl, Henrietta Sophia dt Peter & Maria (Strahm) Lugibuhl B 14 April 1848 Bp 12 May 1848 Sponsors: August Freidrich 2 – Anna Lugibuhl 3 – Christian Lugibuhl 4 – Susanna Wueherer
45	Ludrach, Gottfried son John & Catharine (Gehrig) Ludrich B 6 August 1852 Bp 21 November 1852

45 B 6 August 1852 Bp 21 November 1852 Sponsors: Christ Luginbuhl 2 – John Strahm 3 – Barbara Isely 4 – Rosina Kapfer Researcher's note: Either a family member or friend of family. Schippach, Johannes son Christian & Anna (Gehrig) Strippach B 6 October 1852 bp 21 November 1852 Sponcers: **Peter Luginbuhl** 2 – Christ Joss 3 – Anna Berger *Researcher's note: Either a family member or friend of family.* 

Mosimann, Caroline dt Franz & Christine (Bubi) Mosimann B 27 Feb 1858 Bp 27 June 1858

 63 Sponsors: Caroline Bohrer Caroline Kunzly Friedrich Luginbuhl 4 – Gottfried Eichenberger

Researcher's note: Either a family member or friend of family.

Peter, August Wilhelm Robert son Dr. Carl & Julie (Niedegger) Peter B 8 Feb 1859 Bp 10 April 1859

<sup>66</sup> Sponsors: Caroline Joss 2 – August Friedrich 3 – Rosian Luginbuhl 3 – Theodore Niedigger

Researcher's note: Either a family member or friend of family.

Joss, Maria Elizaabeth dt Johann Friedrich & Maria Hochstettler) Joss B 15 May 1862 Bp 28 April 1863

B 15 May 1802 Bp 28 April 1805
 Sponsors: Gottfried Blaser Christian Isely Louise (Cranz) Joss, 4 – Maria (Strahm)
 Luginbuhl

Researcher's note: Either a family member or friend of family.

Hofmann, Joseph Friedrich son Friedrich & Elizabeth (Hofmann) Hofmann

82 B 20 Dec 1864 Bp 18 June 1865

Sponsors: Friedrich Joss Jr. 2 – Friedrich Luginbuhl 3 – Sophia Sigrist Researcher's note: Either a family member or friend of family.

Frakhauser, Johann Christian son Samuel & Margaret Elise (Leymann) Frakhauser B 19 April 1868 Bp 10 Jan 1869

89 B 19 April 1808 Bp 10 Jan 1809
 89 Sponsors: Christian Frankhauser 2 – Christian Zurcher 3 – Rosetta Frankhauser 4 –
 Henrietta Lugenbuhl

Researcher's note: Either a family member or friend of family.

### Marriage Records Holmes County, Ohio 1825-1865

Page 370	Groom Lugenbill, Christian	Bride Ruchle, Magdalena	Date September 28, 1835	J.P. / M.G. Henry Assire, JP
	Hurd, Gotleib	Luginbill, Anna	April 25, 1851	Daniel Cranz, M.G.
371	Davis, Michael	Lukebiel,	April 20, 1841	Daniel Cranz,

Catharine M.G. Researcher's note: Not sure if or how this Lukebiel is related to the client's family

Lukenbill, John	Welty, Elizabeth	May 10, 1850	J. G. Zahner,
	·		M.G.

Holmes County Marriage Records 1854 – 1875

158 German, Peter Luekenbuhl, Mary Nov 28, 1871 Rev H. Kahrs Researcher's note: Not sure if or how this Luekenbuhl is related to the client's family

Amstutz, Jacob J.	Lugenbill, Henrietta, Miss	Sept 28, 1871	Rev. H. Kahrs
Lugenbirn, Gotleib	Daniels, Mary	Feb 27, 1872	David Jones, Esq.

Researcher's note: Not sure if or how this Lugenbirn is related to the client's family – spelling is close, so may not be related.

Marriages Holmes County Ohio 1825 - 1854

189	Hurd, Gottlieb	Luginbill, Ann	25 April 1851	Daniel Cranz, Minister
	Luginbill, Christian	Ruchte, Magdalena	28 Sept 1835	Henry Assire, J.P.

Holmes County, Ohio Marriages up to 1854

196	Lookebill, Yost	Nuszbaum, Anna	12 Oct 1832	David Shearer,
				M.G.

Researcher's note: Not sure if or how this Lookebill is related to the client's family

199	Hurd, Gottlieb	Luginbill, Ann	25 April 1851	Daniel Cranz, M.G.
	Luginbill, Christian	Ruchte, Magdalena	28 Sept 1835	Henry Assire, J.P.

Marriage Records of Holmes County, Ohio Records 1875 to 1895

Nothing found

Tuscarawas County, Ohio Marriages 1845 – 1863, p. 104

Luginbuhl, Frederick – Susanna Amstutz 17 Dec 1859 6 (Daniel Cranz – M.G.) 258-8684 (p. 258-return 8684)

Holmes County, Ohio Probate Court Marriages - Microfilm

Vol. 1 p. 131 – Yost Lookebill to Anna Nuszbaum

The State of Ohio Holmes County

I David Shearer a Licensed Minister of the Gospel of the High Dutch Reformed Church do hereby certify that by virtue of a License from the Clerk of Holmes County I Joined together in the holy state of Matrimony Yost Lookebill and Anna Nuszbaum on the 12 day of October. Given under my hand and seal the 15<sup>th</sup> day of October 1832.

David Shearer

Recorded Oct 15. 1832

Researcher's note: Not sure if or how this Lookebill is related to the client's family (Copy attached)

Vol. 1 p. 223 – Christian Lugenbill to Magdalena Ruchte

This is to certify that on the 28<sup>th</sup> day of September A.D. 1835 Christianne Lugenbill of German township and Magdalena Ruchte of the same township were legally joined in marriage by me a Justice of the peace in and for the county of Holmes. Given under my hand this 28 day of November 1835.

Henry Assire J.P.

Recorded November 28 A.D. 1835 (Copy attached)

Vol. 2 p. 131 – Michael Davis to Catharine Lukebiel

I do hereby certify that on the 20<sup>th</sup> day of Apr 1861 by virtue of a license from the Clerk of the Court of Com. Pleas of Holmes County, Michael Davis &Catharine Lukebiel were legally joined in marriage by me Daniel Cranz, M of the G.

Recorded July 23<sup>rd</sup> AD 1861

Researcher's note: Not sure if or how this Lukebiel is related to the client's family (Copy attached)

Vol. 3 p. 9 – John Lukenbill & Elizabeth Welty 1850 1852 May 7 May 13th The State of Ohio Holmes County I hereby certify that on this 10<sup>th</sup> day of May AD 1850 I joined in marriage John Lukenbill & Ann Elizabeth Welty J G Zahner, M.G. (Copy attached)

Vol. 3 p. 36 – Gotleib Hurd & Ann Luginbill 1851 1851 April 23d May 5 No 34 The State of Ohio Holmes County I hereby certify that on the 25<sup>th</sup> day of April 1851 I joined in Marriage Gottlieb Hert & Anna Luginbuhl Daniel Cranz, Minister of the Gospel (Copy attached) Vol. 5 p. 158 Granted Sept 24 A.D. 1871 Marriage License was this day granted to Jacob F Umsted and Henrietta Lugenbill (signed) Thomas Armor Probate Judge Affidavit State of Ohio, Holmed County, SS: Personally came Jacob F Unistell applying for License for himself to be Married to Henrietta Lugenbille who being sworn, says that he, the said Jacob F Umsted is over the age of twenty-one years, and is unmarried, that the said Henrietta Lugenbille is over the age of eighteen years, and is unmarried, resides in Holmes County, and that they are not nearer akin than first cousin, and he knows of no legal impediment to said marriage (signed) Jacob F Umsted Sworn to and subscribed before me, this 24 day of Sept A.D. 181 (signed) Thomas Armor Probate Judge Return State of Ohio, Holmes County, ss. I certify, that on the 28<sup>th</sup> day of Sept A.D. 1871 Jacob F Umsted and Henrietta Lugenbill were legally joined in marriage by me, a Minister of the Gospel. (signed)H Kahrs no. 3222 (Copy attached) Vol. 5 p 174 Granted Nov 22 A.D. 1871 Marriage License was this day granted to Peter German and Mary Lukenbill (signed) Thomas Armor Probate Judge Affidavit Blank Return State of Ohio, Holmes County, ss. I certify, that on the 28<sup>th</sup> day of November A.D. 1871 Peter German and Mary Lukenbill were legally joined in marriage by me, a Minister of the Gospel. (signed)H Kahrs no. 3269 Researcher's note: Not sure if or how this Lukenbill is related to the client's family (Copy attached)

Vol. 5 p. 194 Granted Feb 27 A.D. 1872 Marriage License was this day granted to Godlib Lugenbim and Mary Daniels (signed) Thomas Armor Probate Judge Affidavit Blank Return State of Ohio, Holmes County, ss. I certify, that on the 27<sup>th</sup> day of February A.D. 1872 Godleb Lugenbim and Mary Dannels were legally joined in marriage by me, a Justice of the peace. (signed) Daniel Jones no. 3330 Researcher's note: Not sure if or how this Lugenbim is related to the client's family, spelling is close. (Copy attached)

Cemetery Index p. 243 - Trail Swiss Cemetery – Walnut Creek Twp. Lugenbuehl, David b. 1797 d Apr 2 1860 63 yrs Lubenbuehl, Peter d Jan 2, 1878 75 yrs) OB ) dt Rosann d 1869 31 yrs

p. 258 – West Lawn Cemetery Winesburg Paint Twp. Luginbuehl, Frederick b. Jan 30, 1836 ?
Wife Susan Olmstead b. June 10, 1838 d. June 28, 1915

Obituaries Abstracted from Holmes County Ohio Papers in Farmer Hub Office p. 49 Luginbuehl, Peter of Paint Twp. d. Jan 2, 1878 75 yrs b. Bern Canton Switz Aug 30, 1802 to America 1833 Walnut Creek Trail Cem.

Wills of Holmes County, Ohio Nothing

Winesburg Scrapbook Nothing

Obituaries and Other Miscellaneous Information Nothing

Early Citizens of Holmes County: A Scrapbook p. 36 - 37 "Land Owners in 1825" Paint Twp. Christian Lugenbuhl 200 (acres) \$500 (value) Chattel Taxpayers Christian Lugenbuhl 2 (Horses) 8 (Cattle) \$144 (Value)

Researcher's note: If the family did not come to America until c 1829, then this particular Christian Lugenbuhl is not the same family. If this is the same family, then Christian came ahead of his father and brothers.

p. 54

"Thirty-five Years Ago List of Marriage Licenses taken from the Records of 1871" SEPTEMBER 28. Jacob F. Umstead, Henrietta Lugenbuhl NOVEMBER 28. Peter Garman, Mary Lugenbuhl (Copy attached)

Miscellaneous Winesburg Church Records; Cemetery Records; Holmes County Wills; Genealogies and Census Records furnished by the Western Reserve Historical Society p. 50

LUGINBUHL, Peter b. 1805 m Maria Strahm B June 30. 1806 Groshochstett Bern Switz d Jan. 12, 1893 86 yrs Ch.Rec.

- 1 Peter b 1827
- 2 Christian b 1831
- 3 Caroline b 1832
- 4 Maria b Sept. 27, 1833
- 5 Frederick b 1836 m Susan Olmstead.
- 6 Daniel b Mch 20, 1838 d Nov. 1845.
- 7 Jacob b Mch 17, 1840 d young.

Researcher's note: Information conflicts with other information as to Peter's birth year.

p. 51

LUGINBUHL Peter w Maria Stram Cont'

- 8 Rosina b April 8, 1841 d 1869 31 yrs.
- 9 Josephine Caroline b Aug. 27, 1842 d young.
- 10 Henrietta b July 25, 1845 (not in 1850C.)
- 11 Henrietta Sophia b. April 14, 1848 m Jacob Amstutz

LUGINBUHL, Ann m Gottlieg Hurd Apr. 25, 1851 Rev. Cranz.

LUGIBUHL, Christian w Magdelena (Franz or Ruchte) Sept 28, 1835

- 1 Frederick b Dec. 4, 1836
- 2 Elizabeth b Mch 28, 1838
- 3 Peter b Mch 1, 1842

Lugenbuchel, John of Oberthal arrived in Walnut Creek Sept. 1832 Came with Nicholas Joss.

Researcher's note: Not sure if or how this Lugenbuchel is related to the client's family. (Copy attached.)

Commemorative Biographical Record of the Counties of Wayne and Holmes, Ohio p. 71-72

Samuel Saurer...In 1849 he married Miss Gertrude Cooper of Sugar Creek Township, Wayne County, and by this union there are four children, viz.:...Josephine, now Mrs. John Lugenguhl, of Dalton, Ohio;...

Researcher's note: I'm not sure this belongs to the same family of Luginbuhls that are found in Holmes County. (Copy attached)

### Family Group

	Anna WYSS (1737-
16 May 1794	Canton Bern.
00 4 1772	Barbara LUDI
	Canton Bern. Canton Bern.
27 May 1004	Andreas LUDI (1750- )
Children	
LUGINBUHL	
09 Feb 1814	Canton Bern.
ian LUGINBUHL	
28 Sep 1835	Magdalena (Jenny) FRANZ; OH.
	Magdalena RUCHTE <sup>1,2</sup>
	Frederich LUGINBUHL, Winesburg, OH. <sup>3,2</sup>
	Elizabeth LUGINBUHL, Winesburg, OH <sup>4,2</sup>
01 Mar 1842	Peter LUGINBUHL; Winesburg, OH. <sup>5,2</sup>
LUGINBUHL	
30 Aug 1802	Canton Bern.
10 Feb 1824	Maria STRAHM (1806-1893), daughter of Christian STRAHM and Maria MAUER;
18 Nov 1824	Nydegg Kirche, Bern.
	John Thomas LUGINBUHL; Bern. Peter LUGINBUHL <sup>6</sup>
24 Jan 1830	Anna LUGINBUHL; Canton Bern.
	Christian LUGINBUHL
	Maria LUGINBUHL <sup>6</sup>
	Frederick LUGINBUHL; Ohio. <sup>7</sup>
cir 1837	Susanna LUGINBUHL, Winesburg, Ohio.
20 Mar 1838	Daniel LUGINBUHL; Winesburg, OH. 4.6
17 Mar 1840	Jacob LUGINBUHL; Winesburg, Ohio.8,6
08 Apr 1841	Rosina LUGINBUHL; Winesburg, OH. <sup>9,2</sup>
27 Aug 1842	Josephine Caroline LUGINBUHL; Winesburg, Ohio. <sup>10,2</sup>
25 Jul 1845	Henrietta LUGINBUHL; Winesburg, Ohio. <sup>11,2</sup>
	Henrietta Sophia LUGINBUHL, Winesburg, Ohio. <sup>12,2</sup>
cır 1851	William LUGINBUHL; Winesburg, Ohio.
nes LUGINBUHL	Canton Bern.
	22 Aug 1773 27 May 1804 Children LUGINBUHL 09 Feb 1814 ian LUGINBUHL 28 Sep 1835 28 Sep 1835 04 Dec 1836 28 Mar 1838 01 Mar 1842 LUGINBUHL 30 Aug 1802 10 Feb 1824 18 Nov 1824 10 May 1827 24 Jan 1830 28 Mar 1832 27 Sep 1833 30 Jan 1836 cir1837 20 Mar 1838 17 Mar 1840 08 Apr 1841 27 Aug 1842 25 Jul 1845 14 Apr 1848 cir1851

Page 2

\_\_\_\_\_

### Family Group

Subject* Marriage* Death* Father* Mother*	16 May 1794 19 Mar 1826 Peter LUGINBUHL	Peter LUGINBUHL Barbara LUDI (1773-1804); Canton Bern. Canton Bern. (1735-1799) Anna WYSS (1737-)	
Marriage*	aft 1804	Canton Bern.	
Spouse* Birth* Father* Mother*	05 Mar 1786	Elisabeth SCHLOSSER Canton Bern.	
No Children			

Prepared by: Cheryl A. Abernathy 719 N. Buckeye St. Wooster, OH 44691 cag@bright.net

#### Endnotes

1. Marriages Holmes County, Ohio Probate Court: Vol 1 p 223, Holmes County Library, 3102 Glen Dr, Millersburg, OH 44654. Hereinafter cited as Holmes Co. Probate Court.

2. Marguerite S. Dickinson (Mrs. R. H.), compiler, Miscellaneous Winesburg Church Records; Cemetery Records; Holmes County Wills; Genealogies and Census Records furnished by the Western Reserve Historical Society (13354 Cedar Rd, Cleveland Heights, 18, Ohio: n.pub., February 22, 1962), p. 51. Hereinafter cited as Holmes County Records.

3. Marguerite Dickinson, compiler, *Winesburg Ohio Birth Records 1833-1897* (PO Box 136, Millersburg, OH 44654: Holmes County Genealogical Society, 1993), p. 5. Hereinafter cited as *Winesburg OH Birth Records*.

4. Marguerite Dickinson, Winesburg OH Birth Records, p. 7.

5. Marguerite Dickinson, Winesburg OH Birth Records, p. 19.

6. Marguerite S. Dickinson (Mrs. R. H.), Holmes County Records, p. 50.

7. Marguerite Dickinson & Richard H. Dickinson, compiler, Holmes County Ohio Cemetery Records 18-- to 19-- (Millersburg, OH: n.pub.), p. 258. Hereinafter cited as Holmes Co OH Cemetery Records.

8. Marguerite Dickinson, Winesburg OH Birth Records, p. 11.

9. Marguerite Dickinson, Winesburg OH Birth Records, p. 13.

10. Marguerite Dickinson, Winesburg OH Birth Records, p. 17.

11. Marguerite Dickinson, Winesburg OH Birth Records, p. 24.

12. Marguerite Dickinson, Winesburg OH Birth Records, p. 30.

Page 1

\_\_\_\_

-----

### Family Group

Subject* Birth* Father* Mother*	30 Aug 1802	Peter LUGINBUHL Canton Bern. Peter LUGINBUHL (1765-1826) Barbara LUDI (1773-1804)
Marriage*	10 Feb 1824	Nydegg Kirche, Bern.
Spouse* Birth* Death* Burial* Father* Mother*	30 Jun 1806 12 Jan 1893 aft 12 Jan 1893	Maria STRAHM Groshochstett. <sup>1</sup> Walnut Creek Twp, OH. Christian STRAHM Maria MAUER
Four	teen Children	
?/M John Birth* Marriage* Death* Burial*	Thomas LUGINBUHL 18 Nov 1824 10 May 1850 29 Jun 1897	Bern. Elizabeth WELTY; OH. <sup>2</sup> Speiser Precinct, Nebraska. Speiser Precinct, Nebraska.
?/M Pete Birth* Marriage* Death* Burial*	r LUGINBUHL 10 May 1827 24 Jul 1855 09 Dec 1899 aft 09 Dec 1899	<sup>3</sup> Elizabeth REID; DeKalb, MO. Dutch Mills, AR. Dutch Mills, AR.
?/F Anna Marriage* Death*	a LUGINBUHL 25 Apr 1851 bef 1893	Gotleib HURD; OH. <sup>4,5</sup> Ohio.
?/M Chri Birth* Marriage* Death* Burial*	stian LUGINBUHL 28 Mar 1832 20 Nov 1869 21 Apr 1910 22 Apr 1910	Juretta MYERS; TX. Denton, TX. Denton, TX.
?/F Mari Birth* Death* Burial*	a LUGINBUHL 27 Sep 1833 20 Oct 1833 aft 20 Oct 1833	3 Walnut Creek Twp, OH.
?/M Fred Birth* Marriage* Death* Marriage*	erick LUGINBUHL 30 Jan 1836 17 Dec 1859 aft 1878 	Ohio. <sup>6</sup> Susanna AMSTUTZ; Ohio. <sup>7</sup> Susan OLMSTEAD (1838-1915) <sup>3</sup>

Page	2
------	---

?/M Birth* Death*Daniel LUGINBUHL 20 Mar 1838 06 Nov 1845Winesburg, OH. <sup>8,3</sup> Ohio. <sup>8,3</sup> Walnut Creek Twp, OH.?/M Birth* Death* aft 06 Nov 1845Jacob LUGINBUHL Winesburg, Ohio. <sup>9,3</sup> aft 31 May 1840Winesburg, Ohio. <sup>9,3</sup> OH.?/M Birth* Death* aft 31 May 1840Winesburg, Ohio. <sup>9,3</sup> OH.?/F Burial*Rosina LUGINBUHL aft 27 Jun 1841 Death* aft 27 Jun 1841 Walnut Creek Twp, OH.?/F Birth* Disephine Caroline LUGINBUHL Birth* aft 19 Nov 1842 Death*Winesburg, Ohio. <sup>12,3</sup> S.11?/F Death*Josephine Caroline LUGINBUHL 12,3?/F Burial* Burial* aft 19 Nov 1842 Burial* aft 25 Jul 1845 Burial* aft 26 Oct 1845 Burial* aft 28 Sep 1871 Burial* aft 28 Sep 1871 Burial* beath*	Susar th* ath*	nna LUGINBUHL cir1837 bef1878	Winesburg, Ohio.
Death*         O6 Nov 1845         Ohio. <sup>8,3</sup> Burial*         aft 06 Nov 1845         Walnut Creek Twp, OH.           ?/M         Jacob LUGINBUHL         Birth*         17 Mar 1840           Birth*         17 Mar 1840         Winesburg, Ohio. <sup>9,3</sup> Death*         aft 31 May 1840         OH.           Burial*         aft 31 May 1840         Walnut Creek Twp, OH.           ?/F         Rosina LUGINBUHL         Winesburg, OH. <sup>10,5</sup> Burial*         aft 27 Jun 1841         Winesburg, OH.           Death*			
Burial*     aft 06 Nov 1845     Walnut Creek Twp, OH.       ?/M     Jacob LUGINBUHL     I7 Mar 1840     Winesburg, Ohio. <sup>9,3</sup> Death*     aft 31 May 1840     OH.       Burial*     aft 31 May 1840     OH.       Burial*     aft 31 May 1840     Walnut Creek Twp, OH.       ?/F     Rosina LUGINBUHL     Winesburg, OH. <sup>10,5</sup> Burial*     aft 27 Jun 1841     Winesburg, OH.       ?/F     Josephine Caroline LUGINBUHL     Walnut Creek Twp, OH.       ?/F     Josephine Caroline LUGINBUHL     Winesburg, Ohio. <sup>12,3</sup> Burial*     aft 19 Nov 1842     Winesburg, Ohio. <sup>12,3</sup> Burial*     aft 19 Nov 1842     Walnut Creek Twp, OH.       ?/F     Henrietta LUGINBUHL     Uinesburg, Ohio. <sup>12,3</sup> Burial*     aft 26 Oct 1842     Winesburg, Ohio. <sup>13,5</sup> Death*			Winesburg, UH. 45
Birth*       17 Mar 1840       Winesburg, Ohio. <sup>9,3</sup> Death*       aft 31 May 1840       OH.         Burial*       aft 31 May 1840       OH.         Walnut Creek Twp, OH.			
Birth*       17 Mar 1840       Winesburg, Ohio. <sup>9,3</sup> Death*       aft 31 May 1840       OH.         Burial*       aft 31 May 1840       OH.         Walnut Creek Twp, OH.	f Iacob		<u> </u>
Death*       aft 31 May 1840       OH.         Burial*       aft 31 May 1840       Walnut Creek Twp, OH.         ?/F       Rosina LUGINBUHL       Winesburg, OH. <sup>10,5</sup> Burial*       aft 27 Jun 1841       Walnut Creek Twp, OH.         Death*			Winesburg Ohio <sup>9,3</sup>
Burial*       aft 31 May 1840       Walnut Creek Twp, OH.         ?/F       Rosina LUGINBUHL       Winesburg, OH. <sup>10,5</sup> Burial*       aft 27 Jun 1841       Walnet Creek Twp, OH.         Death*			
Birth*       08 Apr 1841       Winesburg, OH. <sup>10,5</sup> Burial*       aft 27 Jun 1841       Walnt Creek Twp, OH.         Death*	ial*		Walnut Creek Twp, OH.
Birth*       08 Apr 1841       Winesburg, OH. <sup>10,5</sup> Burial*       aft 27 Jun 1841       Walnt Creek Twp, OH.         Death*	Rosir	na LUGINBUHL	
Burial*       aft 27 Jun 1841       Walnt Creek Twp, OH.         Death*			Winesburg, OH. <sup>10,5</sup>
?/F       Josephine Caroline LUGINBUHL         Birth*       27 Aug 1842       Winesburg, Ohio. <sup>12,5</sup> Burial*       aft 19 Nov 1842       Walnut Creek Twp, OH.         Death*		aft 27 Jun 1841	Walnt Creek Twp, OH.
Birth*       27 Aug 1842       Winesburg, Ohio. <sup>12,5</sup> Burial*       aft 19 Nov 1842       Walnut Creek Twp, OH.         Death*	ıth*	1869	5,11
Burial*       aft 19 Nov 1842       Walnut Creek Twp, OH.         Death*	Josep		UHL
Death*     12,3       ?/F     Henrietta LUGINBUHL       Birth*     25 Jul 1845       Winesburg, Ohio. <sup>13,5</sup> Death*     26 Oct 1845       Burial*     aft 26 Oct 1845       Walnt Creek Twp, OH.       ?/F     Henrietta Sophia LUGINBUHL       Birth*     14 Apr 1848       Winesburg, Ohio. <sup>14,5</sup> Marriage*     28 Sep 1871       Jacob UMSTED; Ohio. <sup>5,15</sup>		27 Aug 1842	Winesburg, Ohio. <sup>12,5</sup>
Birth*       25 Jul 1845       Winesburg, Ohio. <sup>13,5</sup> Death*       26 Oct 1845       Walnt Creek Twp, OH.         Burial*       aft 26 Oct 1845       Walnt Creek Twp, OH.         ?/F       Henrietta Sophia LUGINBUHL       Birth*       14 Apr 1848       Winesburg, Ohio. <sup>14,5</sup> Marriage*       28 Sep 1871       Jacob UMSTED; Ohio. <sup>5,15</sup> Death*       aft 28 Sep 1871		aft 19 Nov 1842	Walnut Creek Twp, OH. 12,5
Birth*       25 Jul 1845       Winesburg, Ohio. <sup>13,5</sup> Death*       26 Oct 1845       Walnt Creek Twp, OH.         Burial*       aft 26 Oct 1845       Walnt Creek Twp, OH.         ?/F       Henrietta Sophia LUGINBUHL       Birth*       14 Apr 1848       Winesburg, Ohio. <sup>14,5</sup> Marriage*       28 Sep 1871       Jacob UMSTED; Ohio. <sup>5,15</sup> Death*       aft 28 Sep 1871	Henri	ietta LUGINBUHL	
Burial*       aft 26 Oct 1845       Walnt Creek Twp, OH.         ?/F       Henrietta Sophia LUGINBUHL         Birth*       14 Apr 1848       Winesburg, Ohio. <sup>14,5</sup> Marriage*       28 Sep 1871       Jacob UMSTED; Ohio. <sup>5,15</sup> Death*       aft 28 Sep 1871			Winesburg, Ohio. <sup>13,5</sup>
<ul> <li>?/F Henrietta Sophia LUGINBUHL</li> <li>Birth* 14 Apr 1848 Winesburg, Ohio.<sup>14,5</sup></li> <li>Marriage* 28 Sep 1871 Jacob UMSTED; Ohio.<sup>5,15</sup></li> <li>Death* aft 28 Sep 1871</li> </ul>			
Birth*         14 Apr 1848         Winesburg, Ohio. <sup>14,5</sup> Marriage*         28 Sep 1871         Jacob UMSTED; Ohio. <sup>5,15</sup> Death*         aft 28 Sep 1871	ıal≭	aft 26 Oct 1845	Walnt Creek Twp, OH.
Birth*         14 Apr 1848         Winesburg, Ohio. <sup>14,5</sup> Marriage*         28 Sep 1871         Jacob UMSTED; Ohio. <sup>5,15</sup> Death*         aft 28 Sep 1871	Henri	ietta Sophia LUGINBU	HL
Death* aft 28 Sep 1871	th*	14 Apr 1848	Winesburg, Ohio. <sup>14,5</sup>
	rriage*		Jacob UMSTED; Ohio. <sup>5,15</sup>
Burrar att 28 Sep 18/1 Walnut Creek 1wp, OH.			Welast Corel Trace OII
	181.	aft 28 Sep 18/1	wainut Creek Twp, OH.
?/M William LUGINBUHL			
Birth* cir 1851 Winesburg, Ohio.		cir 1851	Winesburg, Ohio.
Death* bef 1878	ith <sup>≠</sup>	bef 1878	

Prepared by: Cheryl A. Abernathy 719 N. Buckeye St. Wooster, OH 44691 cag@bright.net

#### Endnotes

1. Marguerite S. Dickinson (Mrs. R. H.), compiler, Miscellaneous Winesburg Church Records; Cemetery Records; Holmes County Wills; Genealogies and Census Records furnished by the Western Reserve Historical Society (13354 Cedar Rd, Cleveland Heights, 18, Ohio: n.pub., February 22, 1962), p. 50 - Ch.Rec. Hereinafter cited as Holmes County Records.

2. Marriages Holmes County, Ohio Probate Court: Vol 3 p 9, Holmes County Library, 3102 Glen Dr, Millersburg, OH 44654. Hereinafter cited as Holmes Co. Probate Court.

3. Marguerite S. Dickinson (Mrs. R. H.), Holmes County Records, p. 50.

4. Holmes Co. Probate Court: Vol 3 p 36 No 34.

5. Marguerite S. Dickinson (Mrs. R. H.), Holmes County Records, p. 51.

6. Marguerite Dickinson & Richard H. Dickinson, compiler, Holmes County Ohio Cemetery Records 18- to 19-- (Millersburg, OH: n.pub.), p. 258. Hereinafter cited as Holmes Co OH Cemetery Records.

7. Tuscarawas Co. Genealogical Society, compiler, *Tuscarawas County, Ohio Marriages 1845 - 1863* Volume II from Books 4 and 5 (PO Box 141, New Philadelpia, Ohio 44663: Tuscarawas Co. Genealogical Society, January 1981), p 104. Hereinafter cited as *Tuscarawas Co Marr 1845-1863*.

8. Marguerite Dickinson, compiler, *Winesburg Ohio Birth Records 1833-1897* (PO Box 136, Millersburg, OH 44654: Holmes County Genealogical Society, 1993), p. 7. Hereinafter cited as *Winesburg OH Birth Records*.

9. Marguerite Dickinson, Winesburg OH Birth Records, p. 11.

10. Marguerite Dickinson, Winesburg OH Birth Records, p. 13.


11. Marguerite Dickinson & Richard H. Dickinson, Holmes Co OH Cemetery Records, p. 243.


12. Marguerite Dickinson, Winesburg OH Birth Records, p. 17.


13. Marguerite Dickinson, Winesburg OH Birth Records, p. 24.


14. Marguerite Dickinson, Winesburg OH Birth Records, p. 30.


15. Holmes Co. Probate Court: Vol. 5 p 158.



















Marriage Reends

This book was complied from the Winesburg Church Records; Cemetery Records; Nolmes County Wills; Geneologies and Cansus Records furnished by the Western Reserve Historical Society.

I appreciate the help of the late Miss Hose Limpwho read, corrected and added much to my records; Mrs. Toward Sepp and others who added material. This book is Leing placed in the Vestern Reserve Historical Society and Colmes County Sisterical Society, I would appreciate and corrections or additions.

> Marguerite G. Dickinson (Mrs.R.H.) 13354 Cedar Rd. Cleveland Hts, 12, Ohio

February 22, 1962.

HOLMES COUNTY LIBRARY 10 W. JACKSON STREET MILLERSDUKG, CHIO 44654

-----

LEYMAN Rudolph b 1836 w Catherine Aufderheide Cont' 4-Dorothea Louise b July 25, 1872 d Oct. 12, 1948 76 yr. 5-Leonore Regine Caroline b Dec. 14, 1873 m John Hager. 6-Maria Sophia b Oct.24, 1875 m Adolph Hoerger 7-Emilie Eliza b April 13, 1881 m John Garver 8-Louisa Henrietta b Mch 31,1884 d Aug.30.1884. 9-Karl Hermann b Sept. 6,1885 m Wilhelmine F.Hasseman b April 23, 1885. 4-Elisa b 1843 June 7, a Samuel Fankhauser. 5-Regina Marg. b Mch 20. 1846 a Hermann R.Crothause, 6-Henry b April 24, 1348 d Mch 29, 1396 m Sarah Mayforth b April 24, 1852 d Mcb 27, 1868, He m(2)Elizabeth Scheurer. 1-Anna Alvine Oct. 26, 1873 d June 1, 1875. 2-Samuel b Jan. 12, 1875 d June 1, 1875 3-Emanuel b Mch 26, 1876 4-Jonss b Sept. 20, 1880 5-Sarah Malinda b Mch 28, 1888 (mother died) 6-Valter Daniel b Mch 3, 1392 7-Frederick Wilhelm b Mch 12, 1850 d och 1873 22 yrs LIGHT. Matilda a Taw C.Deetz 1843 Rev. Collorado. Lillich. George m Mary Clutchbrancher July 24, 1856 Rev. Cranz. LIMBRICH (Lembrick) Peter a Sophia Imael May 4, 1854 Rev. Cranz Limbrich Elizabeth m Michael Immel. Mch 6, 1649. Hev. Cranz. LIMP, John Martin & Sophia Fankhauser b Mch 11, 1845.d Aug 1887. 1-Lucia Mertrude b April 20, 1873 & 1874 Woodship C. 2-Rosette Louise b Oct. 14, 1374 d 1956. 3-Same Auguste b May 30, 1875 d 1923. 4-John Blann Limp b May 6, 1833 Res. Claveland, C. LINCOLN, Caleb b 1790 d 1851 m (1) Polly Hance who d 1841 He m (2) Eliza VanSteenburg Shurer b May 28, 1810 West Indies d Jan. 27, 1892 81 yrs Ch. Rec. m Dec. 15, 1845. 1-Elizabeth Gincoln b Mch 30, 1832 a Charles Vorwerk 2-John b 1836 y3-Caleb b 1833. LISER, Joseph w Maria Eckorn 1-Joseph b Aug. 20, 1848. LINT, Eliza a George Low Jan. 19, 1837 LOWER. Johann H m Fredericks Soh Apr. 25. 1872 Ch. Sec. 1-Maria b Aug. 19, 1973 New Carlisle. UJFTI. John w Magdalena (Ratz) 1-Varia Vargaret b July 4, 1853 LUCINGHL, Peter b 1305 m Maria Strahm & June 30. 1806 Groshochstett Bern Switz d Jan. 12, 1893 86 yrs Ch. Sec. 1-Peter b 1827 2-Christian b 1831 3-Caroline b 1832 4-Maria b Sept. 27, 1833 5-Prederick b 1836 m Lusan Clmstead. 5-Daniel b Mch 20, 1838 à Nov. 1345. 7-Jacob b Meh 17, 1840 d young.


LUGINBUHL Peter w Maria Strahm Cont<sup>\*</sup> S-Rosina b April 8, 1841 d 1869 31 yrs. 9-Josephine Caroline b Aug. 27, 1842 d young. 10-Henrietta b July 25, 1845 (not in 1850 C.) 11-Henrietta Sophis b April 14, 1848 m Jacob Amstutz. LUGINBUHL, Ann m Gottlieb Hurd Apr. 25, 1851 Rev. Cranz. LUGINBUHL, Christian w Magdalena (Franz or Ruchte)Sept 28. 1835 1-Frederick b Dec. 4, 1836 2-Elizabeth b Met 28, 1838 3-Feter b Mch 1, 1842

LOUCKS, Peter 30 Anna 29 He Carpenter b Pa. 1850 C. Children: Catherine 6-John F 4- Abraham 2 Henry 50 b Gr.

LUZE, George 1864-1949 (Father killed in Civil war) w Sadie 1862-1949 Lulu M. 1898-1920 Lester ?

LUTHY, Peter w Anna Kirkofer b Kay 25, 1824 Signider Switz d Jan. 31, 1875 Urichsville.0. 51 yra Che was dt Peter & Elizabeth (Manzerman) Mirchofer Ch. Rec. 1-William Cottfried b Dec. 29, 1858 d Feb. 20, 1860.

CUBENBUCHEL, John of Oberthal arrived in Malnut Creek Sept. 1832 Came with Nicholas Joss.



the organization of Holmes county. Patent to Moses Dustin for lots 20, 22 and 23, 100 nores each, in 1st quarter Tp. 9, range 8, is signed by President Jefferson, dated June 15, 1503. This land is in the valley of Paint creek and includes the well known Robert Johnson tract. Mr. Johnson bought this land of the Dustin heirs in 1820 and moved to it the same spring. The Johnsons still own and occupy this land.

Capt. Wm. Berry laid his warrant on lots 11, 12 and 13, in the first quarter of Tp. 9, range 8, patent dated July 8, 1808. Same year Berry sold this to

Jacob Beck and Wm. Slator. Slator willed the land to his son David, who in May, 1825, sold it to S. S. Henry, Mh lersburg. Later Henry sold same to Ebenezer Bigham, Simpson and other, who improved it. This land in former years was well known as the Bigham, Rogers and Levi Uhl farms and is situated at the cross roads between Millersburg and Nashville.

Capt. Benj. Rice laid his warrant on lots 16, 17 and 18 in same quarter Tp. and west of but adoining the last named truct. Rice died before the deed was made and the patent was is, and to Eleanor Lockerly as the legal heir, dated May 9, 1818, for the entire tract of 300 acres. This land after being sold several times, became the Whittin, H. Johnson and S. Davenport farms. Though early located, neither this nor the Berry tract was improved until after the organization of Holmes county.

Lieut. James Barnet laid his warrants on lots 7 and S in the 3d quarter of Tp. 9, range 8, of 100 acres each. Date of patent 1808, signed by Thos. Jefferson. James Barnet conveyed this tract to Andrew Mackey, Sr., by deed dated April 12, 1 1814. Later Andrew Mackey conveyed, the west half of lot 8 to James Mackey. The other half is now owned by R. M. Mackey.

Patent to Thos. M. Thompson assignee of the soldier, for lot 31 in 1st quarter of Tp. 9, range 8, signed by President Jefferson, is dated Dec. 14, 1808. He conveyed this land to Thomas Kerr of Washington county, Pa., by deed dated June 30, 1824. Same summer Mr. Kerr moved his family to and commenced in proving it. Sharel Karr was born

36

3. d to L'out, it ger E. (101, 10 b), it is in the 31 quarter Pp. 9, range.
3. Hill sold this laud to Wen. Stanberry on John J. Brace of Licking county, Nev. 17, 1814. Stanberry and Brace sold same to John Williams of Licking county Sept. 6, 1817, and in the spring of the next year moved here with his family.

Patent to Henry Northup, assignee of Private Benj. Reynolds for lot 3, in 3d quarter Tp. 9, range 8, is dated Dec. 15, 1820. Same year Northup conveyed this lot to Thomas B. Bird, who immediately commenced its improvement. This land has been owned and occupied since its purchase, by father, son Martin Bird, and grandson, L. B. Bird, present owner.

Patent to Thomas M. Thompson, assignee, for lot 30, in 1st quarter of Tp. 9 in range 9, is dated Dec. 14, 1808. Mr. Thompson, then living at Newark, O. sold and conveyed this let to Win. Corn of Washington county, Pa., June 13, 1824.The same summer Mr. Corn moved his family to this land. The first improvements in this vicinity were made here, under a 10-year lease of Thompson to Thomas Frazier in 1810. <sup>f</sup>Mr. Frazier remained in possession of the land until its sale to Mr. Corn. After crecting suitable buildings, Mr. Corn applied for and obtained a license to keep a tavern. His was the first public house kept in the western part of Holmes county. Mrs. Elizabeth Corn. quite an elderly lady, is now living on this land. And it was here that Grandmother Perdue died a few years ago at the advanced age of 99 years.

Patent to Silvestor Minor, a private soldier, is dated Dec. 26, 1816, for lot 17, in the 3d quarter of Tp. 9, range 8. This lot changed ownership several times before being improved. The sales were Miner to Robert Marshall, Marshall to Robt. Depew, and Depsw to Joseph Hereland who improved it.

# LAND OWNERS IN 1825.

Commencing with Berlin Tp. the List is Completed.

Commencing with Berlin Tp. we take up the resident land owners of 1825 as given last week and complete the list. Together with these are appended some of the chattle taxpayers.

BERLIN. Owner, Acres, Value, George Rind, 200 \$ 900 Jacob Forney, 203 457 Joel & Frederick Hail, 209

đ

	I r	· ,				
						. 10
lota THU	1 1		105 210 160 420		The Articles and the Mile	
IDE IS	<b>r</b>	Jacob Miller Yost Miller	160 440 168 378	~	Leane Gilmore	
muty and the second sec	$\mathbf{I} \in \mathcal{A}$	Peter Nowels	900 500 110 \$30	l. ,	John Hall	
Brite		John Nowels	200 400 500 825	)	Benjamin Hostetler 200	
10KINT WB		Geo, Ramage	160 # 400 320 680	<b>=</b> '	Henry Herold 190 850 Christopher Herold 320 610	
h Fig. 108	12 A A	Christian Stutzman	160 400 200 350		Balis Jennings 160 860 Joseph Jarvis 160 850	
bill in the second s		John Swigert	200 400 160 400		Henry Low, 160 860 Adam Low 160 860	
100 00 00 00 00 00 00 00 00 00 00 00 00		Andrew Troyet	160 400 200 425		Robert Lisle	1 T.
in Sa Sd	W Sy-	Philip Weldy	160 820 200 350	1.	Andrew Mumaw 160 \$20 Ellas Malone 200 284	
15, 15, 15, 15, 16, 16, 16, 16, 16, 16, 16, 16, 16, 16	<b>接</b> 的公	The Christian 10005	089 1298 320 800	1	Henry Miller	
interv		Chattle Taxp	ayers.		James McClintock 160 \$20 William McIntire 160 \$30	
lung	<b>9</b>	Owner. Ho Christopher Barr	rses. Cattle. Value	p	Adam Myers	
in ite		Geo. Bungert	2 1 85 2 1 88	•	Reuben Pfouts 160	
Bird		Christian Hostetler	2 1 88 8 5 160		John Richards 160 • 160 Frederick Shoup 160 \$20	
vner ag-		Moses Hoagland Jacob Korns Wm. McGarvey	8 7 186 2 7 96		Jesse Ward 100 150 William Woods 160 200	
Pp. 9	<b>译</b> 思。	James Nowels Jacob Rohrer	2 2 96 4 3 181	• ·	John Woods 160 , 360 Chattel Taxpayers.	
Mr. B. C		James Shipley	9 2 96 2 8 104		Owner. Horses. Cattle. Value.	
		Geo. Saddoriu Joseph Troyer Andrew Troyer	4 7 216 5 8 264		John Bays 2 6 \$ 128 John Clum	3
Corn	<b>教</b> 員。	WALNUTCR	EEK.	;	Jacob Dowell B 8 141 John Fryster 2 93	
Dorn 0 18, 0	G0.950		cres. Value. 160 \$ 360	x	Christopher Herold 8 5 160 Joseph Jarvis 8 8 143	
first and a		<b>N</b> <i>L</i> Christian Fry	166 425 260 2064		Isaac Kilmer	
Word Word		Joseph Hostetler	248 - 870 344 784	40	Abner Mumaw	
0 of 20 of 30 T			160 . 860	1	Abner Ramage	
1810. po n of		1 . O Christian Hershberger.	258 429	j	Robert Thornburg 2 1 88 SALTOREEK.	;
iorn interes of 100 to 10 P	Ŷ	Frederick Holdman Jacob Mishler	160 400 240 726		Owner, Acres. Value,	
Mr. 200 11. 200	200	John Miller	120 1240 160 1240 840 419		Geo. & J. Armstrong. 160 \$ 320 Joseph Armstrong 160 460	
enes 200 - 100 - 5 - 5	$\mathcal{X} = [1]$	Moses Miller	184 500 496 951		Robert Armstrong 160 480 William Anderson 520 720	
pab 600 500 500 500	9	David Miller	480 1310 160 475	-	John Boyer	
ort of 000 ort 000 ort 000 ort		Jacob Mast	320' 880 825 650		Geo. Boon 160 300 Geo. & Ed. Cotton 315 733	
orri, 500 m. 500 3 on 6000 m. 500			203 288 186 805		John Castor, Sr 188 490 George Castor 160 360	
and- 000 di 100/		John Shrock Sr	160 280 160 400		Thos. & McD. Castor 160 400 Lawrence Crow 160 820	1
0 at 100 1700 0		David Shrock	160 280 140 240	. <b>N</b>	John Ewing 100 250 Thos. Fowler 160 300	
ate 700 1	8	Jacob Troyer	402 795 125 262		Wm.Gurwell 104 156 Sam'l Gilbreath 160 880	
ate 700 a - 000 F - 000 - 17, 000 - 17, 000 - 000 - 000		Samuel Weaber Christian Yoder	320 - 800	••	Jos. Guthrie	
his 000, his		Chattel Taxp	ayers,	. М Г.	Richard Haley 320 800 John Sedgwick Haley 261 525 Peter & John Hyle 160 366	
mes 1000 10 000 100 100		Owner, Hor Moses Beechy	ses. Cattle. Value.	I.	Wm & Dan'l Hoy 320 920	
'ere 1,000 are 1,000 1 to 1,600 are 1,000	AS ST	Abraham Gurver Solumon Hostetler	4 9 252 S 4 144	.F.,	James Johnson 160 480 Jacob Kaufman 200 850	
aph 1,000 4 to 1,600 -		Joseph Hostetler Christian Hersbberger	<b>3 2</b> 136 <b>3 7</b> 176	. I	Robt. Knox 109 250 James Kilgore 160 - 320 Gabriel Moorg 160	
000		Jacob Kemp Yost Miller	8 8 184 9 7 176	t. C	Jas. & John Moore 217 440	
		David Miller Jacob Mast	8 Ś 184 8 6 160		John McClure 160 860	
5. 5.	KS I	Paul Stutzman	4 6 168 8 12 216	۲.	Thomas Officer         104         \$12           George Painter         160         380           John Painter         850         700	<b>)</b>
		Jonas Stutzman	208 2 1 10 160	•	Jonathan Philips 190 440 James Robinett 160	
the List the List		Michael Troyer Jacob Troyer	4 8 184- 4 8 224		George Robinett 160 880 Archibald Ross 160 440	$\mathcal{C}$
	4	- , Christian Yoder	8 6 168 4 8 224	1	Amor Robins 160 440 James Robinson 160 419	
	1 18 A	PAINT. 5 Owner. A		•	Frederick Swinehart 100 200	1
ve take		John Ax	160 \$ 200		Jacob Snyder	
825 as 125 as		Henry Bidler Thomas Bays	360 240		Daniel Stophlet	
ie list. in list		inn Bidler	160 . 360 100 . 290		Wm. Thornburg 100 200 Gabriel Waymer 200 450	
d some	<b>1</b> 87	John Bays	160 820 160 240	,	John Wolgamot 160	
	<b>0</b> 323-3	John Clum	200 300 160 560	ľ	Owner. Horses. Cattle. Value	
Value. Value. 2		David Dunn	160 860 186 237	F .	Jos. Armstrong 8	
100 157 300		John Freed	60 820 160 820 170 80		Geo. Armstrong	
	WAY!	Jacob Freed (7. j. 2	170 810 51 - 1 - 1 - 1 - 1 - 1 - 1 - 1 - 1 - 1 -	\$ 13	Jos, Buckmaster, Kars, 2 7, 2 8, 199	1.4.5
		中心不能是不不能是一个不能	新开开的新新	-47.E.	Jacob Rev. 21 (1997) (1997) (1997)	H Starley
				2.0		

Landa Luo. Lacology Long, Caroline Weaver 21. Robert Spinser, desparet La Kanayer George Carpenter, Busania, Horsh 21. 27. Adam Shooney, Margaret Henry John Lenocker, Mary Ann Gathrie 23. Lewis Gift, Margaret Roldenbach 27. J. aigh B. Smith, Rosella Purdy 23.27. Joshua Spearanta, Catharine Starn 23. Lewis Starner, Lodemia Glasgow Edward G. Chambers, Marriot Mo 27. Duncan McDonald, Flora Starks 23 Goorge Ralston, Charlotte Carnahan Langhlin 28. Frederick Jones, Elmira Wholf Charles H. Huston, Catharine A. Til-21. John Cline, Catharine Jackson 25. ton Alexander Bell, Catharine Harris Philip Miller, Francis Lint 26. 26. John Market, Carolino Kolor SEPTEMBER. William Gonser, Elizabeth Edlinger Josoph Rodge, Nancy Hall S. 27. Gottlieb Neiderhauser, Mary Shelbe Shaffer Lee, Sarah E. Emmons 8. 27. Peter Garman, Mary Lugenbuhl 8. Nicholas Jaberg, Elizabeth Ashbaugh 28. Wm. M. Roed, Mary M. Buzzard John Cockley, Catharine Childs 30. ő. Andrew Andregg, Susan Brown Isaac L. Parsons, Mary Kiner 7. 30 10. John W. Fox, Margaret E. Miley DECEMBER. Moses A. Hofgland, Harriet I. Hall Gottlieb Shank, Amelia Werstein 12. 7. Esop T. Johnson, Catharine Knopp 14. Wm. Adams, Ann M. Robison 12. 19 Jamos M. Bucklew, Floretts Wright Goorge Pure, Sarah White 16. 13. D. W. Platner, Sarah E. McClaren Harvey Purdy, Elsedora Freshwater 16. 14. Andrew I. Neal, Haldie Teelan 21. Goorge W. Knox, Nancy J. Hill 17. Robert H. Luthy, Sarah E. Esterday 26. Harrison Brown, Tobitha A. Free 20. Wm. T. Thome, Elizabeth C. Royer Jacob F. Umstend, Henrietta Lugen-25. 21. Samuel Hall, Amanda Syler hahl 21 Spencer Fowls, Sarah E. Henderson 28. Henry Scarr, Elizabeth Snyder 21. Henry Shuman, Charlotte Smith Albin M. Winsper, Margaret V. Sim-28. 24. 30. Jacob Manchester, Martha Relsey mons Moses Moore, Sarah Scott 25. остовка, Riley A. Achemire, Ruth A. Phillip Eli W. Hocyer, Francis E. Hall 1. 28. David Parks, Sophrona Bell George H. Kister, Amelia M. Essel 1. 28Peter J. Feigert, Caroline Beckhold burn 3. David Mizer, Caroline Smith 28. William Conn, Louisa Dawson . John Castor, Louisa S. Gleitzman Andrew Eckert, Christeau Rowe 28. James Kirkendall, Flora Sellers Enos Phrcell, Rachel M. Harrison 28. Harry Bitner, Martha Harris 2 20 New Bank for Millersburg 8, Philip Weaver, Lucy Harris A number of business, professional Robert Cowell, Elizabeth Arnold men and farmers of Millersburg and Joseph McDowell, Jemima Phillips Charles B. Dickey, Lettie McCartney Holmes county, recently filed papers Daniel D. Troyer, Susan Olinger 22 of incorporation for the establishment Hezekiah Hider, Nancy Campbell 26. David Jameson, Minerva E. Hall of a new banking institution in this Joshua Moreland, Margaret A. Mcplace which will be open for basiness in Conkey a short time. It will be known as "The John R. Murray, Lucy L. McClelland Farmers and Mcrehants Bank Company" 28. Alex U. Eseman, Uretta J. Smith Lemuel Clark, Elmina Bricker and the incorporators are among our 29. 29. Daniel Mast, Barbara Kaser best business men. The capital stock NOVEMBER. is \$30,000, divided into six hundred Wm, Dix, Margaret Heffelfinger 1. shares of \$50 each and the stock has all 2 Wm. S. Porter, Margaret Emmons been taken. The stockholders are: Samuel Collier, Julia A. Castor 2 Z. T. Duer ٩. Aristide Bresson, Mary A. Simon Daniel M. Miller Charles P. Dally, Margaret A. Cook C. J. Fisher John Lemmon John Edgar, Ann Sandles G. B. Helmuth A.A.Uhl Thomas T. Johnson, Harriet Miller M G. Mackey 6. F. F. Smith J. M. Miller Albert Wiggins, Hester Geer 7 James A. Uhl George M. Sparks, Harriet F. Morgan W. Stilwell W. F. Gaiver Isnue Wyant, Elizabeth Crile 9. W, A. Miller Oscar Korns 14. John Burton, Rhoda Fisher D. M. Bilderback J. C. Geib Rezin D. Mathewson, Arabella Mc-16. M. A. Honus L J. Bahler Conkey. F. Knapp L.A. Schlupe Andrew McFarland, Eliza A. Hider 16. A. J. Miller B. C. Fisher John Stutzman, Catharine Arnold 16. Joseph Gindlesberger Julius Heinig 16. Samuel Anderson, Elizabeth Duncan B. F. Hook. A.G. Schmidt At a goot prof the lodd allers hold Tuesday ovening a board of the direc-18. Christian Dellenbach, Catharine Browney tors, consisting of the following, were elected: D. M. Miller, Z. T. Duer, C. J. Fisher, F. F. Smith, James A. Uhl, B. F. Hook, L. J. Bahler, F. Knapp and John Lemmon. The board of directors organized by electing the following officers: President-James A. Uhl. Vice President-F. F. Smith. Secretary O. J. Fisher Treasurof Daniel M. Mille

ndance.

**Grand** total

533 137

313 73

.87 165


149

146

151

-31

ince.



#### WAYNE COUNTY.

Firestone is one of the respected citizens of Chester Township, and has served a number of years as justice of the peace, although he has no aspirations for political honors. He has been a faithful servant for his fellow-townsmen, who regard him with the esteem he justly merits. He was married in 1878 to Miss Alice Mc-Fadden, daughter of William McFadden, of Chester Township. To them have been born two children, John A. and Luther Z. Mr. and Mrs. Firestone are members of the Lutheran Church. In politics he affiliates with the Democratic party.

leat i

ars di

-

for 1

1 .....

de

of the

y-the

rject e

ENRY BAUM, one of the successful practical farmers of Wayne Township, is a native of Berks County, Penn., where he was born in 1823. Heistheson of Daniel and Elizabeth (Van Reed ) Baum, who were the parents of nine children, eight of whom are living. Daniel Baum was a farmer in Berks County, and later in life engaged in merchandising. He was pronounced an honest and upright man by all who knew him. Henry Baum was educated in the public schools of his native county, and has followed the vocation of a farmer ever since he left his father's home. In 1846 he was married to Elizabeth Zacharias, daughter of Daniel Zacharias, of Pennsylvania. Nine children have been born to Mr. and Mrs. Baum, as follows: Mandilla, William, Daniel, Charles (deceased), Henry, Maberry (deceased), Emma, Kate and Mary Sarah.

Mr. Henry Baum came to Wayne County in 1863, with his wife and family, and bought 160 acres of land in Wayne Township. He has since made several additional purchases, and now owns 179 acres of land. He once owned the farm now occupied by the Children's Home of Wayne County, which he sold to the county commissioners. Mr. Baum has been successful in business affairs, and is now the owner of as fine and comfortable a home as any farmer in Wayne Township. He is a member of the Reformed Church, and in politics is a Democrat. He possesses the esteem and cordial goodwill of all who know him.

S AMUEL SAURER was born in Switzerland, September 27, 1825, son of John and Elizabeth (Plucks) Saurer, who immigrated to America in 1828, being sixty days on the ocean. From New York they went to Cleveland, Ohio, and from there by wagon to Wayne County, where they located on a farm in

71

./0


Sugar Creek Township, and there lived the remainder of their days. Samuel Saurer, the subject of this biographical memoir, was reared on this homestead, and was early put to hard work. His education was conducted in German, and he was unable to read or write English. In 1868 he purchased his present fine farm at Moscow, on the State road, where he has since resided. In 1849 he married Miss Gertrude Cooper, of Sugar Creek Township, Wavne County, and by this union there are four children, viz.: John, in Orrville, Ohio, married to Mary Graber; Josephine, now Mrs. John Lugenbuhl, of Dalton, Ohio; Ella, now Mrs. George Shultz, also of Dalton, and Minnie, now Mrs. Melvin Bechtel, of Orrville, Ohio. Mrs. Saurer died April 10, 1889. Mr. Saurer and family are members of the Orrville German Reformed Church; politically he is a Democrat.

LBERT McFADDEN was born about three miles east of Wooster, Wayne Co., Ohio, December 3, 1817. In the old log school-house, and by the old-fashioned tallow dips, his rudimentary education was received, and of such a primitive nature was it that he never saw the inside of a grammar or geography until he was seventeen years of age. As Mr. Albert McFadden quaintly ex himself, he was "born in a log rocked in a sugar trough, clad in woolsey, and schooled in the old log house." He was brought up ent farm life, and at the age of twe began for himself on the old home

WAYNE COUNTY.

When twenty-six he took to hims partner in the person of Sarah Ne only daughter of Jonas and El (Sumner) Notestine, of Canaan ship, Wavne Co., Ohio, and to the have been born three children, Mary and Laura, the latter no Newton P. Garrettson, of Topel About 1865 Mr. McFadden mov the city of Wooster with his fa order to have his daughters e there, and after four years they : to the farm. In the spring of purchased his present pleasant ho Wooster, having retired from act and here in the bosom of his family he has since dwelt. Mr. den's success in life is due entire assiduous application to work and energy. When a young man  $h\epsilon$ so closely that, in spite of the n stacles he encountered in his  $\epsilon$ obtain a good education, he made competent to fill the position of teacher. He was Wayne Coun responding secretary of the Of tennial Celebration, a position

72



The Past Lane

January 23, 2005

Mr Loyd W. Luginbuel PO Box 193 Prairie Grove, AK 72753

Dear Loyd:

Enclosed is your latest request for information on the Luginbuhl Family. This portion focused mainly on land records. Death records were not required in Ohio until 1867, so many of those records of your earlier ancestors are not available.

The Holmes County Genealogical Society has a small library in Nashville, OH. The items include many original documents that have been filmed by the courts and are no longer needed as well as books and genealogies that have been donated by people with Holmes County ancestors. One of these donations is a "book" on the Luginbuhl family, namely Peter Luginbuhl, Sr and Maria Strahm.


I've enclosed the introduction and the family group sheet for Peter and Maria. I have no idea whether the address listed is still good or not. You may want to contact them for any information that they may have.

It has been a pleasure doing research for you. If you have any questions regarding the report, please feel free to contact me, either in writing, by phone - 330-264-2911 or email – pastlane@bright.net.

If I can be of further assistance in your research, please let me know.

Sincerely,

Cheryl A. Abernathy



The Past Lane

DATE: January 23, 2005

REPORT TO: Loyd Luginbuel

SUBJECT: Luginbuhl Family

BACKGROUND: Further research on the Peter and Maria Stram Luginbuhl family

#### **OBJECTIVES:**

- 1. Search for any death records that may be found
- 2. Search deed / land records

**REPOSITORIES:** Holmes County Genealogical Society Library, Nashville, OH Holmes County Library, Millersburg, OH

### LIMITATIONS: None at this time

**ANALYSIS:** Because of the timeframe for deaths, not many were to be found. Ohio did not require deaths to be recorded until 1867.

There were many deeds to be found in the indexes. This researcher pulled and copied ones that seemed to be relevant to the family mainly those between family members. The Lugenbuhl and Strahm names are recorded in these deeds, several of which deal with the sawmill that the family owned and operated.

In a deed dated 4 May 1842, Christian Strahm and Ann his wife, Peter Lugenbuhl and John Strahm are named heirs at law of Christian Strahm, late of Holmes County Ohio Deceased and Mary Strahm widow of the said Christian Strahm...

#### **RECORDS SEARCHED**

Holmes County, Ohio Deed Indexes - from the beginning to1924, Roll D-7, D-8, Vol. 3 p. A thru 702 to Vol. 4 p. 1 thru 718 Roll D-13; D-14, Vol. 9 p. 1 thru 593 to Vol. 10 p. 1 thru 533 Roll D-17, D-18, Vol. 13 p. 84 thru 668 to Vol. 14 p. 1 thru 556 Microfilm at the Holmes County Library

"Obituaries Abstracted from Holmes County, Ohio Papers in Farmer Hub Office, Millersburg Library, Holmes County Historical Society, Western Reserve Historical Society to 1895", by Marguerite Dickinson

*"Wills of Holmes County Ohio 1825 – 1869 Recorded in Will Records A and I Period of September 22, 1825 – March 8, 1869", copied by Nellie M. Raber, Lakewood, OH* 

"Holmes County Ohio Cemetery Records 18-- to 19--", copied by Marguerite Dickinson and Richard H. Dickinson, Millersburg, Ohio Typed in 1970.

"Obituaries and Other Miscellaneous Information" Notebook

*Obituaries Indexed from Holmes County Farmer Hub for years 1879, 1880, 1881, 1882, 1883, 1884, 1885 1887, 1918, 1919* 

Holmes County, Ohio Probate Records Index (Estates) 1852 to 1900, Aug 1996 Excluding Guardianships and Wills (Microfilm)

#### **CENSUS RECORDS**

1883 Quadrennial Enumeration - Paint Township, Holmes County, Ohio

1899 Quadrennial Enumeration Book, Prairie and Paint Townships, Holmes County, Filed June of 1899, L. G. Barton Clerk

#### **RESEARCH NOTES**

"Obituaries Abstracted from Holmes County, Ohio Papers..." p. 49 – Luginbuehl, Peter of Paint Twp. d. Jan 2, 1878 – 75 yr b. Bern Canton Switz Aug 30, 1800 to America 1833, Walnut Creek Trail Cem.

"Wills of Holmes County Ohio 1825 - 1869 ... " - Nothing

"Holmes County Ohio Cemetery Records 18-- to 19--" p. 258 – West Lawn Cemetery, Paint Twp. Holmes Co., Ohio Lugenbuehl Frederick b. Jan 30 1836 ////?? Wife Susan Olmstead b. June 10, 1838 d. Jun 28, 1915

p. 243 – Trail Swiss Cemetery Walnut Creek Twp., Holmes Co., Ohio Luginbuehl David b. 1797 d. Apr 2, 1860 63 yrs. Peter d. Jan 2, 1878 75 yr )OB) dt Rosann d. 1869 31 yr

"Obituaries and Other Miscellaneous Information" - Nothing

Obituaries Indexed from Holmes County Farmer Hub - Nothing

Holmes County, Ohio Probate Records Index (Estates) 1852 to 1900 039/2051055 1852-1900 HC Probate #885-#941 #984 Executors Bond Know all Men by these Presents, That we Frederick Luginbuhl of the County of Holmes and State of Ohio are held and firmly bound unto the said State of Ohio ...Sealed with our seals and dated this 12<sup>th</sup> day of March A.D. 1878 The conditions of the above obligation are such that whereas in and by the last Will and Testament of Peter Luginbul late of Holmes county, deceased, the above bound Frederick Luginbuhl...

Copy attached

Holmes County Ohio Deeds A listing of the deeds found in the index is attached.

Christian Lugenbuhl to John Lugebuhl – 12<sup>th</sup> day of August 1833 See attached copy and transcript

Christian Strahm to Peter Lugenbuhl – 4 May 1843 See attached copy and transcript

John Strahm to Peter Luginbuhl – 9 Dec 1844 See attached copy and transcript

Peter Luginbuhl to John Strahm – 9 December 1844 See attached copy and transcript

Peter Lookenbuhl to Christian Strahm – 4 May 1842 See attached copy and transcript

Christian Luginbuhl to Christian Strahm – 2 Oct 1848 See attached copy and transcript

1883 Quadrennial Enumeration - Lugenbuehl, Frederick

1988 Quadrennial Enumeration Prairie Twp. Ludniel, John w Farmer no Freeholder PO – Holmesville

Paint Twp. Lugenbihl, Fred w yes Freeholder PO - Trail

## Property of ROLMASION OSWEALORY

#### Christmas Eve, 1996

The following book was compiled by my husband, Michael Glen Voirin, and myself as a Christmas gift to my mother, Shirley Sharon Luginbyhl Murphy, and my maternal aunt, Beverly Ann Luginbyhl Snyder. We are all interested in Genealogy and Family History so Michael and I thought it would be a fun and educational project .... as well as a neat gift for two loved ones who are impossible to shop for!!

Of course, a "book" on Family History is always considered " a work in progress", but we hope that you'll find this one to be at least fairly complete! Michael and I have enjoyed our correspondence with so many of our various family members - some of them whom we'd never met! We also enjoyed the opportunity to visit with many of them over the telephone .... and meeting even others in person for the first time!! We have a wonderfully diverse and interesting family, and we'd most especially like to thank the following family members for their contributions:

- \* Fran Simpson Abelson of Sanger, TX
- \* Regina Luginbyhl Bruner of Hurst, TX
- Anne White Luginbyhl of Alexandria, VA
- \* Carl Christian (Cark) Luginbyhl of Bethany, OK
- \* Robert Ivan (Hig) Luginbyhl of Borger, TX
- \* Waymond Clarence Luginbyhl of Mill Creek, OK
- \* Bonnie Parrish McKee of Ft. Worth, TX
- \* Stephen Eldon (Steve) Marshall of Laredo, TX
- Patricia Adelle (Pat) Caywood Peterson of Hampton, GA

Again, THANK YOU to EVERYONE who took the time to supply information - including photographs! - for our Family Pages as well as addresses and / or phone numbers for our Luginbyhl Family Directory. We'd also like to thank Mom and Aunt Bev for giving us the idea to compile this book ... and for unwittingly providing us with photographs to use, as well!

Please contact us if you find any additions or corrections that should be made:

Michael and Michelle (Murphy) Voirin 217 Circleview Drive South Hurst, TX 76054 (817) 268-3994 E - Mail Address: Ifbs49b@prodigy.com

	. I	
Born: Septe Married: Febru Died: Janua Father: Peter Mother: Barb	ary 2, 1878 Luginbuhl	in: Grosshochstetten, Canton Bern, Switzerland in: Nydegg Kirche (Nydeck Church) in Bern, Switzerland in: Trail, Holmes County, OH (Faith Christian Fellowship Cemetery)
Wife: Mari	ia Strahm	
Born: Junc Died: Janu Father: Chris Mother: Mari	4, 1806 ary 12, 1893 stian Strahm	in: Obertol (Moosacker Farm), Canton Bern, Switzerland in: Trail, Holmes County, OH
CHILDREN		
Name: J Born: M Married: I Died: J	ohannes Thomas Lugin November 28, 1824 December 23, 1844 June 29, 1897 Elizabeth Wilte	buhl in: Canton Bern, Switzerland in: Ohio in: Richardson County, Nebraska (Four Mile Cemetery, Humboldi, Richardson Ct, NE
Born: M Married: A Died: L	Peter Luginbuld, Jr. May 10, 1827 Abt 1855 December 9, 1899 Elizabeth Reid	in: Canton Bern, Switzerland in: St. Joseph, MO in: Dutch Mills, Washington County, AR
	Anna Luginbuld une 24, 1830	in: Canton Bern, Switzerland in: in:
Born: M Married: M Died: A	Christian Luginbyhl March 28, 1832 November 20, 1832 April 21, 1910 archa Myers	in: Bern, Canton Bern, Switzerland In. Denion County, TX in: Denion County, TX
Born: S Married.	Maria Luginbuhl September 27, 1833 June 28, 1915	in: Holmes County, OM m: in:
Born: J Married: Died: J	rederick Luginbuhl anuary 30, 1836 une 28, 1915 bisan Oloutead	in: Holmes County, OH in: ur: Holmes County, OH (West Lawn Counciery, Winesburg, Paint Township, OH)
Born: Married:	Daniel Luginbuhl March 20, 1838 November 6, 1845	in. Hohues County, OH in. in:
Name: J	acob Luginbuhl Aarch 17, 1840 840	in: Holmes County, OH in: in:


Name:	Rosina Luginbuhl	
	April 8, 1843 i	in: Holmes County, OH
Married:		in:
Died:		in:
	·	
Spouse:		
Name:	Josephine Caroline Luginbui	
Born:	August 27, 1842 i	in: Holmes County, OH
Married:		IA:
Died:		in:
Spouse:		
	Henrietta Luginbuhl	
Nature.	LL 25 1945	in: Holmes County, OH
		in:
Married:		
-	Bef 1848	in: Holmes County, OH
Spouse:		
Name:	Hearietta Sophia Luginbuhl	
	April 14, 1848	in: Holmes County, OH
Married:		III.
Died:		in:
Spouse:	Jacob Anstutz	
Name:		<u></u> ,
Born:		in:
Married:		in:
Died:		in:
Spouse:		
Name:		
Born:		in:
Married:		ìn:
Died:		in:
Spouse:		
Name:		
Born:		
Married:		
Died:		in:
Spouse:		
Name:		
Born:		in:
Married:		in:
Died		ìn:
Spouse:		
		······································
Name:		i
Born: Magning		in:
Married:		în: in:
Died:		in:
Spouse:		
Name:		
Born:		in:
Married:		în:
Died		in:
Spouse		
Name		
		in.
Born		
Married		<b>in</b> :
Dicd		in:
Spouse		
Name		
Born		in the second
Married		<u>În</u>
Died		in:
Spouse		

1852-1900 039/2051055 1852-HC Probate #885- #941

EXECUTORS BOND.

Linow all Men by these Presents, That we Fudenck Luginbrink

of the County of Holmes and State of Ohio, are held and firmly bound unto the said State of Ohio, in the sum of MW HUUUU - Dollars, to be paid to the said State of Ohio, for which payment well and truly to be made, we do hereby jointly and severally bind ourselves, our heirs, executors and administrators. Sealed with our seals and dated this  $M^*$ day of MW = A. D. 1845

The conditions of the above obligation are such that whereas in and by the last Will and Testament of <u>Litter in the second second</u>, deceased, the above bound <u>Futterek sequenties</u>

by the Testator Multiplication appointed Executive of said Will; and whereas said Will was this day duly admitted to probate by the Court of Probate of said county of Holmes, and Letters Testamentary granted accordingly. Now, therefore, if the said Thildner Multiplication

shall make and return to the Court, on oath, within three months, a true inventory f all the Moneys, Goods, Chattles, Rights and Credits of the Testator, which are by law to be administered and which shall have come to <u>possession</u> or knowledge, and also, if required by the Court, an inventory of the Real Estate of the deceased, and shall adminter according to law, and to the Will of the said Testator all his goods, chattles, rights and credits, and the proceeds of all his Real Estate that may be sold for the payment of his debts or legacies, which shall at any time come into the possession of the Executive or to the possession of any other person for <u>ww</u> and shall render upon oath a just and true account of <u>w</u> administration within eighteen months, and at any other time when required by the Court or the law; then this obligation shall be void, otherwise to remain in full force and virtue in law.

Signed in Presence of

Fredrick Ligienbild & My Jong G. Gerben &

# 894

Lughinbuhl (and variants) Deeds from "General Index to Deeds - Holmes County, Ohio"

Surname	Given	To/From	· - (- )			# Acres	# of Lot	Description	S		T	R	Date
General Index to		lmes Cour	nty, Ohio Book #1 From			i to 1850 p.	53-A						
Lugebuhl	John	from	Luganbughl, Christian	3		31		fractional		3	14	11	1833
Lugnabuhl	С.	from	Shutt, George		169			Mortgage					1837
Lughenbuhl	C.	from	Shull, Frederick	1		170		NE pt					1824
Lughenbuhl	<b>C</b> .	from	Shoup, Frederick	1		31		pt frac		3 .	14	11	1824
Lugebuhl	Christian	to	Baspinger, Samuel	2	397	19 3/4		pt frac		3 1	14	11	1830
Lugebuhl	Christian	to	Lugebuhl, John	3	69	31		fractional		3 ′	14	11	1833
Lughenbuhl	Christian	to	Lackty, Peter	5	48	15		pt E 1/2 NE	1	4	9	4	1838
Lughenbuhl	Christian	to	Shutt, George	7	607			Receipt					1841
Lughenbuhl	Christian	to	Shutt, George	4	202	254		fractional		3			1837
Lugenbugh	Christian	to	Ozenbarger, Christian	15	272	40		S pt W1/2 NW		5	9	4	1848
Lughenbuhl	Christian	to	Gochenour, Michael	14	258	65		SE pt E1/2 NE	1	4	9	4	1848
Lughenbuhl	Christian	to	Strahm, Christian	14	362	55		N pt N1/2 NW		5	9	4	1848
Lugenbuhl	Peter etai	to	Strahm, Christian	14	361	61	3	3 NW pt		3 ′	10	4	1842
Lugenbuhl	Peter	from	Strahm, Christian	10	386	391/2	3	3 pt		3 ´	10	4	1842
Lugenbuhi	Peter	from	Strahm, John	10	397	93 1/2 33	3 32	SE pt and SW pt		3 1	10	4	1844
Lugenbuhl	Peter	to	Holser, Charles	13	356		3	2 pt		3 1	10	4	1843
General Index to	Deeds - Hol	lmes Cour	nty, Ohio Book #2 From	1850	- 186	6 p. 117-G							
Luginbehl	Frederick	from	Msty, John		505	20		WalnutCreek Twp		3	9	4	
General Index to	Deeds - Hol	lmes Cour	nty, Ohio Book #2 From	1850	- 186	6 p. 120-M							
Lugenbuhl	John	to	Lugenbuhl, Peter		195	- <b>-</b>		Power of Attorney					1858
General Index to	Deeds - Hol	lmes Cour	nty, Ohio Book #2 From	1850	- 186	6 p. 122-R							
Lugenbuhet	Peter	from	Hulser, Charles		536	0.20	3	1 Paint Twp	3rd Qi	r 1	10	4	1844
Lugenbuhel	Peter	to	Strohm, Christian		364	2		3 Paint Twp	3rd Q		10		1860
Lugenbuhel	Peter	from	Lugenbuhl, John		195	-	•	Power of Attorney				•	1858
Lugenbuhel	Peter	from	Strong, Christian		540	2.39	3	3 Paint Twp	3rd Qi	r 1	10	4	1843
Lugenbuhel	Peter	from	Strong, Christian		366	55 1/2		2 Paint Twp	3rd Q		10		1850
Lugenbuhel	Peter	from	Strong, Christian		366	2		4 Paint Twp	3rd Q				1860
General Index to Deeds - Holmes County, Ohio Book #2 From 1850 - 1866 p. 125-W													
Lugenbuhl	Yost	from	Yost, John Ulrich		233	10 1/2	1	5 Paint Twp	4th Qt	r 1	10	5	1866
Lugenbuhl	Yost	from	Kucher, Frecerick		485	25		5 Paint Twp	4th Qt		0		1858
General Index to Deeds - Holmes County, Ohio Book #3 From 1866-1879 p. 90-D													
Luginbuhl	Frederick	from	Hofman, Anna		563	F		7 Canton					1878
General Index to	Deeds - Ho	Imes Cour	nty, Ohio Book #4 From	1876-	1885	p. 79-B							
Lugenbuhl	Christian	to	Lugenbuhl, Frederick		50	98.28 33	3,34	Paint Twp	Pr				1878 heryl Aberr

	Lughint	ouhl (and	variants) Deeds from	'Ge	enera	I Index	to Deeds - He	olmes County, Ohi	io"				
Surname	Given	To/From	Name(s)	Vol	Pg	# Acres	# of Lot	Description	S	Т	. 1	R	Date
General Index to	Deeds - Hol	mes Cour	ity, Ohio Book #4 From <sup>•</sup>	1876-	1885	р. 79-С							
Lugenbuhl	Fred.	from	Amstutz, Jacob	42	48	98.28	PL31,32,33,34	Paint Twp		3 10			1878
Lugenbuhl	Frederick	from	German, Peter	42	47	98.28	PL31,32,33,34	Paint Twp		3 1(	0	4	1878
General Index to Deeds - Holmes County, Ohio Book #4 From 1876-1885 p. 80-D													
Lugenbuhl	Frederick	from	Hofman, Anna		563			Mortgage Note					1878
Lugenbuhl	Frederick	from	Lugenbuhl, Peter, Jr	42	44	98.28	PL31,32,33,34	Paint Twp	:	3 1(			1878
Lugenbuhi	Frederick	from	Lugenbuhl, Mary	42	46	98.28	PL31,32,33,34	Paint Twp	:	3 10	0	4	1878
Lugenbuhl	Frederick	from	Lugenbuhl, John	42	49	98.28	PL31,32,33,34	Paint Twp	;	3 1(	0	4	1878
Lugenbuhl	Frederick	from	Lugenbuhl, Christian	42	50	98.28	PL31,32,33,34	Paint Twp	3	3 1(	0	4	1878
General Index to	Deeds - Hol	mes Cour	ity, Ohio Book #4 From 1	1876-	1885 <sub> </sub>	p. 81-G							
Lugenbuhl	John	to	Lugenbuhl, Frederick	42	49	98.28	PL31,32,33,34	Paint Twp	3	3 10	0	4	1878
General Index to	Deeds - Hol	mes Cour	ity, Ohio Book #4 From 1			p. 83-J							
Lugenbuhl	Mary	to	Lugenbuhl, Frederick	42	46	98.28	PL31,32,33,34	Paint Twp		3 1(	0	4	187 <b>8</b>
General Index to	Deeds - Hol	mes Cour	ity, Ohio Book #4 From 1	1876-	1885 (	p. 84							
Lugenbuhl	Peter J	to	Lugenbuhl, Frederick	42	44	98.28	PL31,32,33,34	Paint Twp	3	3 10	D	4	1878
Lugenbuhl (Heirs)	Peter	from	Strahm, John Jr	42	45			Paint Twp					1878
General Index to	Deeds - Hol	mes Cour	ity, Ohio Book #6 From 1	1892-	1901 <sub> </sub>	p. 53-A							
Luginbyhl	Frederick	from	Struble, Ettie S.	63	145	98.28	Lots 31,32,33,3	Paint Twp		10	0	4	1900
Luginbyhl	Frederick	from	Morr, Clara	63	144	98.28	Lots 31,32,33,3	Paint Twp		10	0	4	1900
Luginbyhl	Frederick	from	Mart, Catharine	63	143	98.28	Lots 31,32,33,3	Paint Twp		1(	0	4	1900
Luginbyhl	Frederick	from	Aultman, Ma <b>t</b> ilda	63	142	98.28	Lots 31,32,33,3	Paint Twp		10	D	4	1900
Luginbyhl	Frederick	from	Hoffman, Lulu	63	142	98.28	Lots 31,32,33,3	Paint Twp		1(	D	4	1900
General Index to	Deeds - Hol	mes Cour	ity, Ohio Book #7 From 1	1901-	1915 <sub> </sub>	p. 15-A							
Lugenbuehl	Fr.	from	Cleophas, Emil etal	80	124		pt. 31, 32	Paint Twp		10	0	4	1911
Lugenbuehl	Fr.	from	Goodman, Leonard etal	80	124		pt. 31, 32	Paint Twp		10	0	4	1911
General Index to Deeds - Holmes County, Ohio Book #8 From 1915-1924 p. 91-B													
Lugenbihl	Frederick	to	Troyer, Michael J	88	34	120		Paint Twp - 3rd Q5	10	) (	9	4	1919
			nty, Ohio Book #8 From 1							_	_	_	
Luginbuhl et al	Lona (L.C)	to	Carpenter, F E	91	351	20		Killbuck Twp.	15	58	3	7	1922

Holmes County, Ohio Deeds, Microfilm Roll D-7, D-8 Vol. 3 p. A thru 702 to Vol. 4 p. 1 thru 718, Holmes County Library, Millersburg, Ohio

Vol. 3 p.p. 69 – 70

Christian Lugenbuhl To John Lugebuhl

This Adendum made this twelfth day of August in the year of our Lord one thousand eight hundred and thirty three between Christian Lugebuhl of the township of Paint and County of Holmes State of Ohio of the one part and John Lugebuhl of the County and State afore said of the other part. Witnessth that the said Christian Lugebuhl for and in consideration of the sum of six hundred dollars current money of the United States to him in hand paid The receipt is hereby acknowledged and forever ?acquilled? have granted bargained and sold and by these present doth grant bargain and sell convey and confirm unto the said John Lugebuhl his heirs or assigns forever all that had or ?pieceg? and lying and being in the County of Holmes and State of Ohio being part of fraction third, township fourteen and range eleven of the land belonging to the Canton District beginning at a certain stake adjoining the grave yard on school lot on Service section line between said fraction and section thirty four thence south four degrees and thirty minutes East distance seventy seven perches to a certain stake, thence south eighty seven degrees and thirty minutes West fifty and one half perches to a certain stake, thence North, fifteen degrees west thirty seven perches. Thence North eight degrees and thirty minutes west fifteen perches; thence north three and one half degrees west, thirty seven and one half perches; thence north eight seven degrees and thirty minutes East Seventy seven perches to the place of beginning containing in all thirty one acres and fourteen perches more of less And does forever guarantee him a free water right against all persons and claims whatsoever that may flow back from the drain of a certain saw mill situated thereon, with all the appurtenances together with all the improvements appertaining thereto. To have and to hold the land hereby conveyed with all and singular the premises and every part and and parcel thereof unto the said John Lugenbuhl his heirs and assigns forever - And the said Christian Lugenbuhl for himself his heirs executors and administrators doth convent promise and agree {unreadable} with the said John Lugebuhl his heirs and assigns by these presents that the promises before mentioned now are and forever hereafter shall remain free of and from all former gifts, grants, bargains, dowers right and ??? of dower, judgements executions ,??? Gifts, troubles, charges and incumbrances whatsoever done or effected to the above by the said Christian Lug(buhl) On testimony whereof the said Christian Lugebuhl has hereunto set his hand and seal. The day and year above written in presence of us signed sealed and delivered {unreadable} in death Christian Lugebuhl {Seal}

George Hurless Jacob Otzenberger The State of Ohio, Holmes County sf

{Seal}Personally appeared before the subscriber a justice of the peace in and for said County Christian Lughgbill signer to the within deed of conveyance and acknowledged the signing sealing thereof to be his act and deed for the persons therein aprefeod and I do further certify that from my own personal knowledge I am satisfied that the said Christian Luchebill are the person that he represent himself to be. Given under my hand and seal this 12<sup>th</sup> day of August AD 1833. George Hurliss. J.P.

The foregoing deed was presented for view in this office December 10<sup>th</sup> 1834 recorded Feby 25<sup>th</sup> 1835.

Recorders fees \$0.33 paid DPLeadbetter Recorder

" weatering con St. - 13's Who we belle Presentes The Exclusion made this levelle day of August Christian Suchache The prove of our have one there have sight hundred and the the for the between Blove teen Suge broke other town Mino Ligebucht Super Saints and boundy of Holman State of this of an. the one bart concer is in Sugelicht of the bound course Mate alore coice of the other said, Withogethe that the Buch blue han Sugelicht for und in consideration of the secon of Sectionation document, Current, money of the territed states. When in hand praise the receiper is hereby acknowledged and more accuitting have granted bagained and gold and by these present, doth grant bagain and rate, convey benal confirm conto the said solow Sugebulet her here a arriger forcer ale haitweet to parece of and lying and being in the boundy of Portures and Mate of this being part of naction thice, town into bourteen, and dange elevens of the lance belonging to the Canton Prince, beginning at a certain state actioning the grave yares a school lot on the 15 na section line between carice portion and section Minty for thenes south pour sequers and this Windles East destance sevent seven becches to a voltain Make, there South office seven deque and thill Menute new fills some long beaches to a certain Make, thence Month, fifteen degrees na, We think seven puches , Thence with eight degrees and thirty menides were lifteen berches; m, hence north three cond'one half eligned in N. Thirty seven could one half precedus; thenes month .5 light seven coopres and thirds mineter & a N. Sevents seven perchas, to the place of heginin tentaining in all fluid one acres and pourteen priches More or legs - i duce does forever flacantee Buin a free weter right against all perions and claims what soever that me The back from the claim of a certain daw mile situated thereon, with all the appendent and togethe with all the information of protectining thereto. To have and the land hereby conveyed with all and singular the primins and very part und compared thereof Und the said solon Lige . is here a signs foreno - And the raise Christian leger beht for himself his hers executor and administrator anth cover and promise and agree and with the said with by child his her und a Migns, by then free all that the 10 remover before mentioned now are unde pouver herrofter shale, security fice of conceptions al K Varmen gille, grante, bargaine, cloures suffer conce little of dever, furty exceeds excertions, dans 1990 Troubles, charger una incressibunces who how elone or suffered tobe done by the Levia Christian Page Mn lestimory where of the reise buitian Lugelike Mus herecents set his herence and seal the day and year above withen In misence ques requeres water and deliver "ijadi Duest Christian Segebrahl ( find George Hurlip. Holimes Co. Ohio Deeds Vol3 plo9 Vol 3 pA three 762 to Vol 4 p 1 threater " acob Observbuger. Holmes Co

Holmes Co. Ohio Deeds She Made of this. Holmes County f-Fig Perovelle appearen befor he subscribes a justice of the peor in and so soid bounds signing realing there to be his actence duces for the prespons themen expressed. Cruce & do furthe certify that from my non personal tenesterye I come ratisfice that the raise , Chevilien See hebite and the person that he represent humself tile, Given unthe my have an searce this 12 th every of August AD. 1835. George Hourself, N. P. \_\_\_\_\_ The jugging second was presented for went in this office December 10th 1834 & wendere Til 25" 1835. The jugging second was presented for went in this office December 10th 1834 & wendere Til 25" 1835. The jugging second was presented for went in this office December 10th 1834 & wendere Til 25" 1835. Amburse Palma This Indenter marte the 274 and Schwarg M. 1885 In and between Souther Summer Such Anna her super if the Good " Phillip Withilm of Bothers were State of this of the one part lance Builep Winter " The bound of Migrany in the Aster of Mary land of the etter 24 Stange & that the true which and allow that Some Falling no vite for Course in Course oution of The her second fine humand sections to them presed the receits where give not secoly acknowledge, has arien - granted bargained write receased and conversed security fund price price prive prive prive tage Wer what some had confirm with the said Philip Withelm and takes have afrifus and all that level in parece of land relevate and here in the Count of the dure in the Materia line, being Set Meteren in the first quarter in the Minth Somming in the light Change ; containing one hunder? acres more or lop, Buice Ast was pattentice & Millia m Berry by Roman Segucon President of the Unite I take of America on the cefter any gue hove to have and tinder the fournises aforerance, with with all the finitely of approximations there and belonging on in any view opportaining matching The said granter and unto his heirs and assigns fourer, where the said granter for themselves and in the seis. Exceeden y administration covenant and promises to and with the said for QZ The burgeness artigens the the the said granter an low fully reized of the formers chargeder Pull 702 That they have good uply and are for are thereby I soon for some the same in manutes foresain and this he remeres buches and stears of all and pow all mounder whetever, Andfurthe the the film ? Luce Another Palmen land , Anna his sife guarders sette sale level lucy warrant and forever deten In premere herin and hereby granted uno he saide Hilly Withelm, granter and whiching Level assigns appoint the trighet Clouns conce , a mannes of ale land over person allower over Intertemon There of the series grouter frist plugiest for St, have here no rest their houses and noto "he day and mean a low millon -Idention Palesus, 19:34 " greek sould be delivered in the menung I some & Patrice Paily 2 Um . Tinner . Sharles & torn . Made of this Flootmes County p " " intereste appearer bla Mi subscriber a furtier of the read within and in soin County

Holmes County, Ohio Deeds, Microfilm Roll D-13; D-14, Vol. 9 p. 1 thru 593 to Vol. 10 p. 1 thru 533, Holmes County Library, Millersburg, Ohio

Vol. 10 pp. 396 - 397

Christian Strahm To Lugenbuhl Peter

Know all men by these presents, that the Christian Strahm and Ann his wife of the county of Holmes and State of Ohio heirs at law of Christian Strahm<sup>sr</sup> late of Holmes county deceased, for and in consideration of the sum of one hundred Dollars to them in hand paid by Peter Lugenbuhl and John Strahm heirs at law of Christian Strahm sent late of Holmes county Ohio Deceased and Mary Strahm widow of the said Christian Strahm Deceased all of Holmes county Oho, the receipt of which is hereby acknowledge have granted bargained sold promised and quitclaimed; and by these presents, do grant bargain sell remise and quit claim unto the said Peter Luganbuhl & John Strahm heirs at law of Christian Strahm sent deceased aforesaid and Mary Strahm widow of said Christian Strahm senr Deceased aforesaid and to their heirs and assigns forever, all of our right title interest and claims, to the following described lot or parcel of land, situate and being in the county of Holmes and State of Ohio, (to wit) Being the South East part of Lot No thirty three in the third quarter, in Township ten, of Range four, lined and bounded as follows, to with: Beginning at the South East corner of said lot thence, North eighty perches to a point, thence south seventy six degrees West, ninety six perches and ten links to a post, Thence south fifty six perches to a post. Thence East ninety three perches and twelve links to the place of beginning containing thirty nine acres and fifty hundredths of an acre be the same more or less. Together with all and singular the heraditaments and appurtenances thereunto belonging or in anywise appertaining and the reversions remainders rents issues and profits thereof, and all the Estate right title interest, claim or demand whatsoever of us the said Christian Strahm and, Ann his wife heirs at law aforesaid of Christian Stram <sup>Snr</sup> Deceased either in law or equity, of in and to the above bargained premises; To Have and to hold the same to the said Peter Luganbuhl and John Strahm Heirs at law aforesaid of Christian Strahm senr deceased and Mary Strahm widow of the said Christian Strahm senr Deceased, and to their heirs and assigns forever In Witness where of we the said Christian Strahm Jr and Ann his wife heirs at law aforesaid of Christian Strahm senr Deceased aforesaid have hereunto set their hands and seals this fourth day of May AD one thousand eight hundred and forty two Signed sealed acknowledged and }

Delivered in presence of us}Christian Strapm {seal}Samuel Robinson}Ann (her x mark) Strahm {seal}C Smith

{Seal} The State of Ohio Holmes County for on the forth day of May AD 1842 before the subscriber a Justice of the Peace within and for said county personally appeared the said Christian Strahm and Ann Strahm who signed and sealed the foregoing deed and acknowledged the signing and sealing thereof to be their act and deed for the purpose therein apressed; and the said Ann Strahm wife of the said Christian Strahm being by me examined separate and apart from her said husband and the contents of said Deed being fully made known to her, by reading the same in her presence, she did declare upon such seperate examination, that she voluntarily signed seal and acknowledged the same and that she is still satisfied therewith

Given under my hand and seal the day and year first above written

George Hurless. J. P.

Presented and recorded April 26<sup>th</sup> AD 1846 Fees 50 cts paid

George F Newton Recorder

Lot 23 in 3<sup>rd</sup> of T.10. No 4

Drawing of said Lots

Surveyed May 4<sup>th</sup> 1842 Presented and recorded April 26<sup>th</sup> AD 1845 George F Newton Recorder Fees 25 cts paid

Holmes Co. Ohie Deeds (10/ 10 Microfelin Roll D-13, D-4 Vol 9 p 1-593 TO Vol 10 p. 1-533 ON Holmes Co. Lebrary, Millersberry ON 396 Christian Strahm & new all men by these presents that the Compartment Marthing & second time his. Sugartache Sales surprise the county of Mounes and Mate of Chier housed land of the stress Machine late of Mahne county deceased for and in consideration of the sumof one hundred Dollars to them in hand paid by Dater Anombald and John Stratum hierert law of Christian Mahn serv. late of Holmer county Chio Decensed and Mary Mahin Widow of the said Christian Anothin Decensed ali of Holines county This, the second of which is hereby acknow ledged have granited bargained Sold remised and metolarmed; and by these present; to grant langer dellarmise and quitolaim unto the said Poter Juganbahl & John Mahm hew at law of Chaostion Mahm som tere ased forward, and allary Strahm under of David christian Making town Accased of recard and taken heirs and spigns lacour, all of our night tille interest siend claims, tothe following described lot on parcel fland, setuate and being in the country Holmes end Male of Chic, to tirth Bring the South Court part of Lat. So thirty there in the third quarter, in Cours hip len, of Dange four, eined and bounded as follows, to wit; Benining at the South Cast Corners Jaid lots Thence North cighty perches to a firsty thenes South Seventy Six degrees West; Timely Six perchas and low Sinks to a post, Thence South fifty Six perches to a post. Thence Gust nine ty Twee fierdres und twe he links to the blace of begining containing theirty mine dence and for hy hundred the of an some be the same more or left. Together with all and Simpular the heraditaments and opportesioners thereasts belonging or in any since of pertaining and the concisions, remainders, rento usues and profile thereof and all the Estate right little interest claim or demand whatsomes of wo the said Christian Maihim and Ann his wife heres at law of our of Christian Atrahm don Boconsed Atten in law on equily of in and to the abor Gargained tremises; To Have und to hold the same to the said Poles Sugar. bethe and form the heis it law presaid of invision the fin diverse and then, Arahm widow alle deid Christian Aris hun dem Docensed, and to their heirs and aligns forever In Witnefincheren welle Mid Christians

compet and meteramets and to their present is part largen deleven. and out & Corner unte the dred Dolor Jugan broke Agelin Mahin how at can of Christian Arahm and less and i found ind i Har Martin under faid this on Mahm I go Decaded of a red due tober second friggers low, mapped the acception of the pottern tothe pottern develor " col repaired a wind Setunde and toing in the counter of Hillman con Male is" Sur, to With Bring the South South part of Lat So thick there in the third The ter, in source hip low of Pange four lined court founded as follows, to with Benining at the South Prist Corners filarit Pots Thenee South sught por los " a first, thenee South Secondy Six degrees Most, nine ty Six herebes and land Cricks low post, Thence South fifty dix per hes to a post. Thence Gast nine to Their perstes and fuelie links to the place of beginning containing theat, min acres and for hundred the of an some be the same more or left. Together witt. all and Simpular the heraditaments and opportenances thereands belonging in in any time ofportaining and the concernanders, rent comes and profile thereof and all the Estate right little interest chain on demand whatsaines of us the said Christian Maihun and , Ann his wife heirs at law ofous aid of Christian Alrahmenne Decased cetties in low or equily of in and to the above Cargained premises; To Have and to hold the some to the soit Poler Sugar buche and John Stratim heis at law of mesaid of Christian Alter for sources and Miery Mahm under of the deid Christian Mie hin ter Descured, and to their heirs and apigns forever In Witnefswhere of we the Mid Christians Stratem fr and . tim his wife he wat law sporteried of Christian Ara him dance Deceased a foresaid. have hereunto det their hands and seals this fourth lug of more AD one thousand eight hundred and forty two Maried realed acknow "edged and ) Chusten Sprafran Grais Ami her Atrahm Epile Activered in presence of us Farmere Fiolinison & Muith Frats The Hale " This County for On the Letter day of May 49 18/12 about the deliverilier of puties of the Dealer within and for faid county hersonally plused the said Christian Mahma and tim Strahm to he signed and sealed the

Holmes Co. Qhie Deeds. Microfilm Roll D-13; D-14 Vod 9 pl-593 to Vol 10 pl-533 Vol 10 p 397 Holmes Co. Library Millersbury, ON Ineging teed and a know indges the syning and searing thereof tabether and lend lord faith mapped therein oppiched; that the said that Mile other a structure that in their by me examined dependences from from the send for twind, ever the Constants of said Ared very fully more Reconstoker, by warding the same in her presence, The did declare upon such Septemente minination, that the voluntarily signed seal and as knowedges Ale some, and that their the satisfied themath The under my hand and seal the day and year first & love witten Googe Hurlips 1. S. Diverted and readed . April 26th Ab 1Stat George F. Siculor Recorder Chees Doots naid Sot 23 in 200 , 1.10. 9.4 048912011 - Ville 9 6.10 P. - 100 - 51.10 61/2 sere 1. ty low Deter Sugabulit. Christian Strahmen May Marchung John Grah Palet 163 Juneyed , May 4# 1 18 42 Monie 26th AD 1845 Grage & Sourion Steer de lesented and recorded co 25 stopland Yehn Strahme " now aid mon by these presents that I folm Monthin of the country of Hotnus and Mate of Deler Supin Inche The for and a consideration of the Toward

of the first place, the receipt of which is hereby as knowledged has granted languin

Holmes County, Ohio Deeds, Microfilm Roll D-13; D-14, Vol. 9 p. 1 thru 593 to Vol. 10 p. 1 thru 533, Holmes County Library, Millersburg, Ohio

Vol. 10 pp. 397 - 398

John Strahm To Peter Luginbuhl

Know all men by these presents that I John Strahm of the County of Holmes and State of Ohio for and in consideration of One thousand Dollars to him in hand paid by Peter Luginbuhl of the same place, the receipt of which is hereby acknowledged has granted bargained sold, remised quitclaimed; and by these presents doth grant bargain sell remise and quit claim unto the said Peter Luginbuhl and to his heirs and assigns forever, all of my right title interest and claim to the following described lots and parcels of land situated and being in the county of Homes and State of Ohio, to wit; being the South West part of lot No thirty two in the third quarter, in township ten of Range four, lined and bounded as follows, to wit; commencing at a post thirty six perches, from the South East corner of said lot, and running first South eighty nine 34 degrees twenty five perches west, thence North twenty perches, thence South eighty nine 3/4 degrees West, fifty six perches, thence South twenty perches, thence eighty nine 3/4 degrees West, forty three perches, thence North one hundred perches. Thence eight nine & 3/4 degrees East seventy two and a half perches thence south sixty and ½ perches, thence North seventy ½ degrees East thirty three and one half perches, thence North eighty nine <sup>3</sup>/<sub>4</sub> degrees East twenty perches. Thence South fifty two perches to the place of beginning containing fifty four acres more or less. Also the South East part of lot No thirty three, in the third quarter, in township ten of Range four, lined and bounded as follows, to wit; beginning at the South East corner of said lot, thence North eighty perches to a post. Thence seventy six degrees West ninety six perches and ten links to a post thence south fifty six perches to a post. thence East ninety three perches and twelve links to the place of beginning containing thirty nine acres & fifty hundredths of an acre be the same more or less. The said John Strahm reserves all his privileges and rights concearning [sic] the dam and race to the saw mill part of it erected on the first described lot, and lying within the bounds also a road or passage from and to a tract of land lying within the bounds of the first described lot, to the road or lane now opened along the sawmill race. Together with all and singular the heraditaments and appurtenances thereunto belonging, or in any wise appertaining and the reversions remainders unto issues and profits thereof (with the exception above excepted and all the estate right title interest claim or demand whatsoever of me the said John Strahm, in law or equity of in and to the above bargained premises. To have and to hold the same to the said said Peter Luginbuhl and to his heirs and assigns forever. In Witness where of I the said John Strahm have hereunto set my hand and seal this 9<sup>th</sup> day of December AD one thousand eight hundred and fourty [sic] four. Signed sealed and delivered in presence of us }

Elias Hochetetler

(unable to decipher)

} signature in German {seal}

#### State of Ohio Holmes county ss

Personally appeared before me Elias Hochstetler one of the acting Justices of the peace in and for said county, John Strahm signer to the foregoing Deed, and acknowledged the signing and sealing there of to be his act and deed for the purpose therein expressed; And the contents thereof being by me made known to him by reading the same to him, and he declared that the same was his voluntary act and deed for the purpose therein expressed and desired the same to be recorded as such. Given under my hand & seal this 9<sup>th</sup> day of December AD 1844 Elias Hochsteler J P {Seal}

Presented and recorded in this office April 26th AD 1845

Fees 62 <sup>1</sup>/<sub>2</sub> paid

George F Newton Recorder

And the second as considered to the second second to the second second second second second second second second

and state and

0/1/20

22

200

3

George & S. Mon Pleasates

Sol 22% ray in Al 248912011 Collin reces Aller 10 - 51.10 45 100 Soler Susatshit Mary Man han 39h 221/h a 2 4 Christian Strahmeyn 17 a .--69/2 Cast 163 I resented and recorded VInie 26th AD 1845 Grage & Sector Starade Ser 25 : to sound John Strahme He now are mon by these presents that I folm Arahim of the countrof Holmes and Mate of Poler Jugin Inchi Chio for and in consideration of the how and Dollars to him in hand haid by Poter Inwinterthe of the same peace, the receipt of which is hereby as knowledged has granted burge ed Jold , remard quitelained; and by these presents dotte grant languin José remise and quite canne unto the said A ter dagintahe and to his heir and apogno forever, all' my right title in leved and claim lotte folle ing described lots and harcels of land Situated and being in the county of Holmes and State of Ohio, to with hing the South West part of lot be This to two in the third quarter, in township len of Range four; und and bounded at follow, to with commencing at a post that sig perchas, ponthe South East Corner of hid cotiand running first south cighty in It degrees twenty five perches we " hence Youth twenty here has thence South eighty nine 2/4. teases wet Test, filly six purches, thence South hacuty perches, thenee lighter nine 3/4 degrees thest, forty three perches, thenee . North

Holmes Co. Oheo Deeds Microfilm Roll D-13; D-14 10 p. 392 Vol 9 p 1-593 to Vol 10 p. 1-533 Holmes Co Lebrary, Millersburg, OH

me hundred wiches hence ughty hime & The degrees East deventy wo and a half withe thenes South Sixty cent & perches, thenes Sothe Seventy; Indegrees Cast Horte three and one half here has, thence South cichty nine 14 degree East twenty here has Thence South fifty two here her to the hires of legining containing lifty four acres more or left. Also the South East part-offet. 80 thirty three, in the third quarter, in tourship ten, of hause four, (ined and bounded as follows, to wit; beginning at the south East come of said lot; thene North cighty puches to a nest, Thence Screnty six segrees list ninety six perches and low inter to a post thenee. South fifty six perches to a post, thence Cast mine to three here here and twe here links to the place of legining containing that hive veres fifty hundred this of an acre lie the same more or lefs, The said John Aralim warres all his prinkeyes and right concearning the dam and nace tollie. Sum mill hart of it creeled on the first described loty and lying tither the bounds a love road a papage from and to a tract of land lying within the bounds of the first described lot it to the route or Cane now spined alongs the Janmill rose, Sogether with all and singular the hera-Adamente and offarte samees thereanto be longing, or in any write appendaring and the reversions "emainders , contr essues and profits thereof with the exception a love excepted ino all the colate right little interest claim or demand who to server of me the said form Strahun, in law or equity of in and to theatone. bargamed humises. To Have und to hold the Sumae tothe said suid files Sugintache and this her and apigno forever. In Witness where of Ithe Jaid John Atrahim have hereunto set my hand and real this git day of Necember AD one thowand right lundred and fourty four, light dealed and delivered in presence que Johnse Wonspie Gind Elin BachMetler ( Inpo Brune 12 ng rynd State of Olico Holme county SS; Devourily spreased before me Cheas Rochstellen moth the acting protoco of He heave in und for daid county form Mahm signer to the foreging Ded goud asknowledged the ligning and leading the wof tole his art

Time weres I lefty hundred this of an acre letter same more a lefs. The said John Making reserves all his hundleges and right concearning the dam and nace tolter. Sum mill hart of it crected on the first described lot, and lying within the bounds a love road or papage from and to a tract of land lying urthen the bounds of the first described lot to the sould a lane now spined along the Aumill race, Sogether with all and singular the heradetaments and if a demances thereanto be longing on in any wise appentaining and the reversions remainders. unto essues and profits thereof with the exception above excepted and all the estate right little interest claim or demand whatssever of me the said John Strahm, in law a equity of in and to theolone bargamed premises. To Have and to hold the Samae tothe said said Solar Sugintrull and tohis heirs and apigns forever. In Witness where of Ithe Said John Atrahm have hereinto set my hand and seal this of the day of December, AD one thousand eight hundred and fourty four, Righed sealed and delivered in presence que Jofanne Monspur Gine Elias Bochthatters ( Julip Omino JIngrons State of Ohio Holme county SS; Personally oppeared before me Elias Hochstetter one of the acting pustices of The peace in und for said county, John Mrahm signer to the foreging Deed, and acknowledged the signing and sealing thereof tole his actand deed for the purpose therein expressed; And the contents there of being QŽ by me made known to him by reading the same to him, and he declared 35 that the same was his voluntary act and deed for the purpose therein ofpressed and desired the same to be recorded as such " Given under my hand & Seal this 9 the day of December AD 1844 Clias Hochstetle JACT I resented and recorded in this office April 26th AD18445 George H Newton Recorder frees 62th haid Poter Juginbuhi Poter Suganbull and Mary his wife of the John Trahmi

 $\hat{\mathcal{S}}$   $\tilde{\mathcal{C}}$ 

courty of Holmes and Mate of Otic for and in consideration of the Sam of one thousand Holmes County, Ohio Deeds, Microfilm Roll D-13; D-14, Vol. 9 p. 1 thru 593 to Vol. 10 p. 1 thru 533, Holmes County Library, Millersburg, Ohio

Vol. 10 pp. 398-400

Peter Luginbuhl To John Strahm

Know all me [sic] by these presents, that we Peter Luginbuhl and Mary his wife of the county of Holmes and State of Ohio for and in consideration of the sum of one thousand dollars to their in hand paid by John Strahm of the same place, the receipt of which is hereby acknowledged gave granted bargained sold remised and quite claimed; and by these presents do grant bargain sell remise and quite claim unto the said John Strahm and to his heirs and assigns forever, all of our right title interest and claim to the following described lots or parcels of land situated and being in the county of Holmes and state of Ohio (to wit) being the South East part of lot No thirty two in the third quarter in Township ten of Range four, lined and bounded as follows, to wit; commencing at the North East corner running South one hundred perches, thence South eighty nine <sup>3</sup>/<sub>4</sub> degree West thirty six perches, thence North fifty two perches, thence South twenty 1/2 eight nine degrees west twenty perches, thence South seventy 1/2 degrees west thirty three & half perches. Thence North eighty nine <sup>3</sup>/<sub>4</sub> degrees east eighty seven and a half perches to the place of beginning containing thirty nine acres more or less. Also a part of the same lot lined and bounded as follows, to wit: commencing sixty one perches west of the the South East corner of the said lot, and running first South eighty nine 3/4 degrees west fifty six perches thence North twenty perches, thence eighty nine <sup>3</sup>/<sub>4</sub> degrees East fifty six perches, thence south twenty perches to the place of beginning containing seven acres more or less also all their right interest and privilege of a saw mill erected on the said lot and the said John Strahm & his heirs and assigns are also entitled to have privilege to sufficient earth or ground to keep the race and dam in good repair to be taken on the south side of the race with the least possible damage and are further entitled to have a road or passway along said race, and further more entitled to dam the water nineteen and three fourth inches below the center of a crevis hewn in a rock on the North side of the gate the said Peter Luginbuhl and Mary his wife reserves their right and privileges to a spring near the west line of the first described parcel of land provided always and only in the the case when a certain spring about twenty five rods west of the said spring on the same lot should not supply their wants, of a family sufficienty with water. They also reserve their right of passage to the lane now open through the said premises to and from the sawmill,

Together with all and singular the herediaments and appurtenances thereunto belonging or in anywise appertaining (with the exception above excepted) and the reversions remainders rents issueds and profits thereof and all the estate, right title interest claim or demand whatsoever, of us the said Peter Luginbuhl and Mary his wife in law or equity, of in and to the above bargained premises, To have and to hold the same to the said John Strahm and to his heirs and assigns forever In witness whereof, we the said Peter Luginbuhl & Mary his wife have here unto set our hands & seals this 9<sup>th</sup> day of December AD one thousand eight hundred and forty four

Signed Sealed and delivered	}					
In presence of	}	Peter Luginbuhl				
(Signature in German)	}	Mary Luginbuhl				
Elias Hochstetler		Both the above signatures are in German				
State of Ohio Homes County ss						

Personally appeared before me Elias Hochstetler one of the acting Justices of the peace for said county Peter Luginbuhl and Mary his wife signers to the foregoing deed, and acknowledged the signing and sealing thereof to be their act and deed for the purpose therein expressed; and the said Mary being by me examined seperate and apart from her said husband, and the contents of said instruments made known to her by reading the same in her presence she did declare upon such separate examination that she did sign seal and acknowledge the same of her own free will and accord and that she is satisfied, that the same should be entered on record as such Given under my hand and seal December 9<sup>th</sup> AD 1844

Presented and recorded April 26<sup>th</sup> AD 1845 Fees 62 <sup>1</sup>/<sub>2</sub> paid Elias Hochstetler J.P

George F Newton Recorder

nine vere flifly hundred this of an acre liette sance more or leps. The said John Anatim reserves all his hundeges and nights concearning the dam and nace toltie. Sum mill nast of it exceled on the first described lot, and lying within the bounds a loca road or papage from and to a tract of land lying within the bounds of the first described lot to the rock or lane now spined along the Arumill race. Sogether with well and singular the heradeterments and affante mances thereunto be longing on in any wise appentioning and the reversions remainders, unto cisues and projets thereof with the exception above excepted and all the estate right little interest claim or demand whatover of me the said John Strahun, in law or equity of in and to theobone bargamed premises. To Have and to hold the Samae to the said said Seter Sugintal and this here and apigns forever. In Witness where of Itto Said John Strahm have hereinto set my hand and seal this q it day of December, AD one thousand eight hundred and fourty four, Righed sealed and delivered in presence of un Jofanne Worspur Gine Elias Bochthottes Cy hip Dhune JZng rong State of Olivo Holme county SS; Scroomly oppeared before me Clius Hochstetter one of the acting pustices of the peace in und for said county form Mahm signer to the foreging Deed, and acknowledged the signing and sealing thereof tole his acts and deed for the purpose therein exproped; And the contents there of being by me heade known to him by reading the same to him, and he declared that the same was his voluntary act and deed for the purpose therein expressed and desired the same to be recorded as such Given under my hand & Seal this 9 th day of December AD 1844 Clias Hochstetter 196703 I resented and recorded in this office April 26th AD18445 George H. Newton Recorder Fees 62th haid Poter Juginbuhy Kinew all me by these presents, that we Peter Suganbuhl and Mary his wife of the. John Strahmi courty of Holmes and Mate of Ohio for and in consideration of the Sam of One thousand

# Vol 10 p 399

All a collection is the more in a contraction of the same never the of which I bearing as to receive and here y contest I a contract doid a conserve and And examined, and is these presents to grant another deed a more and quette com quitotte de de la fra tra conditatio tiens and gleon for red, all opinio light lille interest send claim to the following described low of pawers of terma, Atuated and being in The coursely of Moline and Aate of Chiello wit Meins he Nouth Cast part of lot. No thirty two in the third quarters in Course hip tin of hange four land and bounded w follows, to art; commencing at the South first corner remains butto one hundred here was thence South eighty nine. Ma degree Most theily six perchas thenew worth fifty ture perchas, thence south Swerty In cighting time des west twitte herches, thence South Seventy In degreed west thirty three & half protos, Thence North deg hely him My degrees cart righty source and a half here to the piace of ungening containing thirty Time deres more a sep, Also a part of the land lot luced and bounded as follows to with commencing light one perche west of the South Cast corner of the said lot and uning first South cighty this 3/4 carres thest filly lix perches there. South liventy here has there eight nine 1/4 degrees inst. fifty six perches thence south twenty herehas to the place of legining contains This soven acces more a cep also ale their right interest and privilige of a face mill exected on the said lat and the said folm Analm & his hers and apogno are also intilled to have movilege to sufferient carthin ground to keep the nace and dam in good repair to be to here on the south white of the race with the Cast populle damage and are further entitled Schure. a rout expression along said race, and further more entitled to dam the ivater non-termand three purth inches below the conter of a cremo hour in a rock on the south side of the yard the said Poler Segn bucht and Mary his wife reserves then right and hundegerly a Sporing near the west line of the first described narcel stand provaded always and only will the save when a certain spring strong twenty five rock west of the send Moring on the same Cot Thoused no' Sapply then wants, of a family suffer ciently with water, they a lo reserve their right of produge to the and now open through the said premies to and poin the sammilly They they will and the man of the state

North Sect corner running butto one handred here was thence South eighty nine. My degree Wort thicky six perchas thenes worth fifty two perchas, thence south Loventy In agains lime deg see west the rety herebay thence South Seventy In degreed most thirty there & half proches, Thenes . With any leter here My degrees in the righty down and a haif percha to the pice of ingening containing thirty hime dered more a sep, Also a part ofthe land lot lined and bounded as follows to with commencing light one perche west of the South Cast come of the said lot, and uning first South ciphty nine \$14 degree west fifty Six perches there. South twenty perches, thence eight none Il degrees bast fifty six parches. thence south twenty perches to the place of legining containsing seven acres more or lep also all their right interest and privilege and abigns are also entitled to have privilege to sufficient varth or grown S to keep the race and dam in good repair to be taken on the south dide of therace with the fast popule damage and are further entitled to have a road a pabway along said race, and further more entitled to dam the water nineteen and three fourth inches below the center of a crevis hour in a rock on the North side of the gate the said Poter Sugin huhd and Mergulan. Mary his wife reserves then right and purilegerts a spring near the west line of the first - alesciled harcel of land . provided always and only will the case , when a certain spring about liventy five rock west of the said Aring on the same lot should not supply then wants, of a family suffi Duedo Vol 10 ciently with water, they also reserve their right of passage to the lane now open through the said premies to and from the sammilly Together with all and singular the hereditaments and opportenunce S tel thereunto belonging or in anywise appettaining ( with the cyce pition Holme 10. 01 Vol 9 p. 1-593 above sexcepted) and the reversions remainders whits issues and profits their and all the estate right little interest claim or demand, who boener, of 100 the said Seter Leginbuhl and Mory his wife in law or cquity, of in and to the above largained premises, To there and to hold the sime to the said John Strahm and to his heirs and offigne forever In withely Twhereof we the said Foto Suginbull & Mary his wife have here unto sot our hours & souls this 9th day of December AD bre thousand eight hundred and forty forer

Holmes Co. Ohid Deeds Millersburg OH Microfilm Roll D-13; D-14 Holmes Co. Lebrary 1 10 Vol 9 p 1-593 to Vol 10 p 1-533 p. 400 1, CO ligned lealed and telivered Plan Lignebift Common Prisa in Orang and go manin gro- 1 injuntinge Clias Hochstetter Stale of Ohio' Holmes county fo personally appeared before me Elias Rochsteller on of the acting Justices of the pace for said county Poter Jugenbucht and Mary his wife signers to the foregoing peed, and acknowledges the signing and realing there of the then act and deed for the purpose therein expresseds and the said Many, ling by me examined dependent and opart from he said huband, and the conlinto of said instruments made known to her Greading the same in her browne She did declure there upon such seperace emination that she did sign seal and as knowledge the and of her own free will and accordraud that she is into fied, that the same should be entered on record as shuch Given under my hund and real Beernhan 9th. AD 18444 Elias Hochstetter JID. Fresented and recorded, thrit 26th At 1845 George F. Van Con Skaconder hees 62. In para No mited States certificate The Honded States of Ameri No, 1989 So all to whom the presente shall come. Greeting, Whereas James Madison Harris of Mushingum county Olio, has deposited in the General land Office of the United States a certificate of the Register of the land office at Lanesville, whereby it appears, that full hayment has been made lifthe said fame Abudeson Harris according to the provisions of the act of Congress of the 24 th of April, 1820, cutitled" in Act making furthis provision for the sale of the Public Lunds" for the South Caste Quarter of the North East Quarter of Section One, in Township Gight of Romge Seven, of the unappropriated lands in the Mulitary District Sub-

Holmes County, Ohio Deeds, Microfilm Roll D-17, D-18, Vol. 13 p. 84 thru 668, Vol. 14 p. 1 thru 556, Holmes County Library, Millersburg, Ohio

Vol. 14 pp. 361 - 362

Peter Lookenbuhl To Christian Strahm

Know all men by these presents that we Peter Lookebille and Mary Lookebille his wife and Peter Strahm heirs at law of Christian Strahm senr late of Holmes county Ohio deceased, and Mary Strahm Widow of the said Christian Stram deceased all of Holmes county Ohio for and in consideration of the sum of one hundred dollars to them in hand paid by Christian Strahm Jr of the County of Holmes and State aforesaid, the receipt of which is hereby acknowledged have [unable to read] bargained sold remised and quit claimed, and by these presents do grant bargain sell remise and quite claim unto the said Christian Strahm Jr and to his heirs and assigns forever at our right title claim and interest to the following described lot or parcel of land situate and being in the county of Holmes and State of Ohio, to wit: Being the North West part of lot No. thirty three, in the third quarter, in Township ten of Range four lined and bounded as follows, to with: Beginning at the North West corner of said Lot, thence South ninety nine perches and twelve links to a post, Thence East Sixty nine perches and thirteen links to a post, Thence North fifty six perches to a post, Thence North Seventy six degrees East ninety Six perches and ten links to a post Thence North nineteen perches and thirteen links to a post, at the North East corner of said lot. Thence West on hundred and sixty three perches to the place of beginning containing Sixty one acres and fifty hundredth of an acre to be same more or less. Together with all and singular the heraditaments and appurtenance thereunto belonging or in any wise appertaining and the reversions remainder rents issued and profits there of and all the estate right title interest claim or demanded whatsoever of us the said Peter Lookebille and Mary his wife and John Strahm heirs at law aforesaid of Christian Strahm senr deceased and Mary Strahm widow of the said Christian Strahm senr deceased either in law or equity of in and to the above bargained premises. To Have and to hold the same to the said Christian Strahm Jr and to his heirs and assigns forever. In withness Whereof we the Said Peter Lookebille and Mary his wife and John Strahm heirs aforesaid, and Mary Strahm widow of the said Christian Strahm Deceased aforesaid, have hereunto set their hands and seals this fourth day of May AD one thousand eight hundred & forty two.

Signed Sealed acknowledgePeter Luginbuhl {seal}And delivered in presence of us}(Written in German) {seal}Samuel Robinson}(Written in German) {seal}C SmithMary her x mark Strahm {seal}[The two signature above in German are most likely those of Mary Strahm (Lookebille)and John Stram]

Uol 14 p. 361

Renow all new by these presents, that we Poter Low he bille and Mary Jort chille

Filor Tookenbucht Christian Struchm

his wife and your the time toinet law of te histian Monter sent late of Helmest ounty Oliollechased, and May Makin Theow of the bid thistion Matin deceased all of Holines accurity this, for and in consideration of the June for hundred dollars to them in hand paid by Christian Mahan the of the Countrof the fines and Male a forsaid, the noise of which is hereby as knowleded , have grasted bargained to Calmised and quit claimed, and by these presents de grant bargain setteremin and quit étaim unite the sais & hristian Strahm ge and to ties Tuis and afsigns forever all our felle claim and interest. to the following described lot or parcel of land Setuate and being in the county of Holmes and Mater of Philo, touit ; Being the North Thest part of lot No thirty three, in the third quarter, in Sounship Hen of hange four lines and bounded as follows, to init & Beginning at the North these Corner of said Sot, thence, dout timet's nine perches and twelve his hoto a post, Mane East Sighty Time pare here and Hunteen hintes to a post, Thenn North fifty sig percission post, Shence North Leventy six degrees Fast minuty this perches and ter links to a post Hunce North une ten porches and thateen links to a post, all North East corner of said lot. Heence Theat one hundred and sixte three perches to the place of beginning containing Sight one nows and fifty tunders this of an new bettie same more or left. "Agetter with alland hingulas the heraditainents and apportenances there wents belonging, or inanyurae appertaining and the reversions remainders unto ifsues and profits thereof and all the colate night little interiot claim or demand whatsoever of us the said Peter tookehille and Mary his wif which forther Straken heirs at two afousaid of Amistian Straken sees Cleased with a union of unsaid the said of a town bargained premises. Acition in Cause or equety of in and to the alow bargained premises. To Have and to tiold the same to the said & histon Shahin for and to this heirs and aprino forever, In Thitie to Where we the said Silon Tooked and Mary his wife and John thatim hers a feusaid, and Mary Atra time Widow of the said Christian Shahm Decensed of mesaid, have herebute set their Tinudo and seals this fourth day of , May Attone thousand eight hundred of forty tur Signed Scaled acknowledged Sulur Ligenbuff and delivered in presence of us Chen ty Samuel Robison

6 Smith =

Maria Maryon Start P Mary un Stratum 2--5 Eluly

3.62

The Hale of this & Coute fourth day of Man At 1842 before the Subsention a Holomes county p 3 histice of the Peace within and for said county personally appeared the dais Peter Sooke little and Many Jockelitte his wife, John Stration und . Mary Stration Mother - who signed and realed the foregoing Died and as knowledged the signing and sealing thereof to be that and and deed for the purpose therein expressed. And the said , Hory Sortebille infe of the said Peter Forhebille being by mi exemined depender and a part from her said husland, and the contents of said deed being fully made Finoun to tur by reading the same in her presence, the did declars upon such a perste examination that the did whentarity sign seal and acknowledge the prime and that she is Stitt satisfied therewith Cowen under my hand and seal the day and Joan finst alone unitten George Hunlep 1. P. Presonted for record in this office December 13461848 and Mended on the 16th of the same Month George H. Newton Recorder year first above written Christian Luginbuhl Christian Ilrahm Thow all men by these presents, that we be istion Lugin bucht and May dalena Luginbuht his wife of the county of Holmes Ohio, in consid eration of the sum of Four hundred and Seventy five Dollars in hand paid by Christian Strahm of the same place have baryained and sold and do hereby grant lorgain sell and convey unto the said Christian Stration his heirs and a joing forever, the following, presuises Situate in the county of Holmes Inviship of Walnut creek Olio, and bounded and described asfollows as follows ! Being the North part of the North half of the North thest quarter of Section five Township nine of Range four, Beginning at a Stane at the North Cast corner of sais half quarter, Shence North one half degrees West one hundred and thirty two perches and ten links to a stone Thence North eighty nime and one half degrees These twenty four perches to a Stone, Thenee North thirty three degrees Thest Sixty seven perches and twenty Curtis to a stone, Thence North cighty Thine and one half deares Theat Iwenty four perches to a stone, Thence North one half dagree Cast seven fine perches and leventy three and one half links too Stone, There wast eighter six perches and nice lin he letter place of beginning containing

Holmes County, Ohio Deeds, Microfilm Roll D-17, D-18, Vol. 13 p. 84 thru 668, Vol. 14 p. 1 thru 556, Holmes County Library, Millersburg, Ohio

Vol. 14 pp. 362 – 363

Christian Luginbuhl To Christian Strahm

Know all men by these presents that we Christian Luginbuhl and Magdalena Luginbuhl his wife of the county of Holmes Ohio, in consideration of the sum of Four hundred and Seventy five Dollars in hand paid by Christian Strahm of the same place have bargained and sold; and do hereby grant bargain sell and convey unto the said Christian Strahm his heirs and assigns forever, the following premises situate in the County of Holmes Township of Walnut Creek Ohio, and bounded and described as follows as follows: Being the North part of the North half of the North West quarter of Section five Township nine of Range four, Beginning at the Stone at the North East corner of said half quarter, Thence North one half degree West one hundred and thirty two perches and ten links to a Stone Thence North eight nine and one half degrees West twenty four perches to a Stone, Thence North thirty three degrees West Sixty seven perches and twenty links to a stone, Thence North eight nine and one half degrees West twenty four perches to a stone, Thence North one half degree East Seventy five perches and twenty three and one half links to a Stone. Thence East eighty six perches and nine links to the place of beginning containing fifty five acres more of less; To Have and to hold said premises with the appurtenances unto the said Christian Strahm his heirs and assigns forever. And the said Christian Luginbuhl for himself and heirs and assigns doth hereby covenant with said Christian Strahm his heirs and assigns that he is lawfully seized of the premises aforesaid that the premises are free and clear from all incumbrances whatsoever; and that he will forever Warrant and defend the same with the appurtenances unto the said Christian Strahm his heirs and assigns against the lawful claims of all persons whomsoever.

In Testimony, Whereof the Said Christian Luginbuhl and Magdalena Luginbuhl have hereunto set their hands and seals this Second day of October in the year of our Lord one thousand eight hundred and forty eight. Executed in presence of} Chanler Diehl} N A Joss}

The State of Ohio

Holmes County Ss} Before me N F Joss, a Notary Public in and for said county personally appeared the above named Christian Luginbuhl and Magdalena his wife and acknowledged the Signing and sealing of the written conveyance to be their voluntary act and deed: And the Said Magdalena being at the same time examined by me separate and apart from her said husband, and the contents of said instrument made known to her by me, She then declared that she did voluntarily Sign seal and acknowledge the same and that She is still satifid therewith, this 2<sup>nd</sup> day of October AD 1848.

N F Joss Not Public

Presented for record in this office December 13' 1848 and recorded on the 16' of the same month George F Newton Recorder

server in second states ported in performances and adjudice being by me exercised Separate and a far them for said herstand, and the contents of said deed being fully made timens to tur by nading the same in her presence, the did declars after such a funte examination that the did to funtarity sign seal and as humberly the same and that she is Stitt. Intiched there with Given under my hand and deal the day and four first a love wither Presented for reverding this office December 1341.1848 and nonard on the 16th of the same month George H Newton Reader Wol 14 p362 cont Christian Luginbuhl Throw all men by these presents, that we Christian Lugin bucht and Christian Strahm May doulens Ingintruht his wife of the county of Holmes Ohio, in consid eration of the sum of Four hundred and Seventy five Dollars in hand paid by Christian Stratum of the same place have bay aired and sold; and do hereby grant longin sell and convey unto the said Christian Stration his heirs and ajo you forever, the following presuises Situate in the county of Holones From hile of Walnut creek Ohis, and bounded and described as follows as follows ; Being the North part of the North half of the North West quarter of Section five Township nine of Range four, Beginning at a Stone al the North Cast corner of sais half quarter, Shence North one half degres Theat one hundred and thirty two perches and ten links to a stone There North eighty since and one half degrees Theat twenty four perclus to a Stone, Thence North thirty three degrees Thest Sixty seven perches and twenty links to a stone, Thence North eighty Prine and one half degrees Theat twenty four perches to a stone, Thence North one half degree Cast deven five perches and twenty three and one half links to a stone, Then exert eighty six perches and nine lin his totte place of beginning containing with the apportenances unto the said Christian Stration his heirs and afoigues forever. And the said Christian Luginbuhl for himself and heis doth hereby concurrent with said Christian Stration his heirs and afsi, no that he is lawfully siges of the premises aforesaid that the premises are free and clear from all incumbrances whatsoever; and that he will forever Warnant and defend the orme with the appenderionced unto the said Etnistion Strachen his heirs and afsigns against the Conful claims of all persons whomsoever

363 I'm Sestimony Il hereof, Her stories to pristion Sergintucht and May dolon Luginbucht from hereunte det their hands and Scale this decond day of Peter for in the your of our Lord one thousand eight hundred und forty eight Executed in presence of ) Eforgion Legintafti Gentes Chanter Dicht ? Eforgion Legintafti Gentes The State of Ohio Before me NY Jop, a Notary Public in and for said com Holmed county B. Before me NY Jop, a Notary Public in and for said com personally appeared the above named Christian Lugin tubil and personally appeared the above named christian Lugin tubil and Magdalend his wife and achnowledged the digining and senting of the within conveyance tobe their not untry act and deed, And the Said . Ingolalena being at the same time examined by me seperate and about from her said hursband, and the contents of said instrument made know to the how the them and that she did Wolintarily Sign seal and auknowledge the same. and that She is still satisfied It weith, this 2nd day of Catoter ASTSAS In Mand that She is still satisfied It weith, this 2nd day of Catoter ASTSAS Presented for record in this office Decenter 13H 1848 and recorded on the 16th of the same month George & Neuton Recorder Wine all men by these presents that John . Il look John M. Cock and lagdolene his wife of the county of Hormesin John Golls the Mater of Chis for and in consideration of the Jus of twenty Seven Dollars to theme in hand poid by form Golls of the Jame place the receipt where of is hereby acknowledged have given quanter targained sold receased and conveyed; and by these presents do give grant bargain sell release Convey and confirm unto the soid folin Getty and into this heirs i gene tos ad nemistrators leved a figues forever, the following described Set or parcel of land lying and Schwated in the county of Holmas and State of Pleiglowits a Fast of Catter number ten adjoining the lewi of Protin lines as follows, lo wit; Commencing at a point one rod north of the North Thest corner of in Set number lighty time in the sais town of Bestin Thenes East Time tods los come up Thenes Forth latte North line of sais not tot, Northence These tothe North Thest sourced of said Out Sty and thenes South to the places of beginning to Have and to hoter the-Said Lot or parcel of land with all and Singular the minileges und a popularances the later the attended to the tere to 1. 11

Husban	d: Peter LUGTINBUHL		LDS Ordinance Data
Die Buria Fathe	nr: d: 16 May 1794 d: 19 Mar 1826	Place: Grosshochstetten, Canton, ,Bern, Switzerland in: Place: Canton Bern, Switzerland Place: Grosshochstetten, Canton, ,Bern, Switzerland in: SCHLOSSER	Bap: End: Seal: SP:
Wif	è: Barbara LUDI		LDS Ordinance Data
Ch Die Buria	d: 27 May 1804 al: er: Andreas LUDI	<ul> <li>Place: Heimiswil, Canton Bern, Switzerland</li> <li>in:</li> <li>Place: Grosshochstetten, Canton, ,Bern, Switzerland</li> <li>in:</li> </ul>	Bap: End: SP:
CHILD	REN		LDS Ordinance Data for Children
l N E M Mar Spo	ame: Christian LUGIBUHL Born: rried: September 28, 1835 ouse: Magdalena Franz Jenny I Died:	Place: GroSshochstetten, Canton, Bern, Switzerland Place: Holmes County, OH REICHT Place:	Bap: End: SP:
F Mar Spo	ame: Anna LUGINBUHL Born: rried: February 09, 1814 ouse: Christoph WALTI Died:	Place: Place: Gros Hochstetten, Canton Bern, Switzerland Place:	Bap: End: SP:
1 Mar Spo	ame: Johannes LUGINBUHL Born: rried: ouse: Died: 12 Jan 1805	Place: Place: Place: Grosshochstetten, Canton, ,Bern, Switzerland	Bap: End: SP:
A Mar Spo	ame: David LUGINBUHL Born: 1797 rried: ouse: Died: 02 Apr 1860	Place: Place: Place:	Bap: End: SP:
1 Mar Spo	ame: Peter LUGINBUHL Born: 02 Apr 1801 rried: ouse: Died: 02 Apr 1801	Place: GroS Hochstetten, Canton Bern, Switzerland Place: Place: GroS Hochstetten, Canton Bern, Switzerland	Bap: End: SP:
E 1 Mar	ame: Peter LUGINBUHL Born: 12 Sep 1802 rried: February 10, 1824 ouse: Maria STRAHM Died: 02 Jan 1878	Place: Grosshochstetten, Canton, ,Bern, Switzerland Place: Nydegg Kirche, Bern, Switzerland Place: Trail, Holmes County, Ohio	Bap: End:

Husband:	Peter LUGTINBUHL
in:	Grosshochstetten, Canton, ,Bern, Switzerland
Died:	19 Mar 1826
in:	Grosshochstetten, Canton, ,Bern, Switzerland
Relationship with Father:	Peter Luginbuhl - Natural
Relationship with Mother:	Anna Wyss - Natural
Address and Phone(s)	

Notes

Marriage Notes

Wife:	Barbara LUDI
Born:	22 Aug 1773
	Heimiswil, Canton Bern, Switzerland
	27 May 1804
	Grosshochstetten, Canton, ,Bern, Switzerland
Relationship with Father:	Andreas Ludi - Natural
Relationship with Mother:	
Address and Phone(s)	

Notes

Child:	Christian LUGIBUHL
	GroSshochstetten, Canton, Bern, Switzerland Peter Lugtinbuhl - Natural Barbara Ludi - Natural
Address and Phone(s)	

#### Notes

Located in the Early Citizens of Holmes County: A Scrapbook, page 36-37: Christian Lugenbuhl 200 acres \$500.00 value;

Chattel Taxpayers: Christian Lugenbuhl 2 Horses -- 8 Cattle -- \$144.00 value;

Researcher's note: If the family Peter Luginbuhl family did not come to American until 1829, the this particular Christian Lugenbuhl is not the same family. If this is the same family, then Christian came ahead of his family;

Note: I believe this Christian Luginbuhl was a nephew of my Great Great Grandfather, Peter Luginbuhl. LWL

Marriage Information	
Wife:	Magdalena Franz Jenny REICHT
Married:	28 Sep 1835
Beginning status:	Married
	Holmes County, OH

Marriage Notes

Child:	Anna LUGINBUHL
Relationship with Father: Relationship with Mother:	Peter Lugtinbuhl - Natural Barbara Ludi - Natural

Address and Phone(s)

Notes

Marriage Information	
	Christoph WALTI
Married:	09 Feb 1814
Beginning status:	Married
in:	Gros Hochstetten, Canton Bern, Switzerland

Marriage Notes	
Child:	Johannes LUGINBUHL
Died: in: Relationship with Father: Relationship with Mother:	Grosshochstetten, Canton, ,Bern, Switzerland Peter Lugtinbuhl - Natural
Address and Phone(s)	
Notes	
Marriage Information	
Marriage Notes	
Child:	David LUGINBUHL
Born: Died: Relationship with Father: Relationship with Mother:	02 Apr 1860 Peter Lugtinbuhl - Natural Barbara Ludi - Natural
Burial:	Trail Swiss Cemetery, Walnut Creek Township, OH
Address and Phone(s)	
Notes	
Marriage Information	
Marriage Notes	
Child:	Peter LUGINBUHL
Born: in: Died: in: Relationship with Father: Relationship with Mother:	GroS Hochstetten, Canton Bern, Switzerland 02 Apr 1801 GroS Hochstetten, Canton Bern, Switzerland Peter Lugtinbuhl - Natural
Address and Phone(s)	
Notes	
Marriage Information	
Marriage Notes	
Child:	Peter LUGINBUHL
Born: in: Died: in: Relationship with Father: Relationship with Mother:	Grosshochstetten, Canton, ,Bern, Switzerland 02 Jan 1878 Trail, Holmes County, Ohio Peter Lugtinbuhl - Natural
Burial:	Trail Swiss Cemetery, Walnut Creek Twp, Holmes County, Ohio

Born:	12 Sep 1802
in:	Grosshochstetten, Canton, Bern, Switzerland
Died:	02 Jan 1878
in:	Trail, Holmes County, Ohio
Relationship with Father:	Peter Lugtinbuhl - Natural
Relationship with Mother:	Barbara Ludi - Natural
Burial:	Trail Swiss Cemetery, Walnut Creek Twp, Holmes County, Ohio
Census:	1850
	Holmes County Page 1142
Christening:	12 Sep 1802
	Gros Hochstette, Canton Bern, Switzerland
Address and Phone(s)	

### Notes

Miscellaneous Winesburg Church Records; Cemetery Records: Holmes County Wills; Genealogies and Census Records furnished by the Western Reserve Historical Society Page 50 list the following family, which appears Peter Luginbuel of Ohio:

Luginbuhl, Peter Born 1805: Married Maria Strahm Born June 30, 1806: Groshochstett Bern Switz: Died January 12, 1893 at the age of 86 Years: -- Church Records

1) Peter Born 1827 2) Christian Born 1831

- 3) Caroline Born 1832
- 4) Maria Born September 27, 1833
- 5) Frederick Born 1836 Married Susan Olmsted
- 6) Daniel Born March 20, 1838 -- Died 1845
- 7) Jacob Born March 17, 1840 Died Young
- 8) Rosina Born April 8, 1841 Died 1869 -- 31 years old
- 9) Josephine Caroline Born August 27, 1842 Died Young
- 10) Henrietta Born July 25, 1845 (Not located in 1850 Census, so may have died between this time;
- 11) Henrietta Sophia Born April 14, 1848 Married Jacob Amstutz

Researcher's note: Information conflicts with other information as to Peter's birth year.

The roots of Peter Luginbuel are in Germany at which time the name was spelled Luginbyhl. Petri Luginbyhl sent his children to Switzerland for religious freedom. A number of these children married Swiss, thus know as German-Swiss nationality. From Switzerland three sons and two daughters came to the United States.

An Obituaries Abstracted from Holmes County, OH Papers in Farmer Hub Office Page 49 -- Luginbuehl, Peter of Paint Twp. died January 2, 1878 -- 75 yrs: Born August 30, 1802 to America 1833 Walnut Creek Trail Cemetery.

Marriage Information	
Wife:	Maria STRAHM
	10 Feb 1824
Beginning status:	Married
in:	Nydegg Kirche, Bern, Switzerland

Marriage Notes

I	Husband: Peter LUGINBUHL		LDS Ordinance Data
	Chr: 12 Sep 1802 in: Gros He Married: 10 Feb 1824 Place: Nydegg Died: 02 Jan 1878 Place: Trail, H	ochstetten, Canton, ,Bern, Switzerland ochstette, Canton Bern, Switzerland g Kirche, Bern, Switzerland olmes County, Ohio wiss Cemetery, Walnut Creek Twp, Holmes County, Ohio	Bap: End: Seal: SP:
	Wife: Maria STRAHM		LDS Ordinance Data
	Chr: in: Died: 12 Jan 1893 Place: Trail, H	, Canton,,Bern, Switzerland Iolmes County, Ohio viss Cemetery, Walnut Creek Twp, Holmes County, Ohio	Bap: End: SP:
(	CHILDREN		LDS Ordinance Data for Children
1	Name: John Thomas LUGINBILL Born: 18 Nov 1824 Married: May 10, 1850 Spouse: Anna Elizabeth WELTY Died: 29 Jun 1897	Place: Bowil, Bern, Switzerland Place: Holmes County, OH Place: Speiser Precinct, Richardson County, Nebraska	Bap: End: SP:
	Name: Peter LUGINBYHL Born: 10 May 1827	Place: Canton Bern, Switzerland	Ban
ſ	Married: July 24, 1855 Spouse: Elizabeth REID Died: 09 Dec 1899	Place: DeKalb County, Missouri Place: Dutch Mills, AR	Bap: End: SP:
	Name: Anna LUGINBUHL Born: 24 Jun 1830 Married: Abt. 1850	Place: Bern, Switzerland Place: Holmes County, OH	Bap: End:
	Spouse: HOFMANN Married: April 23, 1851 Spouse: Gotlieb HURD	Place: Holmes County, OH	(D
	Died: Name: Christian LUGINBYHL	Place:	SP:
[	Born: 28 Mar 1832 Married: November 20, 1869 Spouse: Juretta MYERS Married: November 20, 1869 Spouse:	Place: Bern, Switzerland Place: Denton County, TX Place: Denton County, TX	Bap: End:
	Died: 21 Apr 1910	Place: Denton, Texas	SP:
,	Name: Maria LUGINBUHL Born: 23 Sep 1833 Married: November 22, 1871 Spouse: Peter GERMAN Died: 28 Jun 1915	Place: Winesburg, Holmes County, Ohio Place: Millesburg, Holmes County, OH Place:	Bap: End: SP:
	Name: Frederick LUGINBUHL Born: 30 Jan 1836	Place: Holmes County, OH	Bap:
	Married: Spouse: Susan OLMSTEAD Married: December 17, 1859 Spouse: Susan AMSTUTZ Died: 28 Jun 1915	Place: Place: Tuscarawas County, OH Place:	End: SP:
	Name: Susanna LUGINBUHL		
	Born: 1837 Married: Spouse:	Place: Winesburg, Holmes County, Ohio Place:	Bap: End:
+	Died: Bef. 1878 Name: Daniel LUGINBUHL	Place:	SP:
	Born: 20 Mar 1838 Married: Spouse:	Place: Winesburg, Holmes County, Ohio Place:	Bap: 08 Jun 1838 Winesburg End:
+	Died: 06 Nov 1845 Name: Jacob LUGINBUHL	Place: Homes County, Ohio	SP:
[	Name: Jacob LUGINBUHL Born: 17 Mar 1840 Married: Spouse:	Place: Winesburg, Holmes County, Ohio Place:	Bap: 31 May 1840 Winesburg End:

Fam	ily Group Record		
9 M	Died: 30 May 1840	Place: Winesburg, Holmes County, OH	SP:
10 F	Name: Rosina LUGINBUHL Born: 08 Apr 1841 Married:	Place: Winesburg, Holmes County, Ohio Place:	Bap: 27 Jun 1841 Winesburg End:
1	Spouse: Died: 1869	Place:	SP:
11	Name: Josephine Caroline LUGINBUHL Born: 27 Aug 1842	Place: Winesburg, Holmes County, Ohil	Bap: 18 Nov 1842 Winesburg
F	Married: Spouse:	Place:	End:
	Died: 19 Nov 1842	Place: Died Young	SP:
12	Name: Henrietta LUGIBUHL		D
F	Born: 25 Jul 1845 Married:	Place: Winesburg, Holmes County, Ohio Place:	Bap: 26 Oct 1845 Winesburg End:
	Spouse: Died: Bef. 1850	Place:	SP:
13	Name: Henrietta Sophia LUGINBUHL Born: 14 Apr 1848 Married:	Place: Winesburg, Holmes County, Ohil Place:	Bap: 12 May 1848 Winesburg End:
F	Spouse: Jacob AMSTULTZ Married: September 28, 1871 Spouse: Jacob F. UMSTED	Place: Holmes County, OH	
	Died:	Place:	SP:
14	Name: William LUGINBUHL Born: 1851	Place: Winesburg, Holmes County, Ohil	Bap:
М	Married: Spouse:	Place:	End:
	Died: Bef. 1878	Place:	SP:

Husband:	Peter LUGINBUHL
Born:	12 Sep 1802
in:	Grosshochstetten, Canton, Bern, Switzerland
Died:	02 Jan 1878
in:	Trail, Holmes County, Ohio
	Peter Lugtinbuhl - Natural
Relationship with Mother:	Barbara Ludi - Natural
Burial:	Trail Swiss Cemetery, Walnut Creek Twp, Holmes County, Ohio
Census:	1850
	Holmes County Page 1142
Christening:	12 Sep 1802
	Gros Hochstette, Canton Bern, Switzerland
Address and Phone(s)	

#### Notes

Miscellaneous Winesburg Church Records; Cemetery Records: Holmes County Wills; Genealogies and Census Records furnished by the Western Reserve Historical Society Page 50 list the following family, which appears Peter Luginbuel of Ohio:

Luginbuhl, Peter Born1805: Married Maria Strahm Born June 30, 1806: Groshochstett Bern Switz: Died January 12, 1893 at the age of 86 Years: -- Church Records

- 1) Peter Born 1827
- 2) Christian Born 1831
- 3) Caroline Born 1832
- 4) Maria Born September 27, 1833
- 5) Frederick Born 1836 Married Susan Olmsted
- 6) Daniel Born March 20, 1838 -- Died 1845
- 7) Jacob Born March 17, 1840 Died Young
- 8) Rosina Born April 8, 1841 Died 1869 -- 31 years old
- 9) Josephine Caroline Born August 27, 1842 Died Young
- 10) Henrietta Born July 25, 1845 (Not located in 1850 Census, so may have died between this time;
- 11) Henrietta Sophia Born April 14, 1848 Married Jacob Amstutz

Researcher's note: Information conflicts with other information as to Peter's birth year.

The roots of Peter Luginbuel are in Germany at which time the name was spelled Luginbyhl. Petri Luginbyhl sent his children to Switzerland for religious freedom. A number of these children married Swiss, thus know as German-Swiss nationality. From Switzerland three sons and two daughters came to the United States.

An Obituaries Abstracted from Holmes County, OH Papers in Farmer Hub Office Page 49 -- Luginbuehl, Peter of Paint Twp. died January 2, 1878 -- 75 yrs: Born August 30, 1802 to America 1833 Walnut Creek Trail Cemetery.

Marriage Information	
Wife:	Maria STRAHM
Married:	10 Feb 1824
Beginning status:	Married
in:	Nydegg Kirche, Bern, Switzerland

Marriage Notes

Wife:	Maria STRAHM
Born:	04 Jun 1806
in:	Obertol, Canton,,Bern, Switzerland
Died:	12 Jan 1893
in:	Trail, Holmes County, Ohio
Relationship with Father:	Christian Strahm - Natural
Relationship with Mother:	Marie Mauer - Natural
Burial:	Trail Swiss Cemetery, Walnut Creek Twp, Holmes County, Ohio
Address and Phone(s)	

Notes

Records listed in Trail Swiss Cemetery - Holmes County, OH

-- Amelia W. Strahm - Born: 1855 - Died: 1940

- -- Elizabeth Strahm Born: 1832 Died: 1901 -- "Mother" Wife of John Strahm
- -- John Strahm Born: 1834 Died: 1926 -- "Father", W/O Elizabeth Strahm

Child:	John Thomas LUGINBILL
	18 Nov 1824 Bowil, Bern, Switzerland
	29 Jun 1897
	Speiser Precinct, Richardson County, Nebraska
Relationship with Father:	Peter Luginbuhl - Natural

Relationship with Mother:	Maria Strahm - Natural
Burial:	30 Jun 1897
Census:	Four Mile Cemetery - Humboldt, NE 1830 Paint Twp
Address and Phone(s)	

#### Notes

The date of marriage obtain from Marriage Records of Holmes County, OH 1825 - 1865 on page 371. William may have been born before the marriage?

A records obtain by the Researcher: John Lugenbuchel of Oberthal arrived in Walnut Creek September 1832 Came with Nicholas Joss.

Holmes County, Ohio Probate Court Marriages - Microfilm In Vol. 3, page 9 -- John Lukenbill and Elizabeth Welty: May 7, 1850 -- May 13, 1852 First date may have been the marriage date and the second date the date the record was recorded. The State of Ohio Holmes County I hereby certify that on this 10th day of May AD 1850, I jointed in marriage John Lukenbill and Ann Elizabeth Welty J.G. Zahner, M.G.

#### HISTORY OF RICHARDSON COUNTY, SPICER TOWNSHIP, NE

A tall, ornate headstone, etched with age, marks the final resting place of a Nebraska pioneer named John Luginbill. He was born more than 160 years ago near Bern, Switzerland, and died June 29, 1897 in Richardson County, Nebraska.

John is buried in Four-Miles Cemetery, a picturesque setting of gentle rolling hills and valleys punctuated by timberlands that follow streams snaking their way toward the Missouri River.

The Luginbill family migrated to American in 1829. They made the Atlantic crossing in a sailing ship and the trip through the Appalachian mountains was accomplished by wagon train.

The family settled in or near Waynesburg (Stark County), Ohio, about 1830. The 1850 Federal Census of Holmes County, Ohio records the young man's age as 24 and that he was married to Elizabeth Welti. She too, was born in Switzerland and had come to America when two year's old.

Census records of 1860 show the family has moved further west to Andrews County, Missouri. This move, probably about 1853, was the next to last stop for the John Luginbill family since records show they were in Nebraska in 1856.

Note: History of Richardson County, Nebraska list the following family member at the FIRST REGISTER OF SETTLER'S CLAIM John Luginbill - October 3, 1854: Peter Luginbill - October 3, 1854: Christian Luginbill - October 3, 1854: (Peter and Christian brothers of John Luginbill).

Nebraska, still a Territory, was blessed with rich, black soil that produced abundant crops for a growing young nation. This was the end of the rainbow for John Luginbuel. Here he put down roots, and here he remained. By this time there were two new additions to the family: Elizabeth and Rosena. Older members for the family were William H., Peter, Mary C., Henrietta, and John -- for a total of seven children.

It should be said that in 1854 a settler could homestead 160 acres, live on for six months, and then buy it from the U.S. Government for \$1.25 an acre. At the time they called it preemption, and that is the road John traveled, but it wasn't an easy one.

Historians note that the frontier in those days was no place for weaklings. Only the fittest could endure the hardships, privations, and dangers of everyday living. Although friendly and helpful, the Indian was a factor.

One anecdote has it that John owned a pair of oxen he obviously had brought from Ohio. One winter day while logging. Indians made off with his one and only team. Promptly he picked up a gun and trailed them through the snow to Brownsville, Nebraska. After confronting the culprits in language they understood, they returned the oxen and John returned home.

Without question, the winter of 1854-55 was to be a hard one for the Luginbills. They lived in a log cabin in that provided few comforts, especially with seven children. The, too, the weather was harsh and provisions were scarce. The daughters learned to spin wool and weave cloth to keep the family warm. John and his sons tended the livestock in makeshift shelters and melted snow to drinking water. By springs they were ready to go into the fields.

A set back of sorts occurred a few years later when President Buchanan signed legislation requiring payment of the \$1.25 per acre that John had signed up to buy. He had no choice but to take the inheritance money and savings of the entire family to pay for the title to his 160 acres.

From that point on, however, the John Luginbill family fortunes began to look better. Besides the land John had found through homesteading rights, deals were struck with Indian Chiefs for additional acreage and, little by little, John Luginbills holding became substantial.

Meantime, the country was going through an era of turmoil and agony. They abolished slavery in 1865; The Civil War ended in April 1865 and President Lincoln was shot the same month (April 1865). Two years later (March 1867) Nebraska became the 37th State in the nation.

A deed dated January 3rd, 1868 at 11. O'clock am from A John Peavy & wife to John Luginbills for \$1000.00 description of land in Richardson County containing 160 acres. Another deed dated the same for 160 acres.

Unfortunately, they destroyed or lost censuses for 1870 as were the files for 1890.

However, we do know William H. and Peter Luginbills were married between 1877 and 1880. William married Anna Barbara Grossenbacher and Peter was wed to

Elizabeth Stalder. Each of the new families now farms their own land, possibly helped along by John.

Also, married in 1873 was Mary C. Luginbills. She wed John E. Wissler. Still at home, according to the 1880 census, are Lizzie, 18, and Rosa, 15. Another son of John Senior, born in 1859, also named John, died at an early age (no record).

A deed dated May 9, 1874 at 12 O clock from John Luginbills & his wife Anna Elizabeth for the sum or \$800.00 sold to Samuel German description of land in Richardson County containing eighty acres.

At the turn of the century, John's wife, Elizabeth was a widow. The census of the year said she raised seven children, six of them still living in 1900. She had come to the U.S. in 1834 and lived here for 66 years.

In the years preceding his death, John had considerable influence on events of Richardson County. It should be noted the he was elected as a Judges to help select the County Seat for Richardson County. He was the judge from Speiser Precinct when they named Fall City.

Marriage Information	
Wife:	Anna Elizabeth WELTY
Married:	10 May 1850
Beginning status:	Married
	Holmes County, OH

Marriage Notes Child: Peter LUGINBYHL (PETE) aka: 10 May 1827 Born: Canton Bern, Switzerland in: 09 Dec 1899 Died: Dutch Mills, AR in: Peter Luginbuhl - Natural Relationship with Father: Relationship with Mother: Maria Strahm - Natural Burial: White Rock Cemetery, Dutch Mills, AR Census: 1850

Holmes County Page 1142

#### Address and Phone(s)

#### Notes

HISTORY OF PETER LUGINBUHL

The Luginbuhl family was born near Bern, Switzerland.

The Luginbuel Family migrated to America in 1829. They made the Atlantic crossing in a sailing ship and the trip through the Appalachian mountains was accomplished by wagon train.

The family settled in or near Waynesburg (Stark County), Ohio about 1830. His father farmed, owned a saw mill, and had a lumber business.

The 1850 Federal Census of Holmes County, Ohio records the John age as 24 and he was married to Elizabeth Welti.

Pete was the more adventurous. He left home with his two brothers, John Thomas and Christian. They first settled in Andrew County, Missouri near St. Joseph.

Land Records in DeKalb County, MO dated October 8, 1851 listed Peter Luginbill and Wert /or Hert purchasing 80 acres of land described as Section 26, Township 60 and Range 33.

Instrument dated March 30,1853 and filed on February 18, 1854 Peter Luginbill and wife-(?) sold to George Taylor his land purchaed on October 8, 1851.

Circuit Court records of DeKalb County, MO list a law suit filed by Peter Luginbill suing a defendant Dauphine Perkins. This record book was lost by the County.

On March 6, 1854 Peter Luginbyhl Administrated the estate of Godlup Wert /or Hert selling his land to George Taylor of DeKalb County, MO.

First Register of Settlers' Claims on the Great Nemaha River, Nebraska, Peter Luginbill, Christian Luginbill and John Luginbill names were listed. October 3, 1854.

Peter married Elizabeth Reid on July 24, 1855 in DeKalb County, Missouri by Justices of the Peace "Simmons."

John Thomas Luginbill third child, Mary C. Luginbill was born in Andrew County, Missouri near St. Joseph.

Nebraska Census, 1855, Pawnee County, Peter Logabills, b. in Switzerland, Farmers; 1 m. 21 up.: 1f. 10up. Listed also was John Logabills, b. in Switzerland, farmers; 1 m. 21 up. and Christopher Logabills, b. in Switzerland, farmers; 1 m. 21 up.; 1f. 16 up. The enumeration was signed under oath, October 10, 1855 by James D. White. (Noted – some families here listed were living then in Richardson County.)

Nebraska Census, 1856, Richardson County, Peter Lookingbill, b. in Switzerland, farmer; 2 m. 21 up.; 1f. 16 up.; 1 f. and 16.; Salem Township.

Peter's first child, Mary Elizabeth Luginbyhl was born in Nebraska.

It was well until Pete heard about Texas. John stayed in Nebraska. Pete his wife and daughter, and Chris arrived in Bolivar, Texas in the early 1859. They not only

bought farms but helped operate the saw mill. Being master carpenters, they also help build homes, Barnes, and businesses in the new town. After Christian Luginbyhl married Juretta Myers on November 20, 1869, the Myer's family moved closer of Denton, Texas.

Pete moved to the Arkansas in 1866 Evansville area and build a home on Evansville Creek. Census records list a Luginbull, E, 43, Male, Ohio; Luginbull, M.E., 32, Female, Missouri and Luginbull, E, Female, Nebraska. From there he moved to the Cane Hill Community. He helped build the McClelland home. This home has been restored and now in excellent condition and now a historical site. From Cane Hill he moved to the Salem Springs Community near Dutch Mills, AR and built a home and a log barn. Peter was also a mineral prospector and a shaft was sunk on the mountainside near the old Salem Spring school in hopes of finding ore. This can still be seen in the underground, but ore was not found. The name Luginbyll was retained and was on his marker in the White Rock Cemetery near Dutch Mills, AR.

The spelling of the name was changed in 1900 to Luginbuel. Peter Luginbuhl name was never changed.

Marriage Information Wife: Married:	Elizabeth REID
Beginning status: in:	Married DeKalb County, Missouri
Marriage Notes	
Child:	Anna LUGINBUHL
Born: in: Relationship with Father: Relationship with Mother:	24 Jun 1830 Bern, Switzerland Peter Luginbuhl - Natural Maria Strahm - Natural
Christening:	24 Jan 1830 Bowil, Bern, Switzerland
Address and Phone(s)	
Notes Note: Children heirs on mother's	s will;
Marriage Information Husband: Married: Beginning status: in:	Gotlieb HURD 23 Apr 1851 Married Holmes County, OH
Marriage Notes	
Child:	Christian LUGINBYHL
Born: in: Died: in: Relationship with Father: Relationship with Mother:	Denton, Texas
Burial: Census: Christening:	22 Apr 1910 Bolivar Cemetery 1830 Paint Twp 08 Apr 1832 Switzerland
Address and Phone(s)	

#### Notes

Winesburg Church Records of Holmes County list Christian as being born in 1831?

History of Bolivar, Texas

COMPILED BY FRANCES SIMPSON ABELSON AND RHEBA RIPPEY MARSHALL

The town of Bolivar was laid out by Dr. Hiram Daily in 1852 and Bolivar Cemetery was established east of Main Street on high ground across a small branch, being the same site the cemetery has now occupied for some 145 years.

\_\_\_\_\_

Bolivar Cemetery is located on FM 455 northwest of Denton, Texas, via 1-35 north 12 miles to Sanger then via FM 455 west 3.7 miles. It is about 756 feet west of the northeast corner of J. B. Reed Survey A-1086 then 862 feet south; 384 feet west; 862 feet north; 384 feet east to beginning containing some 7.61 acres of land.

There are many unmarked graves; however, the earliest interment identified by a monument is of Zolly Cofer Waide (January 13, 1863--May 14, 1863). Veterans of the Mexican American War, Civil War, World War I, World War II, Korean Conflict, and Vietnam War are interred here. Other than the Government -issued markers, moments, range from the very elaborate to simple home-made tombstones and marked rocks.

Dr. Hiram Daily, who was not only a physician but also a Methodist minister and store proprietor, first established Clear Creek Settlement in a bend just south of Bolivar; but it was wiped out by black smallpox. The Cash Settlement where the stagecoach driver rested and changed horses was only a few miles north; nevertheless Dr. Daily obtained land in the southeast comer of the John Yoakum Survey that was accessible to Clear Creek about one-half mile north of his original settlement. He called the town "New Prospect". There was some dispute over the name of the town; and Ben Brown of Bolivar, Tennessee, who settled north of town near the big Chisum ranch, suggested it be named "Bolivar." An election was held to settle the matter and the Tennessee exchanged mugs of rum for votes - "Bolivar" won! Good water, plentiful timber, a scenic plateau, being closer to the County Seat, and having a local minister-preacher-store owner were all reasons for Bolivar prosper. The original town lots were on the west side of Main Street; and Dr. Hughes purchased land on the east side of Main Street, which was called the Hughes Addition to Bolivar. Today, Main Street is Highway FM 2450 while First is Highway FM 455. When Jesse Sartin moved his stagecoach stop there into a new hotel with a flowing well in the lobby and his saloon nearby, the Cash settlement became part of the Bolivar outlying community. Ed. F. Bates lists Jake Myers and Chris Luginbyhl among Bolivar pioneers "who never failed to answer the roll call in time of danger." Jacob "Jake" and Mary Lingle Myers, daughters Juretta and Delilah, along with Jake's cousin, Amos Myers, arrived in the new town in 1852-1853 from Indiana. They settled west of Bolivar. Jake died while in the Confederate Army; and his widow married cousin Amos.

Christian "Chris" and Peter "Pete" Luginbyhl were born in Switzerland but grew up in Ohio where their father farmed, owned a saw mill, and had a lumber business. Pete was the more adventurous. He and their brother John were married in Missouri then they and Chris settled near Omaha, Nebraska. All was well until Pete heard about Texas. John had seven children by then so stayed in Nebraska; but Pete, his wife and daughter, and Chris arrived in Bolivar in early 1859. They not only bought farms but helped operate the saw mill. Being master carpenters, they also helped build homes, barns, and businesses in the new town. After Christian Luginbyhl married Juretta Myers on November 20, 1869, the Myers family moved closer to Denton and Pete took his family off to the Arkansas Ozarks. Chris and Juretta settled on a farm just south of Bolivar on what is now Luginbyhl Road. Their nine children were born there as were the children of their son Philo Alexander and Vira Viola (Simpson) Luginbyhl. Some still live in the area; and a number of Luginbyhls are buried in Bolivar Cemetery.

Marriage Information	
Wife:	Juretta MYERS
Married:	20 Nov 1869
Beginning status:	Married
in:	Denton County, TX

#### Marriage Notes

Child:	Maria LUGINBUHL
in: Died:	23 Sep 1833 Winesburg, Holmes County, Ohio 28 Jun 1915 Peter Luginbuhl - Natural Maria Strahm - Natural
Christening:	20 Oct 1833 Winesburg, Holmes County, Ohio
Address and Phone(s)	

#### Notes

Holmes County, Ohio Probate Court Marriages - Microfilm

Dated November 28, 1871 a Peter German and Mary Lukenbill were legally joined in Marriage by a Minister of the Gospel. Not sure at this time if this was Maria?

Marriage Information	
Husband:	Peter GERMAN
Married:	22 Nov 1871
Beginning status:	Married
in:	Millesburg, Holmes County, OH

Marriage Notes		
Child:	Frederick LUGINBUHL	
Born: in: Died: Relationship with Father: Relationship with Mother:	30 Jan 1836 Holmes County, OH 28 Jun 1915 Peter Luginbuhl - Natural Maria Strahm - Natural	
Burial:	West Lawn Cemetery, Winesburg Paint Twp, OH	
Address and Phone(s)		
Notes		
Marriage Information Wife: Married: Beginning status: in:		
Marriage Notes		
Child:	Susanna LUGINBUHL	
Born: in: Died: Relationship with Father: Relationship with Mother:	1837 Winesburg, Holmes County, Ohio Bef. 1878 Peter Luginbuhl - Natural Maria Strahm - Natural	
Address and Phone(s)		
Notes		
Marriage Information		
Marriage Notes		
Child:	Daniel LUGINBUHL	
Born: in: Died: in: Relationship with Father: Relationship with Mother:		
Baptism: Burial:	08 Jun 1838 Winesburg, Holmes County, Ohio Trail Swiss Cemetery, Walnut Creek Twp, Holmes County, Ohio	
Address and Phone(s)		
Notes		
Marriage Information		
Marriage Notes		
Child:	Jacob LUGINBUHL	
Born: in: Died:	17 Mar 1840 Winesburg, Holmes County, Ohio 30 May 1840	

1n:	Winesburg, Holmes County, Ohio
Died:	30 May 1840
in:	Winesburg, Holmes County, OH
Relationship with Father:	Peter Luginbuhl - Natural
Relationship with Mother:	Maria Strahm - Natural

Baptism:	31 May 1840
	Winesburg, Holmes County, OH - Sponsor: Anna Luginbuhl Strahm
Burial:	Trail Swiss Cemetery, Walnut Creek Twp, Holmes County, Ohio

## Address and Phone(s)

#### Notes

**Marriage Information** 

### Marriage Notes

Child:	Rosina LUGINBUHL
in: Died:	Peter Luginbuhl - Natural
	27 Jun 1841
	Winesburg, Holmes County, OH Trail Swiss Cemetery, Walnut Creek Twp, Holmes County, Ohio

Address and Phone(s)

Notes

**Marriage Information** 

### Marriage Notes

Child:	Josephine Caroline LUGINBUHL
Born:	27 Aug 1842
in:	Winesburg, Holmes County, Ohil
Died:	19 Nov 1842
in:	Died Young
Relationship with Father:	Peter Luginbuhl - Natural
Relationship with Mother:	Maria Strahm - Natural
Baptism:	18 Nov 1842
1	Winesburg, Holmes County, OH
Burial:	Trail Swiss Cemetery, Walnut Creek Twp, Holmes County, Ohio
Address and Phone(s)	

Notes

Note: Death: young

**Marriage Information** 

### Marriage Notes

Henrietta LUGIBUHL
25 Jul 1845
Winesburg, Holmes County, Ohio
Bef. 1850
Peter Luginbuhl - Natural
Maria Strahm - Natural
26 Oct 1845
Winesburg, Holmes County, OH - Sponsor: Peter & Anna Lugibuhl 3 - Margarete Stepper
Trail Swiss Cemetery, Walnut Creek Twp, Holmes County, Ohio

ıg

Child:	Henrietta Sophia LUGINBUHL
	14 Apr 1848 Winschurg Halmas County, Ohil
	Winesburg, Holmes County, Ohil Peter Luginbuhl - Natural
Relationship with Mother:	Maria Strahm - Natural
Baptism:	12 May 1848
Burial:	Winesburg, Holmes County, OH - Sponsors: August Freidrich 2 - Anna Lugibuhl 3 - Christian Lugibuhl 4 - Susanna Wueherer Trail Swiss Cemetery, Walnut Creek Twp, Holmes County, Ohio
Address and Phone(s)	

Notes Page 54 "Thirty-five Years Ago list of marriage licenses taken from the Records of 1871" September 28. Jacob F. Umstead, Henrietta Lugenbuhl

November Peter Garman, Mary Lugenbuhl

Marriage Information	
Husband:	Jacob F. UMSTED
Married:	28 Sep 1871
Beginning status:	Married
in:	Holmes County, OH

Marriage Notes

Child:	William LUGINBUHL
Born:	1851
in:	Winesburg, Holmes County, Ohil
	Bef. 1878
Relationship with Father:	Peter Luginbuhl - Natural
Relationship with Mother:	Maria Strahm - Natural
Address and Phone(s)	
5	
Marriage Information	

Marriage Notes



The Past Lane

10353 Sterling Rd v Fredericksburg, OH 44627 330-695-2122 v pastlane@bright.net

- DATE: 31 December 2005
- **REPORT TO: Loyd Luginbuel**
- SUBJECT: Luginbuhl Family

BACKGROUND: Further research on the Peter and Maria Stram Luginbuhl family

# **OBJECTIVES:**

1. Retrieve deed / land records mentioned in last report, but not sent or transcribed.

**REPOSITORIES:** Holmes County Library, Millersburg, OH

# LIMITATIONS: None at this time

**ANALYSIS:** The deeds that were copied this time were mostly quitclaim deeds from the children of Peter Luginbuhl "selling" their property to their brother Frederick Luginbuhl. These heirs at law were scattered over the country, including Michigan, Texas and Nebraska as well as several different counties in Ohio. These are quitclaim deeds are recorded in Volume 42 pages 44 through 50.

In Volume 63, pages 142 through 145 there are more quitclaim deeds from what appears to be a second generation, perhaps some of the grandchildren of Peter Luginbuhl who had inherited a share of the property from their parent who was deceased at the time of Peter's death.

Also included is a Power of Attorney from John Luginbuhl, Richardson County, Territory of Nebraska, to Peter Luginbuhl. This POA gives Peter Luginbuhl the authority to deal with the estate of Christian Welte late of Said Holmes County deceased. This is most likely the father-in-law of John Luginbuhl as his wife's, Anna Elizabeth, maiden name was Welte.

In two deeds from December 1860 between Christian Strahm and Peter Luginbuhl, it appears that the two traded parcels of land that were next to each other. The lot that Christian Strahm sold to Peter Luginbuhl is part of the quitclaim deeds that are described above.

# **RECORDS SEARCHED**

Holmes County, Ohio Deed Books, Volumes 23, 42 and 63

The Past Lane 31 December 2005 Page 2 of 3

# **RESEARCH NOTES**

J. Lutinbuhl to P. Luginbuhl, Power of Attorney Holmes County, Ohio Deed Book Volume 23:195 Drawn 5 July 1858; recorded 17 November 1858 (See attached copy)

Luginbuhl to Strahm, Warranty Deed Holmes County Ohio Deed Book Volume 24:364 Drawn 18 December 1860; Recorded 28 December 1860 (See attached copy)

Strahm to Luginbuhl, Warranty Deed Holmes County, Ohio Deed Book Volume 24:366 Drawn 12 Dec 1860; Recorded 28 December 1860 (See attached copy)

P Luginbuhl to F Luginbuhl, Quitclaim Deed Holmes County, Ohio Deed Book Volume 42:44 Drawn 8 May 1878; Recorded 5 June 1878 (See attached copy)

Strahm to Luginbuhl, Quitclaim Deed Holmes County, Ohio Deed Book Volume 42:45 Drawn 6 April 1878, Recorded June 1878 (See attached copy)

M. Luginbuhl to F. Luginbuhl, Quitclaim Deed Holmes County, Ohio Deed Book Volume 42:46 Drawn 8 April 1878, Recorded 5 June 1878 (See attached copy)

German to Luginbuhl, Quitclaim Deed Holmes County, Ohio Deed Book Volume 42:47 Drawn 19 April 1878, Recorded 5 June 1878 (See attached copy)

Amstutz to Luginbuhl, Quitclaim Deed Holmes County, Ohio Deed Book Volume 42:48 Drawn 28 April 1878, Recorded 6 June 1878 The Past Lane 31 December 2005 Page 3 of 3

(See attached copy) J Luginbuyl to F Luginbuhl, Quitclaim Deed Holmes County, Ohio Deed Book Volume 42:48 Drawn 20 April 1878, Recorded 6 June 1878 (See attached copy)

C Luginbuyl to F Luginbuhl, Quitclaim Deed Holmes County, Ohio Deed Book Volume 42:50 Drawn 16 April 1878, Recorded 6 June 1878 (See attached copy)

Aultman & Hoffman to Luginbuhl, Quitclaim Deed Holmes County, Ohio Deed Book Volume 63:142 Drawn 11 April 1900, Recorded 13 June 1900 (See attached copy)

Hart to Luginbuhl, Quitclaim Deed Holmes County, Ohio Deed Book Volume 63:143 Drawn 19 March 1900, Recorded 13 June 1900 (See attached copy)

Moor to Luginbuhl, Quitclaim Deed Holmes County, Ohio Deed Book Volume 63:144 Drawn 20 April 1900, Recorded 13 June 1900 (See attached copy)

Stuble to Luginbuhl, Quitclaim Deed Holmes County, Ohio Deed Book Volume 63:145 Drawn 2 April 1900, Recorded 14 June 1900 (See attached copy) J. Lutinbuhl to P. Luginbuhl, Power of Attorney Holmes County, Ohio Deed Book Volume 23:195 Drawn 5 July 1858; recorded 17 November 1858

Know all men by these presents that we John Legenbeck And Anna Elizabeth Leganbeck (formerly Welte) wife of the Said John Luginbedck of the County of Richardson And Territory of Nebraska do hereby constitute and affirm Peter Leganbeck of the county of Holmes and State of Ohio an Attorney for us and in our name place and State to collect, receive, Sell convey let and take charge of all our interest and estate legal and equitable in the Estate of Christian Welte late of Said Holmes County deceased giving and granting unto my said Attorney full power and Authority to do and perform all and any act and thing whatsoever necessary to be done in and about the premises, as full to all intents and purposes as we might or could do if personally present with full power of substitution and revocation hereby ratifying and confirming all that our Said Attorney or his substitute shall lawfully do or cause to be done by virtue there of.

In testimony whereof we the Said John Legenbeck and Elizabeth Legenbeck have herein to set our hands and Seals this 5 day of July A D 1858.

Signed Sealed and Acknowledged In our presence

Wm Willis

Jofsuse Luginbuhl [signed in German] {seal} and Elizabeth Luginbuhl [signed in German] {seal} Elizabeth Rullri[?] [signed in German] {seal}

State of Missouri Buchanan County

On the 5" day of July AD 1858 before me William Ridenbaugh Clerk of the Buchanan circuit in and for Said County and State came John Legenbeak and Anna Elizabeth Legenbeck his wife who are known to me to be the persons whose names are subscribed to the above and forgoing Power of Attorney as parties thereto and acknowledge the Same to be their act and deed for the uses & purposes therein mentioned. And She the Said Anna Elizabeth Legenbek being by me made acquainted with the contents of Said Power of Attorney Acknowledged the Same to be her free act and deed without any undue influence of her husband.

{seal} Witness my hand and Seal of office this date last aforesaid.

William Ridenbaugh Clerk By R. S Monroe deputy

Presented for record Nov 15th AD 1858 and recorded on the 17<sup>th</sup> day of Same month V. B. Raiff, Recorder Holmes Co Ohio

Luginbuhl to Strahm, Warranty Deed Holmes County Ohio Deed Book Volume 24:364 Drawn 18 December 1860; Recorded 28 December 1860

Know all Men by these presents that we Peter Luginbuhl and Mary Luginbuhl his wife of the county of Holmes and State of Ohio in consideration of the Sum of Fifty five dollars in hand paid by Christian Strahm of the County of Holmes and State of Ohio have bargained and Sold and do hereby grant bargain Sell and convey unto the Said Christian Strahm his heirs and assigns forever the following premises Situated in the County of Holmes and the State of Ohio and bounded and described as follows. It being a part of Lot No thirty three in the third quarter in township ten and range four commencing eighty one perches and six links east of the South west corner of Said lot No 33 on the line. Thence north twenty nine degrees west eighteen perches to the beginning place thence North twenty nine degrees west twenty four perches and sixteen links thence north fifty four and one half degrees east forty seven perches along the road. Thence South Seventy Seven degrees west thirty eight perches and twenty links. Thence South thirty perches and six links thence South forty nine degrees east fifteen perches the whole forming two triangles and an[d] estimated to contain Two acres and Seventy eight hundredth of an acre be the Same more of less. To have and hold Said premises with the appurtenances with the Said Christian Strahm his heirs and assigns forever. And the Said Peter Luginbuhl and Mary Luginbuhl for themselves and heirs doth hereby convenant with the Said Christian Strahm his heirs and assigns that they are lawfully serzes[?] of this premises that the premises are free and clear from all incumbrances whatsoever and that they will forever warrant and defend the Same with the appurtenances unto the Said Christian Strahm his heirs and assigns against the lawful claim of all persons whomsoever. In testimony whereof we have herewith Set our hands and Seals this 18h day of December AD 1860.

Executed in the presence of Frederick Luginbuhl W F Joss

Peter Luginbuhl {seal} Mary Luginbuhl {seal}

The State of Ohio Holmes County SS

Before me W F Joss a Notary Public in and for Said county personally appeared the above named Peter Luginbuhl and Mary Luginbuhl his wife and acknowledge the signing and sealing of the above conveyance to be their voluntary act and deed and the Said Mary Luginbuhl being at the Same time apprised of by me separate and apart from her Said husband and the contents of Said instrument made known to her by me She then declared that she did voluntarily Sign Seal and Acknowledged the same and that she is still satisfied therein this 18<sup>d</sup> day of December AD 1860.

W F Joss Notary Public {Seal}

Presented for record Dec 21" 1860 and recorded Dec 28" 1860 A J Bill Recorder Strahm to Luginbuhl, Warranty Deed Holmes County, Ohio Deed Book Volume 24:366 Drawn 12 Dec 1860; Recorded 28 December 1860

Know all men by these presents that we Christian Strahm and Mathilda Strahm his wife of the county of Holmes and State of Ohio in consideration of the Sum of fifty dollars in hand paid by Peter Luginbuhl of the county of Holmes and State of Ohio have bargained and Sold and do hereby grant bargain Sell and convey unto the said Peter Luginbuhl his heirs and assigns forever the following premises situate in the county of Holmes in the State of Ohio and County and described as follows Being a part of Lot No thirty four in the third quarter in township No ten & range four: Commencing four perches north of the South east corner of Said lot No 34.on the line thence north twenty seven perches. Thence South seventy three degrees west twelve perches; thence South twenty Seven perches to the South line thence north Seventy three degrees east twelve perches to the place of beginning containing two acres more or less. To have and to hold Said premises with the appurtenances unto the Said Peter Luginbuhl his heirs and assigns forever.

And the Said Christian Strahm and Mathilda Strahm for themselves and Heirs doth hereby convenant with the said Peter Luginbuhl his heirs and assigns that they are lawfully serzed of the premises that the premises are free and clear from all incumbrances whatsoever and that they will forever warrant and defend the same with the appurtences with the said Peter Luginbuhl his heirs and assigns against the lawful claims of all persons whomsoever. In testimony whereof we have hereunto set out hands and Seals this 12' day of December AD 1860.

Executed in the presence of Frederick Luginbuhl} W F Joss

Christian Strahm {seal} Matilda Strahm {seal}

# The State of Ohio Holmes Co SS

Before me W F Joss a Notary Public in and for Said County personally appeared the above named Christian Strahm and Matilda Strahm his wife and acknowledge the Signing and sealing of the above conveyance to be their voluntary act and deed and the Said Mathilda Strahm being at the same time examined by me separate and apart from her Said husband and the contents of Said instrument made known to her by me. Se then declared that She did voluntarily Sign Seal and acknowledge the same and that She is Sill Satisfied therewith this 12" day of December AD 1860.

W F Joss Notary Public {Seal}

Presented for Record Dec 21" 1860 and recorded Dec 28" 1860 A J Bill recorder P Luginbuhl to F Luginbuhl, Quitclaim Deed Holmes County, Ohio Deed Book Volume 42:44 Drawn 8 May 1878; Recorded 5 June 1878

Know all Men by these Presents, That Peter Luginbuhl Jr and Elizabeth Luginbuhl his wife of the County of Washington and State of Arkansas legal heirs & representatives of Peter Luginbuhl late of Holmes Co. O deceased in consideration of the sum of four hundred fifty nine 25/100 Dollars, in hand paid by Fredrick Lugunbuhl of the County of Holmes and State of Ohio do hereby REMISE, RELEASE, AND FOREVER QUIT-CLAIM unto the said Fredrick Luginbuhl his heirs and assigns, forever, al our TITLE, INTEREST, AND ESTATE, legal and equitable, in the following premises, with the appurtenances, situate in the County of Holmes and State of Ohio, and bounded and described as follows:

Being the east part of Military lot No 33.  $3^{d}$  quarter township 10 & range 4' Commencing at the South east corner of Said lot thence west 93 perches & 12 links to a post on the South line of Said lot thence North 67 perches to a post, thence north 54° east one hundred perches to a post on the North line of same lot thence east 112 perches to the North east corner of Same lot, thence South one hundred perches to the place of beginning contain forty one 97/100 acres be the Same More or less. Also the west part of lot no 32 Commencing at the Southwest corner thence North 100 perches to the Northwest corner of said lot thence 60 perches & 20 links to a post on the north line of lot 960 32 thence South 56 perches & 12 links to a post thence North 70 1/2° East 33 perches & 12 links to a post on the South line of lot No 32 thence west 25 perches to a post on the South line of Same lot 96032, thence North 20 perches to a post thence west 56 perches to a post thence South 20 perches to a post on the South line of Same lot 96032, thence North 20 perches to a post thence west 43 perches to a post thence South 20 perches to a post on the South line of Same lot 96032, thence North 20 perches to a post thence west 43 perches to the place of beginning containing fifty four acres more or less.

Also the Southeast part of lot No 34. Commencing at the Southeast corner of said lot thence west 12 perches to a post on the South line, thence North 27 perches to a post thence North 73°East 12 perches to a post on the east line of said lot No 34. Thence South 31 perches to the place of beginning Containing two 17/100 acres more or less.

Also the Southwest part of lot No 31. Commencing at the Southwest corner of Said lot thence North 4 perches to a post on the west line of Same lot No 31 thence South 68 1/4° East 11 perches & 17 links to a post on the South line of Same lot 31. thence west 10 perches & 24? Links to the place of beginning containing fourteen hundredths of an acre more or less.

The whole of the above described & hereby conveyed tracts of land are estimated to contain ninety Eight 28/100 acres of land be the Same more or less. A certain right of way on lot 760 32 (on 57 acre tract) as described in a deed from John Strahm Jr to Peter Lugenbuhl dated december 9<sup>th</sup> 1899 and recorded in Millersburg in Vol 10 Page 397 is herby and herein Excepted

IN TESTIMONY WHEREOF, They have hereunto set their hands and seals this 8" day of May A.D. 1878 EXCUTED IN THE PRESENCE OF in German Peter Luginbuhl {seal} A S Gregg Elisabeth Luginbuhl {seal} H S Crouck

# Arkansas

THE STATE OF <del>OHIO</del> Washington County, ss. Before me, A clerk of the County Court in and for said County, personally appeared the above named Peter Luginbuhl Jr. and Elizabeth Luginbuhl his wife, and acknowledge the signing and sealing of the above conveyance to be their voluntary act and deed; and the said Elizabeth Luginbuhl being at the same time examined by me, separate and apart from her said husband, and the contents of said instrument made known to her by me, she then declared that she did voluntarily sign, seal and acknowledge the same, and that she is still satisfied therewith; this 8" day of May A.D. 1878

Received for Record June 4" 1878 Recorded June 5" 1878 J D Shrimplin Recorder P R Smith Clerk County Court Washington County, Arkansas Strahm to Luginbuhl, Quitclaim Deed Holmes County, Ohio Deed Book Volume 42:45 Drawn 6 April 1878, Recorded June 1878

Know all Men by these Presents, That John Strahm Jr. deceased to John Strahm Sr. and Elizabeth Strahm his wife, of the County of Holmes and State of Ohio in consideration of the sum of one dollars, in hand paid by the heirs of Peter Luginbuhl deceased late of the County of Holmes and State of Ohio do hereby REMISE, RELEASE, AND FOREVER QUIT-CLAIM unto the said Peter Luginbuhl heirs ad heirs and assigns, forever, all their TITLE, INTEREST, AND ESTATE, legal and equitable, in the following premises, with the appurtenances, situate in the County of Holmes and State of Ohio, and bounded and described as follows: Being especially a certain reservation privileges and rights concerning certain claim and race to a certain Sawmill (at the time in paint township in Said Holmes County and ?now tirn? Away) all of which is fully described in a deed made by John Strahm Jr. to said Peter Luginbuhl above named dated December 9" AD 1844, and recorded in Millersburg Holmes Co. O. in vol 10. Page 397. April 26" 1845 and all of Said described reservation privileges and rights are hereby bhe the above grantors Successors to Said John Strahm jr. Remised Released and forever quite claimed unto the Said heirs of Said Peter Luginbuhl deceased and their heirs and assigns.

IN TESTOMONY WHEREOF, they have hereunto set their hands and seal this 6" day of April A.D. 1878 EXECUTED IN THE PRESENCE OF John Strahm {seal}

Elizabeth her X mark Strahm {seal}

Maria Luginbuhl N F Joss

THE STATE OF OHIO, Holmes County, ss Before me, a Notary Public in and for said County, personally appeared the above named John Strahm Jr and Elizabeth Strahm his wife, and acknowledge the signing and sealing of the above conveyance to be their voluntary act and deed; and the said Elizabeth Strahm being at the same time examined by me, separate and apart from her said husband, and the contents of said instrument made known to her by me, she then declared that she did voluntarily sign, seal, and acknowledge the same, and that she is still satisfied therewith; this 8" day of April A.D. 1878.

Received for Record June 4" 1878 Recorded June 1878 J D Shrimplin Recorder N F Joss Not Public

M. Luginbuhl to F. Luginbuhl, Quitclaim Deed Holmes County, Ohio Deed Book Volume 42:46 Drawn 8 April 1878, Recorded 5 June 1878

Know all Men by these Presents, That Mary Luginbuhl Widow of and Peter Luginbuhl (deceased), his wife, of the County of Holmes and State of Ohio in consideration of the sum of Sixteen hundred Eight 22/100 Dollars, in hand paid by Fredrick Luginbuhl of the County of Holmes and State of Ohio do hereby REMISE, RELEASE, AND FOREVER QUIT-CLAIM unto the said Frederick Luginbuhl his heirs and assigns, forever, all her life dower TITLE, INTEREST, AND ESTATE, legal and equitable, in the following premises, with the appurtenances, situate in the County of Holmes and State of Ohio, and bounded and described as follows:

Being the East part of Military Lot No 33. 3<sup>rd</sup> quarter & 10<sup>th</sup> township & 4"Range Commencing at the South east corner of Said lot thence west 93 perches & 12 links to a post on the South line of Said lot thence North 37 perches to a post, thence North 54° east one hundred perches to a post on the north line of same lot thence east 12 perches to the northeast corner of same lot thence South one hundred perches to the place of beginning containing forty one 97/100 acres more or less. Also, the west part of lot No 32. Commencing at the South west corner thence North 100 perches to the north west corner of Said lot thence east 60 perches and 20 links to a post on the north line of lot no 32 thence South 56 perches & 12 links to a post on the South line of lot no 32 thence south 52 perches to a post on the South line of lot no 32 thence west 56 perches to a post, thence South 20 perches to a post on the South line of lot No 32 thence west 43 perches to the place of beginning Containing fifty four acres more or less.

Also the South East part of lot No 34. Commencing at the South east corner of said lot thence west 12perches to a post on the South line thence North 27 perches to a post; thence North 73° east 12 perches to a post on the east line of lot no 34, thence South 31 perches to the place of beginning containing two & 17/100 acres more or less

Also the Southwest part of lot No 31. Commencing at the Southwest corner of Said lot thence North 4perches to a post on the west line of lot No 31. thence South 68 1/4° east 11 perches and 17 links to a post on the Southline of same lot No 31, thence west 10 perches and twenty four links to the place of beginning Containing fourteen hundredths of an acre more or less

The whole of the above described and hereby conveyed tracts of land all estimated to contain ninety Eight 28/100 acres of land be the Same more or less.

A certain right of way on lot No 32, (on 59 acre tract) as described in a deed from John Strahm jr. to Peter Luginbuhl dated December 9" 1844, and recorded in Millersburg in Vol 10. page 397 is hereby and herein excepted

IN TESTIMONY WHEREOF, She has hereunto set her hand and seal this 8" day of April A.D. 1878

EXECUTED IN THE PRESENCE OF John Strahm Jr N F Joss in German Mary Luginbuhl {seal}

THE STATE OF OHIO, Holmes County, ss Before me, a Notary Public in and for said County, personally appeared the above named Mary Luginbuhl acknowledged the signing and sealing of the above conveyance to be her voluntary act and deed: this 8" day of April A.D. 1878 Received for Record June 4" 1878 N F Joss Recorded June 5" 1878 Not Public J D Shrimplin Recorder German to Luginbuhl, Quitclaim Deed Holmes County, Ohio Deed Book Volume 42:47 Drawn 19 April 1878, Recorded 5 June 1878

Know all Men by these Presents, That Peter German and Mary German his wife, of the County of Van Wert and State of Ohio Legal Heirs of Peter Luginbuhl late of Holmes Co Ohio deceased in consideration of the sum of four hundred fifty nine 25/100 Dollars, in hand paid by Frederick Luginbuhl of the County of Holmes and State of Ohio do hereby REMISE, RELEASE, AND FOREVER QUIT-CLAIM unto the said Frederick Luginbuhl his heirs and assigns, forever, and all our TITLE, INTEREST, AND ESTATE, legal and equitable, in the following premises, with the appurtenances, situate in the County of Holmes and State of Ohio, and bounded and described as follows:

Being the east part of Military lot 71033.3<u>d</u> quarter 10" township & 4" range Commencing at the South east corner of said lot thence west 93. perches & 12 links to a post on the South line of Said lot, thence North 37 perches to a post, thence North 54° East one hundred perches to a post on the North line of same lot thence east 12 perches to the South east corner of Said lot then South one hundred perches to the place of beginning containing forty one 97/100 acres more or less. Also the west part of lot No 32 Commencing at the Southwest corner, thence North 100 perches to the Northwest corner of Said lot, thence East 60 perches & 20 links to a post on the North line of lot No 32. thence South 56 perches & 12 links to a post thence North 70 1/2° East 33 perches & 12 links to a post on the South line of lot No 32, thence west 25 perches to a post on the South line of Same lot No 32. thence South 50 perches to a post on the South line of lot No 32, thence west 57, perches to a post thence South 20 perches to a post on the South line of Same lot thence west 43 perches to the place of beginning Containing fifty four acres more or less.

Also the South East part of lot No 34 Commencing at the South east corner of Said lot, thence west 12 perches to a post on the South line thence north 27 perches to a post, thence north 73° east 12 perches to a post on the east line of Same lot thence South 31 perches to the place of beginning containing two 17/100 acres more or less.

Also the Southwest part of lot No 31. Commencing at the Southwest corner of Said lot thence North 4 perches to a post on the West line of Said lot thence South 68 1/4° east 11 perches & 17 links to a post on the South line of Same lot. Thence West 10 perches & 24 links to the place containing fourteen hundredth of an acre more or less.

The whole of the above described & hereby conveyed tracts of land are estimated to contain ninety Eight 28/100 acres of land be the Same more or less.

A certain right of way on lot No 32 (on 59 acre tract) as described in deed from John Strahm Jr to Peter Luginbuhl dated December 9" 1844 and recorded in Millersburg in Vol 10. page 397 is hereby and herein Excepted.

IN TESTIMONY WHEREOF, they have hereunto set their hands and seals this nineteenth day of April A.D. 1878 EXECUTED IN THE PRESENCE OF Peter German {seal} Davis Johnson in Dutch Mary German {seal} M E Johnson THE STATE OF OHIO, Van Wert County, ss Before me a Notary Public in and for said County, personally appeared the above named Peter German and Mary German his wife, and acknowledged the signing and sealing of the above conveyance to be their voluntary act and deed; and the said Mary German being at the same time examined by me, separate and apart from her said husband, and the contents of said instrument made know to her by me, she then declared that she did voluntarily sign, seal, and acknowledge the same, and that she is still satisfied there with; this 19" day of April A.D. 1878

Received for Record June 4" 1878 Recorded June 5 1878 Davis Johnson Notary public Vanwert County Ohio Amstutz to Luginbuhl, Quitclaim Deed Holmes County, Ohio Deed Book Volume 42:48 Drawn 28 April 1878, Recorded 6 June 1878

Know all Men by these Presents, That Jacob Amstutz and Henrietta Amstutz his wife, of the County of Isabella and State of Michigan legal heirs and representatives of Peter Luginbuhl late of Holmes Co Ohio deceased in consideration of the sum of four hundred fifty and 25/100 Dollars, in hand paid by Frederick Luginbuhl of the County of Holmes and State of Ohio do hereby REMISE, RELEASE, AND FOREVER QUIT-CLAIM unto the said Frederick Lubenbuhl his heirs and assigns, forever, all our TITLE, INTEREST, AND ESTATE, legal and equitable, in the following premises, with the appurtenances, situate in the County of Holmes and State of Ohio, and bounded and described as follows:

Being the east part of Military lot 71033.3d quarter 10" township 9" range Commencing at the South east corners of said lot thence west 93 perches & 12 links to a post on the South line of Said lot thence North 67 perches to a post thence North 54° east one hundred perches to a post on the north line of Same lot, thence east 12 perches to the north east corner of Said lot thence South one hundred perches to the place of beginning containing forty one 97/100 acres more or less. Also the west part of lot No 32 Commencing at the South west corner thence North 100 perches to the North west corner of Said lot thence east 60 perches & 20 links to a post on the South line of Same lot thence South 56 perches & 12 links to a post thence North 70 1/2° east 33 perches & 12 links to a post, thence South 52 perches to a post on the South line of Same lot thence west 25 perches to a post on the South line of Same lot, thence South 20 perches to a post on the South line of Same lot, thence South 20 perches to a post on the South line of Same lot, thence South 20 perches to a post on the South line of Same lot, thence South 20 perches to a post on the South line of Same lot thence west 56 perches to a post, thence South 20 perches to a post on the South line of Same lot, thence west 43 perches to the place of beginning containing fifty four acres more or less

Also the Southeast part of lot No 34. Commencing at the Southeast corner of Said of Said [*sic*] thence west 12 perches to a post on the South line thence North 27 perches to a post thence North 73° east 12 perches to a post on the east line of Same lot thence South 31 perches to the place of beginning containing two 17/100 acres more or less.

Also the Southwest part of lot No 31. Commencing at the Southwest corner of Said lot thence North 4 perches to a post on the west line of lot No 31 thence South 68 1/4° east 11 perches & 17 links to a post on the South line of Said lot no 31. thence west 10 perches & 24 links to the place of beginning containing fourteen hundredth of an acre more or less

The whole of the above described and hereby conveyed tracts of land are estimated to contain ninety Eight 28/100 acres more or less. A certain right of way on lot no 32 (on 59 acre tract) as described in a deed from John Strahm to Peter Lugenbuhl dated December 9" 1844, and recorded in Millersburg in Vol 10 Page 397 is hereby and herein excepted.

## State of Michigan, County of Isabella ss

I John W Hand Clerk of Said County and Clerk of the Circuit Court of the county aforesaid which is a Court of record having a seal do hereby certify that C A Brown whose name is subscribed to the certificate or proof of acknowledgement of the annexed instrument and therein written was at the time of taking Such proof or acknowledgement a notary public in and for Said county duly commissioned and qualified and duly authorized to take the Same And further that I am acquainted with the hand writing of Such notary public and verify believe that the Signature to the Said certificate or proof of acknowledgement is Genuine I further certify that Said instrument is executed and acknowledged according to the laws of this State. In testimony whereof I have hereunto Set my hand and affixed the Seal of Said court and county at Mt plesant this 25" day of april AD 1878 John W Hand Clerk

IN TESTIMONY WHEREOF, they have hereunto se their hands ands [sic] seal this 25" day of April A.D. 1878

EXECUTED IN THE PRESENCE OF Alexander Myers C Brown

Jacob Amstutz {seal} Henriet Amstutz {seal}

# Michigan

THE STATE OF <del>OHIO</del> Isabelle County, ss. Before me, Notary Public in and for said County, personally Appeared the above named Jacob Amstutz and Henratta Amstutz his wife, and acknowledged the signing and sealing of the above conveyance to be their voluntary act and deed: and the said Henrietta Amstutz being at the same time examined by me, separate and apart from her said husband, and the contents of said instrument made known to her by me, she then declared that she did voluntarily sign, seal, and acknowledge the same and that she is still satisfied therewith; this 25 day of April A.D. 1878

Received for Record June 4" 1887 Recorded June 6" 1878 J D Shrimplin Recorder C A Brown Notary Public J Luginbuyl to F Luginbuhl, Quitclaim Deed Holmes County, Ohio Deed Book Volume 42:48 Drawn 20 April 1878, Recorded 6 June 1878

Know all Men by these Presents, That John Luginbuhl and Elizabeth Luginbuhl his wife, of the County of Richardson and State of Nebraska legal heirs & representatives of Peter Luginubhl late of the county of Holmes Ohio deceased in consideration of the sum of four hundred fifty nine 25/100 Dollars, in hand paid by Frederick Luginbuhl of the County of Holmes and State of Ohio do hereby REMISE, RELEASE, AND FOREVER QUIT-CLAIM unto the said Frederick Luginbuhl his heirs and assigns, forever, al their TITLE, INTEREST, AND ESTATE, legal and equitable, in the following premises, with the appurtenances, situate in the County of Holmes and State of Ohio, and bounded and described as follows:

Being the east part of Military lot No 33-3d quarter 10 township & 4" Range Commencing at the South west corner of Said lot thence west 93 perches & 12 links to a post on the South line of Said lot thence North 37 perches to a post thence North 59° East one hundred perches to a post on the north line of Same lot. Thence east 12 perches to the North east corner of Same lot thence South one hundred perches to the place of beginning forty one 97?100 acres more or less. Also the west part of lot No 32 Commencing at the South west corner thence North 100 perches to the north west corner of Said lot, thence East 60 perches & 20 links to a post on the north line of lot No 32 thence South 56 perches & 12 links to a post thence North 70 1/2° East 33 perches & 12 links to a post, thence South 52 perches 60 a post on the South line of Same lot, thence west 25 perches to a post on the South line of Same lot, thence North 20 perches to a post, thence west 56 perches to a post, thence South 20 perches to a post on the South line of Same lot thence west 43 perches to the place of beginning containing fifty four acres more or less. Also the South east part of lot No 34 Commencing at the South east corner of Said lot thence west 12 perches to a post on the South line thence North 27 perches to a post. Thence north 73° East 12 perches to a post on the east line of Same lot thence South 31 perches to the place of beginning Containing two 17/100 acres more or less.

Also the South west part of lot No 31 Commencing at the South west corner of Said lot thence North 4 perches to a post on the west line of lot No. 31. thence South 68 1/4° east 11 perches & 17 links to a post on the South line of Same lot No 31 thence west 10 perches & 24 links to the place of beginning containing fourteen hundredths of an acre more or less.

The whole of the above described and hereby conveyed tracts of land are estimated to Contain ninety Eight 28/100 acres be the Same more or less.

A certain right of way on lot 32 (on 54 acre tract) as described in a deed from John Strahm Jr to Peter Luginbuhl dated December 9" 1844 & Received in Millersburg in Vol 10' Page 397, is hereby and herein excepted.

IN TESTIMONY WHEREOF, they have hereunto set their hands and seals this 20" day of April A.D. 1878

EXECUTED IN THE PRESENCE OF O L Pinker M W Wallace in german John Luginbuhl {seal} Elisabeth Luginbuhl {seal} Nebraska

THE STATE OF OHIO, Richardson County, ss. Before me, a Notary Public in and for said County, personally appeared the above named John Luginbuhl and Elisabeth Luginbuhl his wife, and acknowledged the signing and sealing of the above conveyance to be their voluntary act and deed; and the said Elisabeth Luginbuhl being at the same time examined by me, separate and apart from her said husband, and the contents of said instrument made known to her byme, she then declared that she did voluntarily sign, seal, and acknowledge the same, and that she is still satisfied therewith: this 20" day of "April A.D. 1878

Received for Record June 4" 1878 Recorded June 6" 1878 J D Shrimplin Recorder O. J Pinker Notary Public C Luginbuyl to F Luginbuhl, Quitclaim Deed Holmes County, Ohio Deed Book Volume 42:50 Drawn 16 April 1878, Recorded 6 June 1878

Know all Men by these Presents, That Christian Luginbuhl and Juretta Luginbuhl his wife, of the County of Danton and State of Texas legal heirs and representatives of Peter Lugenbuhl last of Holmes Co Ohio deceased in consideration of the sum of four hundred fifty nine 25/100 Dollars, in hand paid by Frederick Luginbuhl of the County of Holmes and State of Ohio do hereby REMISE, RELEASE, AND FOREVER QUIT-CLAIM unto the said Frederick Luginbuhl his heirs and assigns, forever, all our TITLE, INTEREST, AND ESTATE, legal and equitable, in the following premises, with the appurtenances, situate in the County of Holmes and State of Ohio, and bounded and described as follows:

Being the east part of Military lot no 33 3<u>d</u> quarter & 10 township & 4" range Commencing at the South east corner of Said lot thence west 93 perches & 12 links to a post on the South line of Said lot thence North 37 perches to a post thence north 54° east on hundred perches to a post on the north line of Said lot, thence east 12 perches to the North East corner of Said lot thence South one hundred perches to the place of beginning containing forty one acres & 97/100 of an acre be the Same more or less.

Also the west part of lot no 32 Commencing at the Southwest corner thence north 100 perches to the north West corner of Said lot thence east 60 perches and 20 links to a post on the north line of Same lot No 32 thence South 56 perches & 12 links to a post thence North 70 1/2° East 33 perches & 12 links to a post thence South 52 perches to a post on the South line of lot no 32. thence west 25 perches to a post on the South line of Same lot no 32 thence north 20 perches to a post thence South 20 perches to a post on the South line of lot no 32 thence west 56 perches to a post thence South 20 perches to a post on the South line of lot no 32 thence west 43 perches to the place of beginning containing fifty four acres more or less.

Also the Southeast part of lot No 34. Commencing at the Southeast corner of Said lot thence west 12 perches to a post on the South line thence north 27 perches to a post: thence north 73° east 12 perches to a post on the east line of lot no 34. thence South thirty one perches to the place of beginning containing two 17/100 acres more or less.

Also the Southwest part of lot No 31. Commencing at the Southwest corner of Said lot thence north 4 perches to a post on the west line of Said lot no 31. thence South 68 1/4° east 11 perches and 17 links to a post on the South line of Same lot No 31 thence west 10 perches & 34 links to the place of beginning containing fourteen hundredth of an acre more or less.

The whole of the above described tracts of land all estimated to contain ninety Eight 28/100 acres of land be the Same more or less

A Certain right of way on lot No 32 (on 54 acre tract) as described in a deed from John Strahm Jr to Peter Luginbuhl dated December 9" 1844 and Recorded in Millersburg in vol 10 Page 397 is hereby and herein excepted.

IN TESTIMONY WHEREOF, they have hereunto set their hands and seals this 16" day of May A.D. 1878

EXECUTED IN THE PRESENCE OF N Smith Thomas Crawford C Luginbuhl {seal} Juretta Luginbuhl {seal} Texas

THE STATE OF OHIO Danton County, ss Before me a Notary Public in and for said County, personally appeared the above name Christian Luginbuhl and Juretta Luginbuhl his wife, and acknowledge the signing and sealing of the above conveyance to be their voluntary act and deed: and the said Juretta Luginbuhl being at the same time examined by me, separate and apart from her said husband and the contents of said instrument made known to her by me, she then declared that she did voluntarily sign, seal and acknowledge the same, and that she is still satisfied therewith; this 16" day of May A.D. 1878

Received for Record June 4" 1878 Recorded June 6" 1878 J D Shrimplin Recorder. Ielade Griffith Notary Public Aultman & Hoffman to Luginbuhl, Quitclaim Deed Holmes County, Ohio Deed Book Volume 63:142 Drawn 11 April 1900, Recorded 13 June 1900

Know all Men by these Presents, That We Matilda Aultman and G. J. Hoffman and Lulu Huffman his wife, of the County of Holmes and State of Ohio in consideration of the sum of one Hundred and Eighty two Dollars in hand paid by Frederick Luginbyhl of the County of Holmes and State of Ohio do hereby Remise, Release and Forever Quit-Claim unto the said Frederick Luginbyhl his heirs and assigns, forever, all their Title, Interest and Estate, legal and equitable in the following premises, with the appurtenances, situate in the County of Holmes and State of Ohio, and bounded and described as follows:

Being the East part of Military Lot No 33. 3<u>d</u> quarter Township 10 & Rang 4 Commencing at the South East corner of Said Lot thence West 93 perches 12 links to a post on the South line of Said Lot thence North 37 perches to a post. Thence North 54° Est one hundred perches to the place of beginning containing Forty one 97/100 acres be the Same more or less. Also the West part of Lot No 32. Commencing at the South West Corner thence North 100 perches to the North West corner of Said Lot. Thence East 60 perches & 20 links to a post on the North line of Lot No 32, thence South 56 perches & 12 links to a post, thence North 70 1/2° East 33 perches & 12 links to a post; thence South 52, perches to a post on the South line of Lot No 32. thence West 25 perches to a post on the South line of Same lot No 32. thence North 20 perches to a post. thence west 50 perches to a post. Thence South 20 perches to a post on the South line of lot No 32 thence West 43 perches to the place of beginning containing Fifty Four acres more or less.

Also the South East part of Lot No 34, Commencing at the South East corner of Said lot thence west 12 perches to a post on the South line. Thence North 27 perches to a post. North 73° East 12 perches to a post on the East line of Said Lot No 34. thence South 31 perches to the place of beginning Containing two 17/100 acres more or less.

Also the South West Corner of Lot No 31. Commencing at the South West Corner of Said Lot. Thence North 4 perches to a post on the West line of Same Lot No 31. Thence South 68 <sup>1</sup>/<sub>4</sub>° East 11 perches & 17 links to a post on the South line of Same Lot 31. thence West 10 perches & 234 links to the place of beginning containing fourteen hundredths of an acre more or less.

The whole of the above described & hereby conveyed tracts of land are estimated to contain Ninety Eight 28/100 acres of land be the Same more or less.

A Certain right of way on Lot No 32. (On 54 acre tract) as described in a deed from John Strahm Sr. to Peter Luginbyhl dated December the 9" 1844, and Recorded in Millersburg in Vol 10 Page 397, is hereby and herein excepted.

In Testimony Whereof, We have hereunto set our hands and seals this 11" day of April A. D. 1900

EXECUTED IN PRESENCE OF E. E. Olmstead George Leyman Lulu Hoffman {SEAL} Matilda Aultman {SEAL} G. J. Hoffman {SEAL} THE STATE OF OHIO, Homes County, ss Before me, a Notary Public in and for said County,<br/>personally appeared the above named Matilda Aultmann and G. J. Hoffman and Lulu Hoffman<br/>his wife and acknowledged the signing and sealing of the above conveyance to be their voluntary<br/>act and deed this 11" day of April A. D. 1900<br/>Received for Record at 9 o'clock A.M. June 5" 1900<br/>E. E. Olmstead<br/>Notary PublicRecorded June 13" 1900E. E. Olmstead<br/>Notary Public

Hart to Luginbuhl, Quitclaim Deed Holmes County, Ohio Deed Book Volume 63:143 Drawn 19 March 1900, Recorded 13 June 1900

Know all Men by these Presents, That We William Hart and Catharine Hart his wife, of the County of Logan and State of Ohio in consideration of the sum of Ninety one Dollars in hand paid by Frederick Luginbyhl of the County of Holmes and State of Ohio do hereby Remise, Release and Forever Quit-Claim unto the said Frederick Luginbyhl his heirs and assigns, forever, all Ohio Title, Interest and Estate, legal and equitable, in the following premises, with the appurtenances, situate in the County of Holmes and State of Ohio, and bounded and described as follows:

Being the East part of Military Lot No 33. 3<u>d</u> quarter Township 10 Range 4. Commencing at the South East corner of Said Lot. Thence west 93 perches and 12 links to a post on the South line of Said Lot. Thence North 37 perches to a post. Thence North 54° East on hundred perches to a post on the line of Same Lot. Thence East 12 perches to the North East Corner of Same Lot. Thence South one hundred perches to the place of beginning: containing Forty one 97/100 acres be the Same more or less.

Also the West part of Lot No 32. Commencing at the South West Corner thence North100 perches to the North West Corner of Said Lot: thence East 60 perches & 20 links to a post on the North line of No 32. thence South 56 Perches & 12 links to a post: thence North 70 1/2° East 33 perches & 12 links to a post: thence South 52 perches to a post on the South line of Lot No 32: thence West 25 perches to a post on the South line of Same Lot No 32. thence West 50 perches to a post, thence South 20 perches to a post and by South line of Same Lot No 32: thence West 43 perches to the place of beginning containing Fifty four acres more or less.

Also the South East part of Lot No 34. Commencing at the South East corner of Said Lot. Thence west 12 perches to a post on the South line. Thence North 27 perches to a post thence North 73° East 12 perches to a post on the East line of Said Lot No 34. thence South 31 perches to the place of beginning containing two and 17/100 acres more or less.

Also the South west part of Lot 31. Commencing at the South West Corner of Said Lot; thence North 4 perches to a part on the West line of Said Lot No 31. thence South 68 1/4° East 11 perches & 17 links to a post on the South line of Same Lot No 31. thence South 68 1/4° East 11 perches & 17 links to a post on the South line of Same Lot 31. thence west 10 perches & 24 links to the place of beginning containing fourteen hundredths of an acre more or less.

The whole of the above described & hereby conveyed tracts of land are estimated to contain Ninety Eight 28/100 acres be the Same more or less.

A Certain right of way on Lot No 32, on (54 acre tract) as described in a deed from John Strahm Sr. to Peter Luginbuyl dated December 9" 1844, and Recorded in Millersburg in Vol 10 Page 397, is hereby and herein excepted

In Testimony Whereof, we have hereunto set our hands and seals this 19" day of March A.D 1900 EXECUTED IN PRESENCE OF William Hart {Seal} R N Jardan Catharine Hart {Seal} Belle Tiplinger THE STATE OF OHIO, Logan County, ss. Before me, a Notary Public in and for said County,<br/>personally appeared the above named William Hart and Catharine Hart his wife, and<br/>acknowledged the signing and sealing of the above conveyance to be their voluntary at and deed;<br/>this 19" day of March A. D. 1900<br/>Received for Record at 9 o'clock a.m. June 5" 1900<br/>Recorded June 13" 1900<br/>RecorderR. N. Jardan<br/>Notary PublicJohn Burkey RecorderRecorderRecord at 9 o'clock a.m. June 5" 1900R. N. Jardan<br/>Notary Public

Moor to Luginbuhl, Quitclaim Deed Holmes County, Ohio Deed Book Volume 63:144 Drawn 20 April 1900, Recorded 13 June 1900

Know all Men by these Presents, That We Clara S. Moor and Wiliam P. Moor Her husband his wife, of the County of Summit and State of Ohio in consideration of the sum of Ninety one Dollars, in hand paid by Frederick Luginbyhl of the County of Holmes and State of Ohio do hereby Remise, Release and Forever Quit-Claim unto the said Frederick Luginbyhl his heirs and assigns, forever, all their Title, Interest and Estate, legal and equitable, in the following premises, with the appurtenances, situate in the County of Holmes and State of Ohio, and bounded and described as follows:

Being the East part of Military lot No 33. 3. quarter Township 10 & Range 4. Commencing at the South East Corner of Said Lot. Thence West 93 perches & 12 links to a post on the South line of Said Lot. Thence North 37 perches to a post: thence North 54° East one hundred perches to a post on the North line of Same Lot. Thence East 12 perches to the North East corner of Same Lt. thence South one hundred perches to the place of beginning containing Forty one 97/100 acres be the same more or less.

Also the West part of Lot No 32. Commencing at the South West Corner: thence North 100 perches to the North west corner of Said Lot. Thence East 60 perches & 20 links to a post on the North line of Lot No 32 thence South 56 perches & 12 links to a post: thence North 70 1/2° East 33 perches & 12 links to a post; thence South 52 perches to a post on the South line of Lot No 32. thence West 25 perches to a post on the South line of Same Lot No 32: thence North 20 perches to a post: thence West 50 perches to a post. Thence South 20 perches to a post on the South line of Same Lot No 32. thence West 50 perches to a post. Thence South 20 perches to a post on the South line of Same Lot No 32. thence west 73 perches to the place of beginning containing Fifty Four acres more or less.

Also the South East part of Lot No 34. Commencing at the South East corner of Said Lot. Thence west 12 perches to a post on the South line: thence North 27 perches to a post: thence North 73° East 12 perches to a post on the east line of Said Lot No 34. thence South 31 perches to the place of beginning containing two 17/100 acres more or less.

Also the South West part of Lot No 31. Commencing at the South West corner of Said Lot. Thence North 4 perches to a post on the West line of Same Lot No 31. thence South 68 1/4° East 11 perches and 17 links to a post on the South line of Same Lot 31. Thence West 10 perches & 24 links to the place of beginning containing Fourteen hundredths of an acre more or less.

The whole of the above described & hereby conveyed tracts of land are estimated to contain Ninety Eight 28/100 acres of land be the same more or less.

A certain right of way on Lot No 32.(on 54 acre tract) as described in a deed from John Strahm Sr. to Peter Luginbyhl dated December 9" 1844. and Recorded in Millersburg in Vol 18" Page 397, is hereby and herein excepted.

In Testimony Where of, we have hereunto set sour hands and seals this 20" day of April A. D. 1900 EXECUTED IN PRESENCE OF Elsie E Hoffman Mrs. Clara S. Moor {SEAL} P. H. Hoffman SEAL} THE STATE OF OHIO, Summitt County, ss. Before me, a Notary Public in and for said County, personally appeared the above named Clara S. Moor and William P Moor her husband his wife, and acknowledged the signing and sealing of the above conveyance to be their voluntary act and deed; this 20" day of April A.D. 1900

Received for Record at 9 o'clock a.m. June 5" 1900 Recorded June 13" 1900 John Burkey Recorder. P. H. Hoffman Notary Public Stuble to Luginbuhl, Quitclaim Deed Holmes County, Ohio Deed Book Volume 63:145 Drawn 2 April 1900, Recorded 14 June 1900

Know all Men by these Presents, That Oscar P. Stuble and Ettie S. Stuble his wife, of the County of Isabella and State of Michigan in consideration of the sum of ninety one Dollars, in hand paid by Fredericks Luginbyhl of the County of Holmes and State of Ohio do hereby Remise, Release and Forever Quit-Claim unto the said Frederick Luginbyhl his heirs and assigns, forever, all their Title, Interest and Estate, legal and equitable in the following premises, with the appurtenances, situate in the County of Holmes and State of Ohio, and bounded and described as follows:

Being the East part of Military Lot No 33. 3' quarter Township 10 & Range 4 Commencing at the South East corner of Said Lot: thence West 93 perches 12 links to a post on the South line of Said Lot. Thence North 37 perches to a post: thence North 54° East one hundred perches to a post on the North line of Same Lot. Thence East 12 perches to the North East Corner of Same Lot: thence South one hundred perches to the place of beginning containing Forty one 97/100 acres be the Same more or less.

Also the West part of Lot No 32, commencing at the South West corner thence North 100 perches to the North West Corner of Sid Lot, thence North 70 1/2° East 33 perches & 12 links to a post: thence South 53 perches to a post on the South line of Lot No 32. thence West 25 perches to a post on the South line of Same Lot No 32. thence North 20 perches to a post: thence west 50 perches to a post: thence West 50 perches to a post. Thence South 20 perches to a post on the South line of Same lot No 32. thence West 43 perches to the place of beginning containing Fifty four acres more or less.

Also the South East part of Lot No 34 Commencing at the South East corner of Said Lot. Thence West 12 perches to a post on the South line: thence North 27 perches to a post. Thence North 73° East 12 perches to a post on the East line of Said Lot No 34, thence South 31 perches to the place of beginning containing two 17/100 acres more or less.

Also the South West part of Lot No 31. Commencing at the South West corner of Said Lot thence North 4 perches to a post on the West line of Same Lot No 31. thence South 68 1/4° East 11 perches & 17 links to a post on the South line of Same Lot 31. thence west 10 perches & 24 links to the place of beginning Containing fourteen hundredths of an acre more or less. The whole of the above described & hereby conveyed tracts of Land are estimated to contain Ninety Eight 28/100 acres of land be the Same more or less.

A Certain right of way on Lot No 32. (on 54 acre tract) as described in a deed from John Strahm Sr. to Peter Luginbyhl dated December 9" 1844. and Recorded in Millersburg in Vol 10 Page 397, is here[b]y & herein excepted.

In Testimony Whereof, they have hereunto set their hand and seal this 2<sup>nd</sup> day of April A. D. 1900 EXECUTED IN PRESENCE OF Oscar P. Struble {SEAL} R Millman Ettie S. Struble {SEAL} C. W. Sawyer Michigan

THE STATE OF <del>OHIO</del>, Isabella County, ss Before me, a Reuben Millman Justice of the Peace, in and for said County, personally appeared the above named Oscar P. Struble and Ettie S. Struble his wife, and acknowledged the signing and sealing of the above conveyance to be their voluntary at and deed: this 2" day of April A. D. 1900

Received for Record at 9 o'clock A.M. June 5" 1900 Recorded June 14" 1900 John Burkey Recorder Reuben Millman Justice of the Peace In & for Isabella Co., Mig.

APPLICATION F		
	OR LETTERS T	ESTAMENTARY.
THE STATE OF OHIO	· }	lt of stark codrty, onio.
STARK COUNTY, 89.		
- General al	<i>A</i>	, being duly sworn says that
Ching Alvar		a resident of the Township of
Dela	A. D. 1882, leaving Act	estate on or about the break
day of his widne, whose Post Office ad		
and the following persons h size		·····
NAME.	DEGREE OF KINSHIP.	P. O. ADDRESS.
John Drahmis Ci	Septem ,	
Malilda Straton	General dawghten	Wastington Test.
of the second se	for.	······································
anstrong &		······································
215 Doch		- A
min Angle of	hand the second s	Lemmed Carlos France
Lever Southon		Low portas aris
Carton Carton Control (200)		
, J	·	
That more of 1	tee	
The undersigned usks <del>for the</del> a	appointment of an Space	
The undersigned asks <del>for th</del> e c of said decedent, and on h <del>ow</del> be about	appointmen <del>t of an Sfreeden</del> and aforesaid says, the amo	
of said decedent, and on how	· · · · ·	wint of personal property will
of said decedent, and on how	oath aforesaid suys, the am	wint of personal property will       •     \$ <u>\$ \$ \$ \$ \$ \$ \$ \$ \$ \$ \$ \$ \$ \$ \$ \$ \$ \$ </u>
of said decedent, and on how	oath aforesaid suys, the am	ount of personal property will \$ <u>20,000,000</u> - \$ <u>20,000,000</u> \$ <u>50000,000</u> pard Stratum
of said decedent, and on how he about And of real estate about Total Sworn to before mo, and sign	oath aforesaid suys, the am	ount of personal property will \$ <u>20,000,000</u> - \$ <u>20,000,000</u> \$ <u>50000,000</u> pard Stratum
of said decedent, and on how	oath aforesaid says, the amo	ount of personal property will \$ <u>20,000,000</u> - \$ <u>20,000,000</u> \$ <u>50000,000</u> pard Stratum
of said decertent, and on horizon be about And of real estate about Total Sworn to before me, and sign A. D. 1882 To the Probate Coart of Stark	oath aforesaid says, the am Edu ed in my presence, this A.2 Lace G	wint of personal property will - \$ <u>30,000,000</u> - \$ <u>30,000,000</u> - \$ <u>5000,000</u> - \$ <u>50000</u> - \$ <u>5000,0000</u> - \$ <u>50000</u> - \$ <u>50000</u> - \$ <u>500</u>
of said decedent, and on horizon be about And of real estate about Total Sworn to before mo, and sign A. D. 1882 To the Probate Coart of Stark The undersigned offers a bond	oath aforesaid says, the am Edge ed in my presence, this A. back f bounty, Ohio:	wint of personal property will - \$ <u>\$ 20, and and</u> - \$ <u>\$ 20, and and and and and and and and and and</u>
of said decedent, and on horizon be about And of real estate about Total Sworn to before mo, and sign A. D. 1882 To the Probate Coart of Stark The undersigned offers a bond	oath aforesaid says, the am	wint of personal property will - \$ \$20,000,000 - \$ \$2000,000 - \$ \$ \$ \$ \$ \$ \$ \$ \$ \$ \$ \$ \$ \$ \$ \$ \$ \$ \$
of said decedent, and on here be about And of real estate about Total Sworn to before me, and sign 4. D. 1882 To the Probate Coart of Stark The undersigned offers a bond deceased in the sum of \$42000 and	oath aforesaid says, the am	wint of personal property will - \$ <u>\$ 20,00000000000000000000000000000000000</u>
of said decedent, and on hor he about And of real estate about Total Sworn to before me, and sign A. D. 188 To the Probate Coart of Stark The undersigned offers a bond deceased in the sum of \$42000	oath aforesaid says, the am	wint of personal property will
of said decedent, and on hor he about And of real estate about Total Sworn to before me, and sign A. D. 1882 To the Probate Coart of Stark The undersigned offers a bond deceased in the sum of \$ deceased in the sum of \$ de	oath aforesaid says, the am	wint of personal property will \$ 3.4.4.4.4.4.4.4.4.4.4.4.4.4.4.4.4.4.4.4
of said decedent, and on here he about And of real estate about Total Sworn to before me, and sign A. D. 188 To the Probate Coart of Stark The undersigned offers a bond deceased in the sum of \$ Leccased in the sum of \$ for the appointment of appraise	oath aforesaid says, the amo ed in my presence, this A. F founty, Obic: 1 as Specific and effects of so ers of the estate and effects of so as for such appraisers. P.	wint of personal property will \$ 30.00 address Line 200 \$ 30.00 addr
of said decedent, and on hor he about And of real estate about Total Sworn to before me, and sign A. D. 1882 To the Probate Coart of Stark The undersigned offers a bond deceased in the sum of \$ deceased in the sum of \$ de	oath aforesaid says, the amo ed in my presence, this A. F founty, Obic: 1 as Specific and effects of so ers of the estate and effects of so as for such appraisers. P.	wint of personal property will \$ 3.4.4.4.4.4.4.4.4.4.4.4.4.4.4.4.4.4.4.4

.

 $\mathcal{C}$ 

C

• -

. .

1.1 No. 913 in the matter of the Will of Deresages APPLICATION FOR Letters Testamentary. ŊŶŦŦŶŦŔŶŶĬŔŦŦŶĬŢĬŢĬŢĬŢĬŢĬŢĬŢĬŢĬŢĬŢĬŢ £3 7 1888 Filed, A l'rodate dudya 

Christian Strahm estate, Stark County probate file 2968-G-337 (New Series), Genealogical Section, Stark County Public Library, Canton, Ohio

APPLICATION TO PROBATE WILL. IN THE PROBATE COURT, STARK COUNTY, OHID Christian Strahms Beceased Christian Strahm estate, Stark County probate file 2968-G-337 (New Series), Genealogical Section, Stark County Public Library, APPLICATION TO PROBATE WILL. So the Banarable the Judge of said Court : And now comes Edward Strahm and Produces for admission ig Probate in said Court the Last Will and Testament of Christian Strahn Late a resident of the Township of Anishillen 54 in said County, who died on the. day of Filis . A. D. 1881 Said will was not deposited during the lifetime of the Testator in the office of the Judge of the probate Court of said County, for safe-keeping, as allowed by law. Said Testator died leaving and wirders -tr and the following persons, all of h 12- next of kin resident in the State of Ohio. rd daught Hash. Ter N & brahnis durand risville O Edward Strahm The state of Ohio, Stark County, ss. The above named Edward Grahm ....being first duly sworn, says the statements of the foregoing application are true as hereity believes. Sworn to before me and subscribed in my presence this... day of Febry, Canton, Jacob P. Faucett B. M. E. angst. Probate Judge, Deputy.

911-782 -quan timard Support Standard parabra danta pub W ..... J881 Vit to Nop-1.900 ана ин визлону лов ралорло ризс pərs4 APPLACATION TO PROBATE WILL. ..... ·pospood теринариана в собласти STARK COUNTY, OHIO. 22¥20A ΟŅ

Christian Strahm estate, Stark County probate file 2968-G-337 (New Series), Genealogical Section, Stark County Public Library, Canton, Ohio

NOTICE TO HEIRS.

The State of Ohio,) IN PROBATE COURT. Stark County, ss.) In the matter of the last Will and Fistament of alisistian Stralus deceased To Edward Strahmo and anna adreas You are hereby notified that on the ?" day of Feb if . A. Q.188 an instrument of writing, purporting to be the last Will and Testament of Christian Stratum late of Ninishilles Township, in said County, deceased, was produced in open Court, and an application to admit the same to probate was on the same day made in said Court. Said appli. cation will be for hearing before this Court, on the 25" day of Febry acut P. Fawcett Probate Judge. Dated at Question Ohio. this ?" day of February A. Q. 1888

Intistian Strahm estate, Stark County probate file 2968-G-337 (New Series), Genealogical Section, Stark County Public Library Canton, Ohio

RETURN.
The State of Ohio,
County, ss.
being duly sworn, says that on the
he served the within notice by delivering a true copy thereof to the within named
Subscribed in my presence and sworn to before me, this
WV the undersigned person Swithin named, hereby acknowledge service of th within notice, this 26" day of TVV A. D. 1888
Ednard Stration
Ama andreo
A. D. 1885 A. D. 1886 A. D. 1886 A. D. 1886 A. D. 1886
The of the Last Will and Testament the of the Last Will and Testament the Decased of the Decased
Is the Matter of the Last Will and Testament of Decomposition of the Matter NOTICE TO HEIRS, RETURNED AND FILED. RETURNED AND FILED. RETURNED AND FILED. RETURNED AND FILED. RETURNED AND FILED. RETURNED AND FILED.

È couge, 6.2 ÷ ž A 2 Q. 8 Ö) 3 6 this ۲ 0 N ð 1 Ũ . 7 4 ŧ ъ í

Christian Strahm estate, Stark County probate file 2968-G-337 (New Series), Genealogical Section, Stark County Public Library, Canton, Ohio

1880 ю 2 321232). (. 2.) VND/2

:

:

Christian Strahm estate, Stark County probate file 2968-G-337 (New Series), Genealogical Section, Stark County Public Library, Canton, Ohio

Theliam J. 2

ðay of

.: :

Sworn to and subscribed by said witnesses, in open Court this Erbil.

Christian Strahm estate, Stark County probate file 2968-G-337 (New Series), Genealogical Section, Stark County Public Library, Canton, Ohio

se de la compañía

No.

Ņ :

.........

. . . . . .

which by G. S. Arbagtett & Co., Bassie Book Manuel	lastajas, Priniers, Book Bischers and Sielfouers, Frais, (t.		. <u> </u>
APPLICATION	FOR LETTERS '	TESTAMENTAI	8Y.
THE STATE OF OH	ro, )		
	to the probate out	irt of stary covery, chic.	
STARK COUNTY, BB.			
Echoward d		being duly sworn says	
Churching Stora		e a resident of the Townsh	ip of
60	in said County, died A. D. 1882, leaving		
lay of his widow, whose Post Office (			
and the following persons h			
		P. O. ADDRESS.	]
NAME.	DEGREE OF KINSHIP.	r. o. ADDRESS.	
malilda Stowing	Grand daughte	Hopting low ,	n.
of wind	- loves -		
and Submit			¢
Petro Stanfor			5
neme Arcohang		Lever Carter	2.00
Land Landa		Hommen a	24
		. *	—
	)·>		[
That are of	the		
to tom	the expression of the second s	ent the time of h - dea	bove zase
named are children of said de The undersigned asks for the of said decedent, and on heiz be about	ب د ا	e at the time of h <u>,</u> dec dec nount of personal property \$26.03.03.03	will
named are children of said de The undersigned asks for the of said decedent, and on here be about	e appointment of an Space	e at the time of h <u>,</u> dec dec dec nount of personal property	will
named are children of said de The undersigned asks for the of said decedent, and on heiz be about And of real estate about Total	e appointment of an Species oath aforesaid says, the an	e at the time of h - dec - dec - or	will
named are children of said de The undersigned asks for the of said decedent, and on here be about And of real estate about Total Sworn to before me, and sig	e appointment of an Species	e at the time of h - dec - dec - or	will
named are children of said de The undersigned asks for the of said decedent, and on here be about And of real estate about Total Sworn to before me, and sig	e appointment of an Species oath aforesaid says, the an	e at the time of h - dec - dec - or	will
named are children of said de The undersigned asks for the of said decedent, and on heiz be about And of real estate about Total Sworn to before me, and sig A. D. 1882	e appointment of an Species oath aforesaid says, the an lined in my presence, this <u>es</u> ?	e at the time of h - dec - dec - or	will
named are children of said de The undersigned asks for the of said decedent, and on heiz be about And of real estate about Total Sworn to before me, and sig A. D. 1885	e appointment of an Species oath aforesaid says, the an lined in my presence, this <u>es</u> ?	e at the time of h - dec - dec - or	will
named are children of said de The undersigned asks for the of said decedent, and on here about And of real estate about Total Sworn to before me, and sig A. D. 1882 To the Probate Court of Stark	e appointment of an Species oath aforesaid says, the an lined in my presence, this <u>es</u> ?	e at the time of hisder  rount of personal property  \$ 3 a act act \$ 2 a a c \$ 2 a a a c \$ 2 a a a a a a a a a a a a a a a a a a	will
named are children of said de The undersigned asks for the of said decedent, and on here be about And of real estate about Total Sworn to before me, and sig A. D. 1882. To the Probate Court of Stark The undersigned offers a bou	e appointment of an Specific outh aforesaid says, the an Eds ned in my presence, this for conty, Ohio.	e at the time of h ~ dec - dec - or round of personal property - \$20,000,000,000 \$20,000,0000 \$20,0000,000000 \$20,0000,0000,0000 \$20,0000,000000000000000	will
named are children of said de The undersigned asks for the of said decedent, and on heir be about And of real estate about Total Sworn to before me, and sig A. D. 1882 To the Probate Court of Starl The undersigned offers a bou	e appointment of an Species outh aforesaid says, the an lined in my presence, this 32 hard ( bounty, Ohio) and as Species	e at the time of h ~ dec - dec - or round of personal property - \$20,000,000,000 \$20,000,0000 \$20,0000,000000 \$20,0000,0000,0000 \$20,0000,000000000000000	will
named are children of said de The undersigned asks for the of said decedent, and on heiz be about And of real estate about Total Sworn to before me, and sig A. D. 1882 To the Probate Court of Stark The undersigned offers a bou deceased in the sum of \$420	e appointment of an Species oath aforesaid says, the an Els ned in my presence, this facebook bounty, Ohio: and as Species of Constraints af Constraints	e at the time of hisdec 	ease
named are children of said de The undersigned asks for the of said decedent, and on here be about	e appointment of an Species outh aforesaid says, the an ed in my presence, this 2,2 Lace ( sounty, Obic, and as Species of Constraints of Constraints as survey the	e at the time of hisder 	ease will
named are children of said de The undersigned asks for the of said decedent, and on here be about	e appointment of an Species of an Species of the estate and effects of s	e at the time of hisden	ease will
named are children of said de The undersigned asks for the of said decedent, and on here be about	e appointment of an Spec-	e at the time of his dec nount of personal property \$20,000,000 \$20,0000 \$20,0000 \$20,00000 \$20,000	ease will
named are children of said de The undersigned asks for the of said decedent, and on heir be about And of real estate about Total Sworn to before me, and sig A. D. 1882. To the Probate Court of Stark The undersigned offers a bou deceased in the sum of \$ Left and for the appointment of apprais names of account for as suitable divinterested perso	e appointment of an Spec- oath aforesaid says, the an end in my presence, this? (a bounty, Ohio. and as Spectration of Conception (1) Content of Conception (1) Content of Conception (1) Content of Conception (1) Content of Spectration of Spectration (1) Content of Spectration of Spectration (1) Content of Spectration of Spectration of Spectration (1) Content of Spectration of Spectration of Spectration of Spectration (1) Content of Spectration of	e at the time of his dec nount of personal property \$20,000,000 \$20,0000 \$20,000 \$20,00000 \$20,0000 \$20,0000 \$20,00000 \$20,000	ease will
named are children of said de The undersigned asks for the of said decedent, and on here be about	e appointment of an Spec- oath aforesaid says, the an end in my presence, this 2 face of face of face of the as survey of the estate and effects of s face of the estate and effects of s face face of the state of the state of the state of the face of the state of th	e at the time of his dec nount of personal property \$20,000,000 \$20,0000 \$20,000 \$20,00000 \$20,0000 \$20,0000 \$20,00000 \$20,000	ease will

Christian Strahm estate, Stark County probate file 2968-G-337 (New Series), Genealogical Section, Stark County Public Library, Canton, Ohio

- -

Columbur, October 27, 1978

Dear Ms. Matthews:

Lufinbühl is a most interesting name. Lues (Upper Germanyas in the German of Switzerland) is etymologically linked to English <u>look</u>. It refers to a watch tower or a <u>look</u>out, also to a place where one lies in wait (is on the lookout) for pame. In <u>Lupenbühl</u>, <u>Lupenbill</u>, etc. we have a lookout that is located on a hill (that is, on a <u>Bühel</u>).

Dr. Geart B. Droefe 894 Kenwick Road Columbus, Ohio 43209

With all food wishes, "

Morep

(Dr. Geart B. Droege)

"Looking out into (onto) the hill is subjected by the -in- in the name Luginbuhl. Lugins Land is just such a name: "look in (on) the land." Was the -i- in Luginbuhl already prese in Switzerland? I rather think that an -ewas written instead. 1860 Census -- Jacob Hoffman w/ Anna & Rosanna

1870 Census – Jacob Hoffman w/ Anne, Annetta, (believe this is Henrietta), Mary, Jacob , Matilda & Wm. Hart

1870 Census – Fred & Susan Lugenbuhl , # Rosanna Hoffman, George Hoffman

1880 Census—Rosa, George, & Jacob Hoffman w/ Fred & Susan Lugenbuhl

Matilda w/ John Strahm

Mary & Clara w/Jac Hoffmann

Henrietta w/???? Married in 1882 in MI, I've also looked under her nickname of Etta, but found nothing.

With this info I assume Anna died before 1880. Also her mother (Mary)'s Will states that Anna's children are to inherit Anna's share. The will is dated Jan. 1888 and George Hoffman is made Executor of that portion of the will. Mary died in 1893. John Strahm & Eli Olmstead were Executors.

1917 History of

#### CHAMPAIGN COUNTY, OHIO.

born and reared in Clark county, Ohio, the daughter of Josiah and (Dow) Jones. To this union have been born three children, two of om are living: Donald, living at home, and Lawrence, now in his third in high school. The family are prominent and popular in the social religious circles of their community, Mrs. Fitzgivens being a member the Methodist Episcopal church in Concord township.

Mr. Fitzgivens is a Democrat in politics, and takes an active interest the civic affairs of his county. In 1914 he served as a member of the anty board of equalization. Fraternally, he is a member of Homer tige No. 394, Knights of Pythias, at Mechanicsburg, and also of Wildy tige, Independent Order of Odd Fellows, at Mechanicsburg, and is a noble grand of the latter lodge. He is a member of the Champaign inty fair board. Mr. Fitzgivens lives on the farm known as C. O. sylor farm.

### WILLIAM HART.

One of the substantial and progressive farmers of Champaign county William Hart, living on his well-tilled farm of eighty-eight acres in Jackon township three miles south of St. Paris. He was born on September 1851, in Audrain county, Missouri, the son of Gottleib and Annie uckenbill) Hart, both of whom were natives of Switzerland.

Gottleib Hart and his wife were both born in Switzerland and came schildren with their respective parents to America in an early day, locating st in Holmes county, Ohio, where they grew to maturity and were mared. Shortly after their marriage they went west to Missouri, where Gottthe Hart followed his trade as a cabinet and coffin maker for a few years ten his death occurred, and his widow returned with her family to Holmes inty, Ohio, where she married again and afterwards went to live in Stark inty, Ohio, where she lived the remainder of her life. By her first martinge to Gottleib Hart there were two children born, William and Gottlieb, and latter of whom died while young. To her second marriage were born wen children, two of whom are living: George Hoffman, of Holmes unty, Ohio, and Mrs. Henrietta Strubill, living in Michigan.

After his mother's return from Missouri, William Hart lived with s grandfather in Holmes county, Ohio, receiving his education in German the district schools of that county. At the age of seventeen he started ut in life for himself by learning the carpenter trade, in which vocation

nd thirty-six acres th and all is well ; northeast of Urban vnship. He is a go

as been active in far em township the par . He belongs to the

township, who in nes Fitzgivens, livin, acres located on in . He was born of John and Mareland. reland to the Unite families locating re married. A g, Ohio, where the k county, this star, were the parents Michael, William

intil he was twen i his brother, John ntil he married i Clark county arwhich he purchase ed until 1908, whe h time he purchase this place his homig in blooded stored nd hogs. > Nettie Jones, with 607

### CHAMPAIGN COUNTY, OHIO.

he was engaged for a number of years. In 1890 he decided to take a farming, and moved with his family from Holmes county to Champaig county, locating at Mt. Tabor, and has lived in this county continuous since that time with the exception of two years, which he spent in Pauldin county, Ohio, on his farm there. In 1910 he purchased his present far which he has improved in many ways until he now has a very attractive piece of farm property. Here he is engaged in general farming and the breeding and raising of live stock for the markets.

On December 25, 1875, William Hart was married to Catherine Kendle daughter of John and Elizabeth (Troyer) Kendle, who is a native of Holm county, Ohio, her parents having come from Pennsylvania. To this unce have been born seven children, four of whom are now living: Savilla, wide of Fred Wade, of Urbana, Ohio; John, a resident of this county; Challeliving in Clark county, this state; Ella, the wife of Jacob Stayrook, a farme of Mad River township, this county; William B., Edward N. and Me Bertie D. Brennon, the last three named being deceased. Both Mr. Hart an his wife were reared in the faith of the German Reformed church, and take an active interest in church work. He is a Democrat in politics, and a firm believer in the principles of that party, although not an office seeke

### CALEB JONES, M. D.

Dr. Caleb Jones, one of the oldest and best-known practicing physicians and surgeons in Champaign county, proprietor of the St. Paris Institute, for the treatment of inebriety and drug addiction; head of the first of C. Jones & Son, druggists, at St. Paris, president of the Farmers and Merchants Telephone Company of that city and in other ways actively identified with the general business life of the city; is a native of Ohio and lived in this state all his life. He was born at Piqua on June 2, 1851, so of William A. and Delilah (Coates) Jones, the former of whom also work in that city, of Welsh descent. William A. Jones was a blacksmular founder and he made the spikes which entered into the construction the locks of the old Erie canal. In his later days he moved to Shelby counter this state, and there spent his last days. He and his wife were the parent of three children, of whom two are still living, the subject of this sketch having a brother, the Rev. Joshua Jones, of Jackson Center, in Shelb county.

Reared near Jackson Center, Doctor Jones attended three three-month

608

STATE OF OHIO BUREAU OF VITAL STATISTICS Exact statement CERTIFICATE OF DEATH 1 PLACE OF DEATH County Class 2 rm Township Primary Registration District Nolly Registered No.... or Village. .Ward or City of ..... "should state CAUSE Or DEATH in plain terms, so that it may be properly classified of OCCUPATION is very important. See instructions on back of certificate. 2 FULL NAME. (2) Residence. No. (R. H. ). (Laudi place of abode) Length of residence in city or town where death occurred .St., .....Ward. (11 nonresident give city or town and State) yrs. mos da How long in U.S., if of foreign birth? yrs. n105. PERSONAL AND STATISTICAL PARTICULARS MEDICAL CERTIFICATE OF DEATH 4 COLOR OR RACE 5 Single, Married, Widowed or Divorced (write the word) J SEX 16 DATE OF DEATH (month, day and year) 19 2 Ø 17 10 a A I HEREBY CERTIFY. Thus I attended deceased irom Sa If married, widowed or diverced HUSBAND of Calhad (or) WIFE of 2rthat I lost saw h ... 6 DATE OF BIRTH (month, day, and year) / 837 Salt. 1.2 instructions and that death occurred, on the date stated above. 7 AGE Years Months Days If LESS than The CAUSE OF DEATH\* 1 day ...... hrs. or.....min. б **8 OCCUPATION OF DECEASED** Fames (a) Trade, profession, or particular kind of work... Ű ( h (b) General nature of Industry, business, or establishment in which employed (or employer). ţ (duration) ...ds. yrs. 0 CONTRIBUTORY ( flar (c) Name of employer (duration) Where was disease contracted 18 9 BIRTHPLACE (city or town) if not at place of death? ... Did an operation precede death? M.M. Dato of. (State or country) 10 NAME OF FATHER Was there an autopsy? 10 What test confirmed diagnosis? 11 BIRTHPLACE OF FATHER FARENTS 1 (State or country) (Signad). M) 1 (Address) 0 12 MAIDEN NAME OF MOTHER 19 Ş State (1) MEANS AND NATURE OF INJURY DEATH OF A DATE AND NATURE OF INJURY ON (2) Whether ACCIDENTAL. SUICIDAL OF HOMICIDAL (See reverse side for additional space.) 13 BIRTHPLACE OF MOTUFR Ð (State or country) BURIAL, CREMATION, OR REMOVAL 19 PLACE OF DATE OF BURIAL 14 Informant 22 19 (Andress) 1 ss Ò ADDRESS License No. a ١. Time? RUCISTRAR ٠., لاجبر 8 مادور والماريخ المراجعين والمراجع والارد والارد في المراجع والمعالم المراجع والمعالم المراجع والمعالم المراجع 'n,

۰. ۲

۰.5

	Husband: Oscar Daniel Struble	
	Born: December 29, 1861 Married: February 22, 1882 Died: April 12, 1922 Father: Jacob Peter Struble Mother: Susan A. Hibbard Other Spouses:	in: Spring Hill, Fulton County, OH in: Salt River, Isabella County, MI in: Isabella, MI
	Wife: Henrietta Sophia Hoffman	
	Born: October 25, 1861 Died: March 3, 1952 Father: Jacob Hoffman Mother: Anna Luginbuhl Other Spouses:	in: Bethlehem Twsp, Stark County, OH in: Los Angeles, CA
	CHILDREN	
1	Name: Wilbur Jacob Struble Born: March 22, 1883	in: Shepard, Isabella County, Coe Twsp, MI
Μ	Married: Died: March 30, 1954 Spouse:	in: in: Shepard, Isabella County, Coe Twsp, MI Cert.#3464
2	Name: Elton L. Struble Born: January 27, 1889	in: Isabella County, Chippewa Twsp. MI
Μ	Married: Died: April 23, 1890 Spouse:	in: Isabella County, Chippewa Twsp. MI Cert. #95
3	Name: Ruth Susan Struble Born: December 28, 1892	in: Isabella County, Chippewa Twsp. MI
F	Married: Died: May 25, 1962 Spouse: Archie Failing	in: in: Los Angeles, CA
4	Name: Born: Married:	in: in:
	Died: Spouse:	in:
5	Name: Born: Married:	in:

### **1922 OBITUARIES**

Page 1 of 1

### OSCAR DANIEL STRUBLE April 12, 1922

Oscar Daniel Struble, son of Jacob P. Struble and Susan A. Struble was born December 29, 1861 in Fulton County, Ohio and moved with his parents to Isabella county at the age of six years, where he since resided. He departed this life, April 12, 1922, aged 59 years, 3 months and 14 days.

He was united in marriage February 22, 1882 to Miss Estella Huffman, who remains to mourn the loss of a dear companion. to this union three children were born: Wilbur J. Struble residing near Shepherd; Jacob Elton who died in infancy and Ruth S. Failing residing at Pasadena, California. He also leaves to mourn their loss, two brothers and one sister as follows: Jason M. Struble residing at shepherd, Fred R. Struble residing at Phillips, Wisc., and Essie H. Bissell residing in Shepherd. He also leaves five grandchildren and a host of other relatives and friends to mourn their loss.

The funeral was conducted at his late home on Saturday afternoon, Rev. I. W. Kimberling officiating. The remains were place in the vault at the cemetery to wait the arrival of a daughter from California and will be interred today.

Mr. Struble has been a resident of this vicinity for over half a century and 14 years of that time he has been engaged in the implement business.

He was a splendid citizen, a kind and loving husband and father, and a desirable neighbor and commanded the respect of all who knew him.

# Individual Record

FamilySearch™ International Genealogical Index v4.02

North America

Select record to download - Maximum: 50

### Etta Henrietta Sophia HOFFMAN Sex: F

Sex: F

### Marriage(s): Spouse: Oscar Daniel STRUBLE Marriage: 22 Feb 1882 Isabella, Michigan

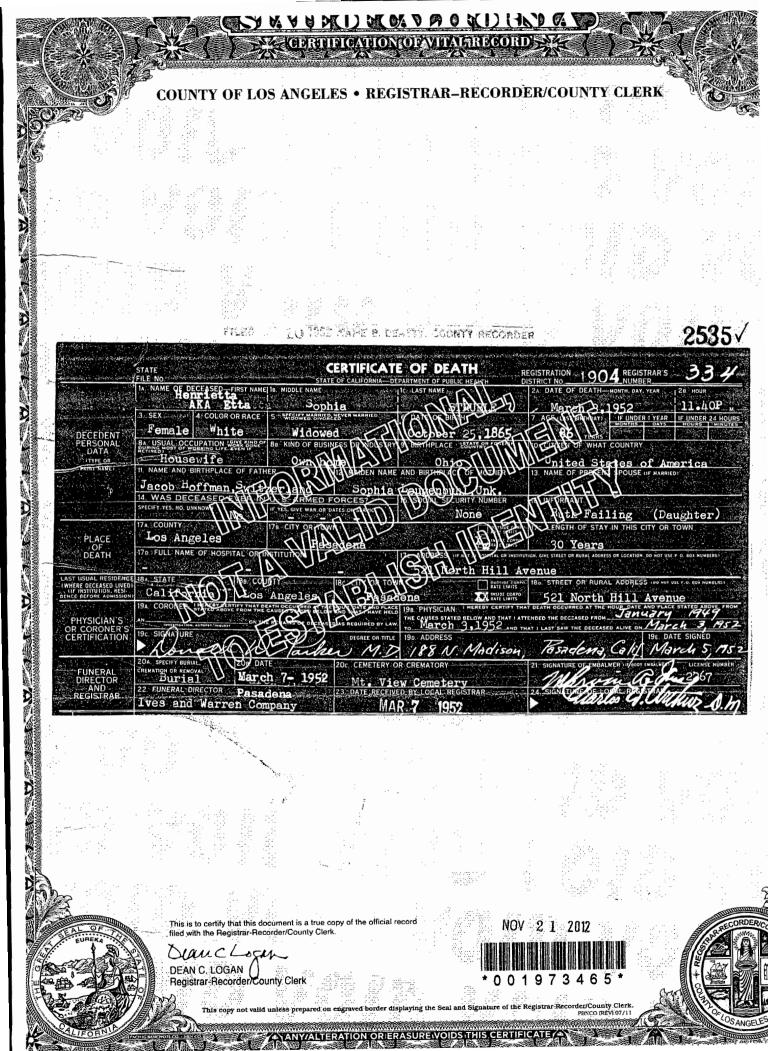
# Source Information:

Film Number: Page Number: Reference Number:

Return to search results

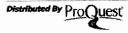
Prepare selected records for download

© 1999-2001 by Intellectual Reserve, Inc. All rights reserved. English approval: 3/1999 Use of this site constitutes your acceptance of these <u>Conditions of Use</u> (last updated: 3/22/1999). <u>Privacy Policy</u> (last updated: 10/12/2001). 30 http://www.familysearch.org v.2.3.0



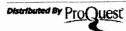
Help

Ancestry library edition Welcome COLUMBUS METROPOLITAN LIBRARY OH0057 Print Home Search O Charts and Forms and the second second second second second 1.50 Name: Ann Luchett [Ann Lugenbuhf] Arrival Date: 24 Aug 1833 Birth Year: abt 1830 Age: 3 Female Gender: Port of Le Havre, France Departure: Port of Arrival: New York, New York Ship Name: Francois I Search Ship Search the Francois I in the 'Passenger Ships and Database: Images' database Source Citation: Year: 1833; ; Microfilm Serial: M237; Microfilm Roll: M237\_20; Line: 35; List Number: 677; . Source Information: Ancestry.com. New York Passenger Lists, 1820-1957 [database on -line]. Provo, UT, USA: Ancestry.com Operations, Inc., 2010. NATIONAL ARC 8191.5.60 Original data: Passenger Lists of Vessels Arriving at New York, New York, 1820-1897; (National Archives Microfilm Publication M237, 675 rolls); Records of the U.S. Customs Service, Record Group 36; National Archives, Washington, D.C. Passenger and Crew Lists of Vessels Arriving at New York, New York, 1897-1957; (National Archives Microfilm Publication T715, 8892 rolis); Records of the Immigration and Naturalization Service; National Archives, Washington, D.C. Description: This database is an index to the passenger lists of ships arriving from foreign ports at the port of New York from 1820-1957. In addition, the names found in the index are Inked to actual images of the passenger lists. Information contained in the index includes given name, surname, age, gender, arrival date, port of arrival, port of departure and ship name. Learn more ...

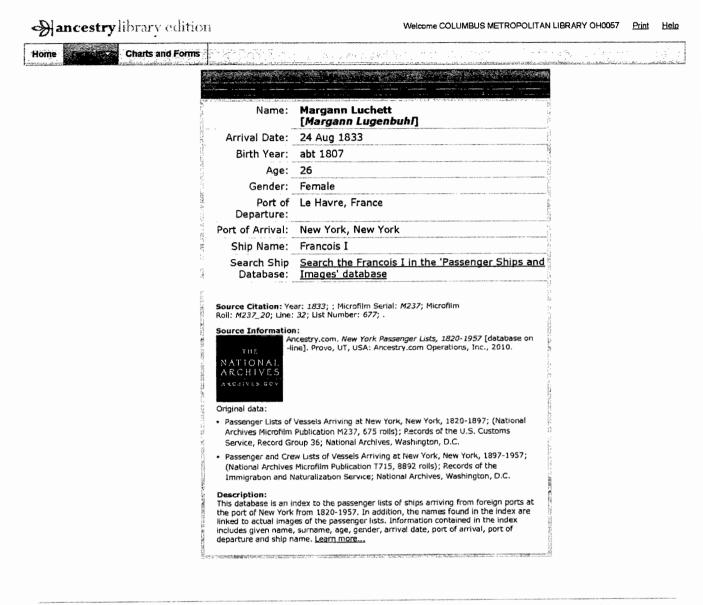


POWERED ancestry.com

-> ancestry library edition Welcome COLUMBUS METROPOLITAN LIBRARY OH0057 Print Help Home **Charts and Forms** Name: Peter Luchett [Peter Lugenbuhf] Arrival Date: 24 Aug 1833 abt 1802 Birth Year: 31 Age: Gender: Male Port of Le Havre, France Departure: Port of Arrival: New York, New York Ship Name: Francois I Search Ship Search the Francois I in the 'Passenger Ships and Database: Images' database Source Citation: Year: 1833; ; Microfilm Serial: M237; Microfilm Roll: M237\_20; Line: 31; List Number: 677; . Source Information: Ancestry.com, New York Passenger Lists, 1820-1957 [database on -line]. Provo, UT, USA: Ancestry.com Operations, Inc., 2010. NATIONAL AREL.VES GE Original data: Passenger Lists of Vessels Arriving at New York, New York, 1820-1897; (National Archives Microfilm Publication M237, 675 rolls); Records of the U.S. Customs Service, Record Group 36; National Archives, Washington, D.C. Passenger and Crew Lists of Vessels Arriving at New York, New York, 1897-1957; (National Archives Microfilm Publication T715, 8892 rolls); Records of the Immigration and Naturalization Service; National Archives, Washington, D.C. Description: This database is an index to the passenger lists of ships arriving from foreign ports at the port of New York from 1820-1957. In addition, the names found in the index are linked to actual images of the passenger lists. Information contained in the index includes given name, surname, age, gender, arrival date, port of arrival, port of departure and ship name. Learn more...



POWERED ancestry.com





POWERED ancestry.com

# Peter Luginbuhl, "Switzerland, Baptisms, 1491-1940"

Gender: Christening Date:	
Father's Name: Father's Birthplace:	Peter Luginbuhl
Father's Age: Mother's Name: Mother's Birthplace:	<u>Barb. Ludi</u>
Mother's Age: Indexing Project (Batch) Number: System Origin: GS Film number: Reference ID:	Switzerland-EASy

# **Citing this Record**

"Schweiz, Taufen, 1491-1940," index, *FamilySearch* (https://familysearch.org/pal:/MM9.1.1/FVD6-H7H : accessed 17 Aug 2013), Peter Luginbuhl, 12 Sep 1802.

The Church of Jesus Christ of Latter-day Saints | Church Websites<u>Close</u> <u>Church Websites</u> - - - - - ----

# Individual Record

FamilySearch™ International Genealogical Index v4.01

**Continental Europe** 

Select record to download - (50 maximum)

# Peter LUGINBUHL Sex: M

# Marriage(s):

Spouse: Maria STRAHM Marriage: 10 Feb 1824 Nydegg Kirche, Canton, Bern, Switzerland

## Source Information:

## Film Number: Page Number: Reference Number:

Return to search results

Prepare selected records for download

© 1999-2001 by Intellectual Reserve, Inc. All rights reserved. English approval: 3/1999 Use of this site constitutes your acceptance of these <u>Conditions of Use</u> (last updated: 3/22/1999). <u>Privacy Policy</u> (last updated: 3/22/1999). 11 http://www.familysearch.org v.2.1.0

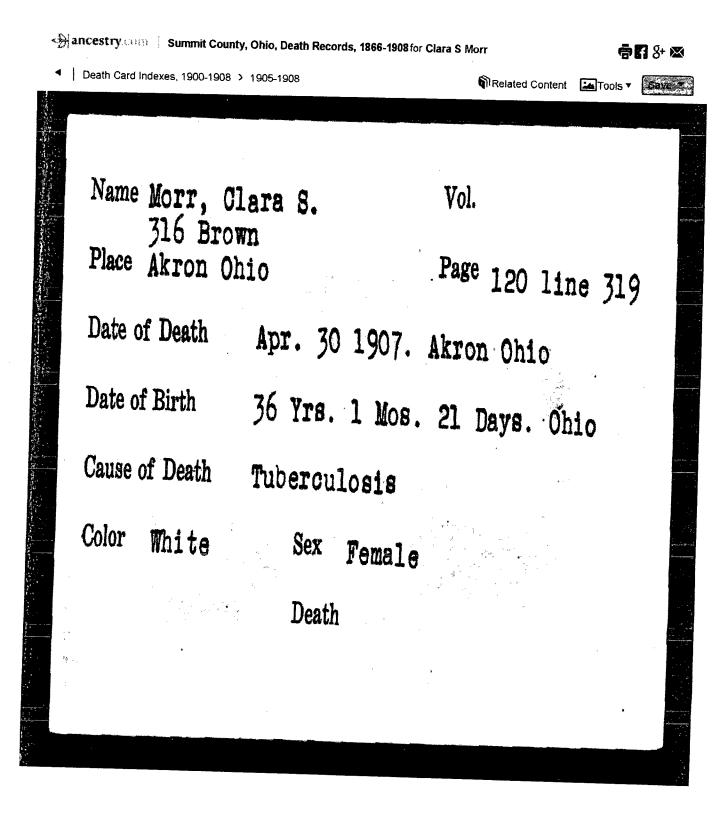
# Anna Luginbuhl, "Switzerland, Baptisms, 1491-1940"

Name: Anna Luginbuhl Gender: Female Christening Date: Christening Place: Grosshöchstetten, Bern, Switzerland Birth Date: 10 Jan 1830 Birthplace: Death Date: Name Note: Race: Father's Name: Peter Luginbuhl Father's Birthplace: Father's Age: Mother's Name: Maria Strahm Mother's Birthplace: Mother's Age: Indexing Project (Batch) Number: C03586-8 System Origin: Switzerland-EASy GS Film number: 2005431 Reference ID.

# **Citing this Record**

"Schweiz, Taufen, 1491-1940," index, *FamilySearch* (https://familysearch.org/pal:/MM9.1.1/FVDD-B51 : accessed 17 Aug 2013), Anna Luginbuhl, 10 Jan 1830.

The Church of Jesus Christ of Latter-day Saints | Church Websites<u>Close</u> <u>Church Websites</u>



•	1061	of 1781	►	
<u> </u>	0	1997-2014	ncestr	y.com

# FIND A GRAVE



Begin New Search Refine Last Search Cemetery Lookup Add Burial Records Help with Find A Grave

#### Find all Strahms in:

- <u>Trail Swiss Church</u>
   <u>Cemetery</u>
- <u>Winesbura</u>
- Holmes County
- <u>Ohio</u>

• Find A Grave

Top Contributors Success Stories Discussion Forums Find A Grave Store

Log In

Sponsor This Memorial! Glock Herr Advertusement Learn about sponsoring this memorial... Birth: 1766, Swaziland Death: 1859 Holmes County Ohio, USA

Photos

Flowers

Memorial

ETTE EATING & COOLING

Marie Mauer, b Switzerland 1766, sailed with husband Christian Strahm from Le Havre to New York on the Francois I, arriving August 24, 1833. On the same ship were sons Christian and Johannus and daughter Maria Strahm Lugenbuhl and their families. Husband Christian died about 1842. Exact site of his grave is unknown.

Family links: Children: Magdalena Strahm Yegerlehner (1808 - \_\_\_\_)\*

\*Calculated relationship

Burial: <u>Trail Swiss Church Cemetery</u> Winesburg Holmes County Ohio, USA

Created by: <u>lisa</u> Record added: Feb 12, 2011 Find A Grave Memorial# 65566478



HEATING, COOLING AND BEYOND

nor Sections

**Furnace Specialists!** 

784-9200

**Marie Maurer Strahm** 

Added by: Jill and Ron Weikle



Photos may be scaled. Click on image for full size.



- 14 C 16

FOR MURE

www.hetterheating.com

Edit

Share

### FIND A GRAVE



Actions Begin New Search Refine Last Search Cemetery Lookup Add Burial Records Help with Find A Grave

- Find all Harts in:
- Oak Dale Cemetery
- Urbana
- Champalon County
- Ohio
- Find A Grave

Top Contributors Success Stories Discussion Forums Find A Grave Store

Log In

Sponsor This Memorial! Chck Here

### For adults with type 2 diabetes

Take another important step:

Ask your doctor about a medication that can help lower vour

# FROM HOME



Holland America Line A Signature of Excellence

BOOK NOW >

Edit

Share

## William F Hart

Memorial Photos Flowers

Learn about removing the ads from this memorial ...

Sep. 12, 1850 Missouri, USA Jul. 20, 1922 Clark County Ohio, USA

Birth:

Death:

Son of Godfrey Hart and Anna Lugenbidal/Luckenbill Hart, both of whom came to the USA from Switzerland. Godfrey was a cabinet and coffin maker in the USA.

William Hart is said to have been a Godly man involved in his German Baptist church. He attended a German school as a child here in the USA. See the below:

"industries-and-institutions-volu-ddi.shtml

" History of Champaign County, Ohio, its people, industries and institutions (Volume 2). (page 64 of 111"

One of the substantial and progressive farmers of Champaion county

is William Hart, living on his well-tilled farm of eighty-eight acres in Jack-

son township three miles south of St. Paris. He was born on September

20, 185 1, in Audrain county, Missouri, the son of Gottleib and Annie

(Luckenbill) Hart, both of whom were natives of Switzerland.

Gottleib Hart and his wife were both born in Switzerland and came as children with their respective parents to America in an early day, locating

first in Holmes county, Ohio, where they grew to maturity and were married. Shortly after their marriage they went west to Missouri, where Gottlieb Hart followed his trade as a cabinet and coffin maker for a few years when his death occurred, and his widow returned with her family to Holmes county, Ohio, where she married again and afterwards went to live in Stark county, Ohio, where she lived the remainder of her life. By her first marriage to Gottleib Hart there were two children born, William and Gottlieb,



Added by: BJ BOBBI JO



Added by: ThumbGenie



**Cemetery Photo** Added by: Robin Farley Dixson



Photos may be scaled. Click on image for full size.



William and Catherine were my great-great-grandparents. I have been enjoying researching them and finding out interresting facts about them.

- BJ BOBBI JO



the latter of whom died while young. To her second marriage were born seven children, two of whom are living: George Hoffman, of Holmes county, Ohio, and Mrs. Henrietta Strubill, living in Michigan.

xfter his mother's return from Missouri, William Hart lived with

his grandfather in Holmes county, Ohio, receiving his education in German in the district schools of that county. At the age of seventeen he started out in life for himself by learning the carpenter trade, in which vocation

LEARN MORE about blood sugar control

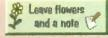
608 CHAMPAIGN COUNTY, OHIO.

he was engaged for a number of years. In 1890 he decided to take up farming, and moved with his family from Holmes county to Champaign county, locating at Mt. Tabor, and has lived in this county continuously since that time with the exception of two years, which he spent in Paulding county, Ohio, on his farm there. In 19 10 he purchased his present farm which he has improved in many ways until he now has a very attractive piece of farm property. Here he is engaged in general farming and the breeding and raising of live stock for the markets.

On December 25, 1875, William Hart was married to Catherine Kendle, daughter of John and Elizabeth (Troyer) Kendle, who is a native of Holmes county, Ohio, her parents having come from Pennsylvania. To this union have been born seven children, four of whom are now living : Savilla, widow of Fred Wade, of Urbana, Ohio; John, a resident of this county; Charles, living in Clark county, this state; Ella, the wife of Jacob Stayrook, a farmer of Mad River township, this county; William B., Edward N. and Mrs. Bertie D. Brennon, the last three named being deceased. Both Mr. Hart and his wife were reared in the faith of the German Reformed church, and take an active interest in church work. He is a Democrat in politics, and a firm believer in the principles of that party, although not an office seeker. "

Family links: Spouse: Catherine Kendle Hart (1852 - 1922)\*

Children: Charles F Hart (1878 - 1951)\*







Ella Rose Hart Stayrook (1879 - 1948)\* Bertha Della Hart Brennan (1891 - 1916)\*

\*Calculated relationship

Burial: Oak Dale Cemetery Urbana Champaign County Ohio, USA Plot: Section 57 - Lot 8

Maintained by: <u>BJ BOBBI JO</u> Originally Created by: <u>Candy</u> Record added: Sep 21, 2008 Find A Grave Memorial# 29961070

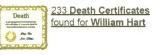
Advertisemen

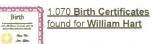
Marriage

) \*\*\*

100 Th 200 Th

### Vital Records Found For William Hart in Ohio





1.457 Vital Records for William Hart



54 Divorce Certificates found for William Hart

100 Marriage Certificates

found for William Hart

Sponsored by Archives

Privacy Statement and Terms of Service

### FIND A GRAVE



Actions


**Begin New Search** Refine Last Search Cemetery Lookup Add Burial Records Help with Find A Grave

- Find all Harts in: Oak Dale Cemetery
- Urbana
- Champaign County
- · Ohlo

Find A Grave

**Top Contributors** Success Storles Discussion Forums Find A Grave Store

Log In



the Bricker approach.



Shine a Light on Autism DONATE TODAY

Share



Edit

## Catherine Kendle Hart

Photos Flowers Memorial

Learn about sponsoring this memorial ...

Sep. 10, 1852 Holmes County Ohio, USA Nov. 19, 1922 **Clark County** Ohio, USA

Birth:

Death:

Daughter of John Kendle(1803-1888) and Elizabeth Troyer (1815-1915) and they were married in September 3,1833 in Holmes County, Ohio.USA. John Kendle was a Mennoite whose ancesters were Mennonites for many years.

Elizabeth comes from a long line of Amish ancesters. Her Amish ancesters were some of the main Amish fmailies who came to the USA, from Swizerland, in the 1700s to live in PA colonizing the Norkill Amish settlement. This settlement made history due to the savage indian attack apon one of the peaceful Amish families. There was a lot of unrest and misstrust going on for the indians because of the way they had been lied to, used and stolen from. Sadly those indians took their frustration out on the peaceful Amish who had nothing to do with stealing their land.

Below info from historical records online, copied and pasted:

"Elizabeth TROYER b: 22 JAN 1815 OH d. 11 Feb 1915 Holmes Co, OH m. John Kendall b. abt 1805 Somerset Co, PA d. 25 Nov 1888 Holmes Co, OH m. 5 Sep 1833 Holmes Co, OH. ......Their children below......

Children: A. Joseph C. Kendle b. abt 1834 Holmes Co, OH d. 1934 m. Lovinia Shoup b. abt 1840 OH

d. abt 1940 m. abt 1860 Holmes Co, OH. 1880 Paint, Holmes, OH.

B. Jacob Kendle b. Sep 1836 Holmes Co, OH d. 27 Feb 1891 Holmes Co, OH m. Barbara Ann Isley b. 1834 OH m. abt. 1860 Holmes Co, OH. 1880 Walnut Creek, Holmes OH.

C. John J Kendle b. 17 Jul 1838 Walnut Creek, Holmes, OH d. 23 Jan 1880 Winesburg, Holmes, OH m. Elizabeth Gotshall b. abt 1838 OH d. abt 1939 m. abt 1859 Holmes Co, OH. Jul 1860 Walnut Creek, Holmes, OH. D. Sarah Kendle b. 24 May 1840 Holmes Co, OH. Never married



Added by: BJ BOBBI JO



Added by: ThumbGenie




Cemetery Photo Added by: Robin Farley Dixson



Photos may be scaled. Click on image for full size.

You have not been forgotten. From your great great grandaughter :) BJ BOBBI JO Added: Jul. 1, 2012



E. Maria "Mary" Kendle b. 10 Mar 1842 Holmes Co, OH d. 21 Jul 1925 m. Isaac Yutzy b. 15 Mar 1846 Holmes Co, OH d. 21 Nov 1915 Mortimer, Hancock, OH from chronic intestional nephritis m. 9 Feb 1869 Winesburg, Holmes, OH. 1880 Paint, Holmes, OH, 1910 Brown, Paulding, OH,

F. Elizabeth Kendle b. Jun 1844 Holmes Co, OH d. 1926 m. Henry Nelch ý(Nelsh)ý b. Oct 1846 GER m. 1871 OH. 1880 Paint, Holmes, OH, 1900 Rush, Champaign, OH, 1910 Zane, Logan, OH. They had five children. G. Barbara Kendle b. 21 JAN 1845 Holmes Co, OH d. 22 FEB 1925 Fresno Co, CA at home m. Charles A. Feikert ý(Feigert)ý b. 1842 OH m. 06 MAR 1865 Holmes Co, OH & div bef. 1874. Barbara Kendall remarried Christopher LOLMAUGH b: 23 OCT 1823 Lorraine, FRA d. 1 MAY 1900 GREEN, MARSHALL, IN m. 18 JUN 1874 ARGOS, Marshall, IN. 1880 Green, Marshall, IN, 1910, 1920 Fresno, Fresno, CA. Charles Feikert remarried Caroline Suntheimer Luke b. 1843 OH. 1880 Paint, Holmes, OH. Caroline was previously married to Mr. Luke & had two children.

H. Nancy Anna Kendle b. 20 Nov 1846 Holmes Co, OH d. 9 Apr 1936 Marion, Marion, OH from diabetes myelitis m. Frederick Isch b. 1843 OH d. bef. 1936.

I. Isaiah Kendall b. 16 Sep 1850 Holmes Co, OH d. 24 Feb 1907 Holmes Co, OH m. Mary Rowe b. Dec 1857 OH m. 1872 OH. 1880, 1900 Paint, Holmes, OH. They had four children.

\*\*\*\*\*\*\*\*J. CATHARINE KENDLE b. 10 Sep 1851 Holmes Co, OH d. 19 Nov 1922 German, Clark, OH from cancer of the liver m. WILLIAM

HART b. 12 Sep 1850 MO d. 20 Jul 1922 German, Clark, OH from cerebral hemorrhage & apoplexy m. 1874 OH. 1880 Paint, Holmes, OH, 1900 Salem, Champaign, OH, 1910 Jackson, Champaign, OH. They had seven children.

K. Josiah "Jesaiah" Kendle b. 1853 Holmes Co, OH m. Mary b. 1857 OH. L. Andrew Kendle b. 1856 Holmes Co, OH d. bef. 1870 Holmes Co, OH."

-----by Catharine Kendle's 2x great grandaughter BJ Rucker :)

### Family links: Spouse:

William F Hart (1850 - 1922)

### Children:

Charles F Hart (1878 - 1951)\* Ella Rose Hart Stayrook (1879 - 1948)\* Bertha Della Hart Brennan (1891 - 1916)\*

\*Calculated relationship

Burial: Oak Dale Cemetery Urbana

Leave flowers and a note

4/16/14, 12:48 PM Page 2 of 3



Maintained by: BJ BOBBI JO Originally Created by: Candy Record added: Sep 21, 2008 Find A Grave Memorial# 29961105

### Vital Records Found For Catherine Hart in Ohio



22 Death Certificates found for Catherine Hart



127 Birth Certificates found for Catherine Hart



found for Catherine Hart

39 Marriage Certificates found for Catherine Hart

190 Vital Records for Catherine Hart

Sponsored by Archives

Privacy Statement and Terms of Service

Marriage

0 ==

- Palie Lugichigh is Ming Bus piece to Midl ing line Gaberran Dan 25 Mars' 1835 History Singint A illfarmet. Moroia Liforbal ill Sphorme Ence & Gailie inforter fundsi if Gaberra Dan 21 Hill 1858 und ift Ofafletiban Dan Cyfan Nofandar 1855 Mulpus fosse finnensing Binen ift Cyntown Since 4 Odolobox ini ift Cynfloribau Dorne & 6 Callosbali f Curles Mobile, Laugenbyth was Boin Maria Laivia Glegugenbyhlund Achter othe gethe 1873 Muir Unigenbill for 1 fis Ano farmontal Min 1 Jonali Bid Dan 28 Desectai 1889 Been Felthe sta 1873 Mrs Mollie Barnes Oet 30# 1931 ( is se i af i de crette 1 Christean Luginbhill Gaboran in Jast Man 45.28 Christian Luginbul died may 28, 1910.

Kronn: Jexas Teb 10,1895 To my dear much and and miss and mr. Lugnubihl Grown your Land Nekhne Jacob. C. Hoffmm. Probably vintig sera from Ohio · Peter Enginhulis vistai One married à Maffinan